

LOCATION OF WAITING RESTRICTION SIGNS

March 2010

| Street Name | Page Number |
|-----------------|--------------|
| Abbots Close | 137 |
| Abingdon Drive | 155 |
| Addiscombe Road | 50 |
| Airfield Road | 83,96,98,111 |
| Airfield Way | 96,111 |
| Amble side | 40 |
| Anchor Close | 103 |
| Argyle Road | 86,88 |
| Arthur Lane | 51 |
| Arthur Road | 51 |
| Arundel Way | 139 |
| Asquith Close | 61 |
| Avenue Road | 31,48 |
| Avon Buildings | 53 |

104

78

32

53

53

53

27,30

30,31

51 94

34

34

113

58 124

55

81

144

82,100

100,116

101,102,105,113,123,124

99,101

101

101

31

69

91

80,101 27

141,142,153

44,51,53

137,138

104,105,117,119

15,27,29,31,32,42

Avon Run Close Avon Run Road

Avon View Road

Bargates Co-op Access Bargates Service Road

Bailey Drive

Barrack Road

Beacon Drive

Beaconsfield Road

Beaulieu Avenue

Beaulieu Road

Bingham Road

Brabazon Drive

Braemar Drive

Bridge Street

Bronte Avenue Bub Lane

Buccaneers Close

Buce Hayes Close

Bure Haven Drive

Bure Homage Gardens

Brook Way

Bure Close

Bure Lane

Bure Road Burley Road

Burnett Avenue Burnett Road

Burnham Road

Burton Road

Bosley Close Bosley Way

Belvedere Road

Bargates

2

| Street Name | Page Number |
|-------------------------|---------------------------------|
| The Buttery | 60,68 |
| Oceally Assessed | 100.405 |
| Castle Avenue | 132,135 |
| Cameron Road | 60,68 |
| Campbell Road | 77,78 |
| Capesthorne | 105 |
| Castle Street | 45,59 |
| Caxton Close | 110 |
| Chapel Gate | 3,5 |
| Chapel Lane | 5 |
| Chestnut Way | 78 |
| Chewton Common Road | 141,144,153 |
| Chichester Way | 92,102 |
| Christchurch Bypass | 53,64,65,67,68,89,90,91,106,107 |
| Church Lane | 45 |
| Church Street | 45 |
| Clarendon Road | 50 |
| Coastguard Way | 88 |
| Copse Way | 132 |
| Court Close | 81 |
| Cricket Close | 87 |
| Croft Road | 91 |
| Cross Way | 36 |
| | |
| Dairy Close | 68 |
| De Havilland Way | 87,99,100 |
| Denham Avenue | 141 |
| Dennistoun Avenue | 96 |
| Devon Road | 27 |
| Disraeli Road | 61 |
| Dorset Road | 91,106 |
| Douglas Avenue | 43 |
| Dragoon Way | 31 |
| Draper Road | 93,94 |
| Ducking Stool Lane | 44 |
| Dunlin Close | 104 |
| | |
| Earlsdon Way | 131 |
| East Cliff Way | 116,124 |
| Edward Road | 91,107 |
| Elizabeth Avenue | 31 |
| Elm Avenue | 36 |
| Elphinstone Road | 144 |
| Elmwood Way | 138,146 |
| Essex Avenue | 38 |
| | |
| Everest Road | 90 |
| | 24.42 |
| Fairway Drive | 24,43 |
| Falcon Drive Service Rd | 102 |

| Street Name | Page Number |
|--------------------|-------------------------|
| Fairfield | 52,53 |
| Fairmile Road | 34,35,36,37,48,49,50 |
| Falcon Drive | 103,104 |
| Farm Lane | 103 |
| Fitzmaurice Road | 27,29 |
| Forest Rise | 127 |
| Forest Way | 127 |
| Fountain Way | 44 |
| Freshwater Road | 116,118 |
| Friars Road | 101,104 |
| Fulmar Road | 103 |
| | |
| Gardner Road | 27 |
| Gleadowe Avenue | 23,42 |
| Glengarry Way | 116 |
| Glenville Road | 150,152 |
| Gordon Road | 142,143 |
| Grange Road | 109,112 |
| Greenways | 133,141 |
| Greywell | 13 |
| The Grove | 26,34,36,37 |
| Groveley Road | 81 |
| Grove Road West | 29 |
| | |
| Harbour Crescent | 86 |
| Haslemere Avenue | 133 |
| Heather Close | 150,152 |
| Highcliffe Road | 109,112,123 |
| High Street | 44,45 |
| Highview Close | 40 |
| Hillside Drive | 40,41 |
| Hinton Wood Avenue | 131,132,134,137,139,140 |
| Hoburne Lane | 109 |
| Holme Road | 144 |
| Hurn Court Lane | 12 |
| Hurn Road | 33,41 |
| Hunt Road | 90,91,92 |
| Hynesbury Road | 116,124 |
| Island View Avenue | 101,104 |
| | |
| Jumpers Avenue | 26 |
| Jumpers Road | 29 |
| Kings Avenue | 23,42 |
| Langley Road | 139 |
| Latch Farm Avenue | 48 |
| The Lawns | 145 |

Christchurch – Street Index for Sign Maps

JF/MP/CBC (Con Parking) Order 2010

| Street Name | Page Number |
|---------------------------------------|-----------------------------|
| Ledbury Road | 87,88 |
| Lights Close | 52 |
| Livingstone Road | 60,68 |
| Lodge Road | 26 |
| Lymington Road | 123,125,135,137,143,144,145 |
| Lyndhurst Road | 106,107,115,120,126,127,128 |
| | |
| Magdalen Lane | 42 |
| Maple Close | 137 |
| Marlow Drive | 40 |
| Marlpit Drive | 151 |
| Marmion Green | 95 |
| Martins Hill Lane | 72,73,74 |
| Manor Road | 51 |
| Matchams Lane Service Road | 13 |
| The Meadway | 127 |
| Medina Way | 116 |
| The Meridians | 25 |
| Merlin Way | 102 |
| Merritown Lane | 9 |
| Mill Lane | 144,145, 155 |
| Mill Road | 49 |
| Millhams Street | 44,45 |
| Millhams Street North | 44 |
| Moffat Road | 68 |
| Monkswell Green | 60 |
| Moorcroft Avenue | 70,71 |
| Montagu Road | 145,148 |
| Mudeford | 88,103,105 |
| Mudeford Green Close | 88 |
| Mudeford Lane | 84,87,103 |
| Mude Gardens | 103 |
| | |
| Nea Road | 132 |
| Newcroft Gardens | 50 |
| Newlands Road | 95 |
| Normandy Drive | 68 |
| | |
| Oak Avenue | 14,26 ,36 |
| Oakleigh Way | 137 |
| Orchard Close | 42 |
| Orchid Way | 67 |
| · · · · · · · · · · · · · · · · · · · | |
| Park Close | 77 |
| Parkside | 130 |
| Parley Lane | 2,8,9,10,11 |
| Pauntley Road | 82,87 |
| Pennant Road | 95 |
| Peregrine Road | 99,102 |
| | |

?

| Street Name | Page Number |
|------------------------|-------------------|
| Pine Crescent | 132,135 |
| Pinewood Close | 150 |
| Pittmore Road | 70 |
| Poplar Close | 144,145 |
| Portfield Close | 50 |
| Portfield Road | 31,50 |
| Princess Avenue | 45,47 |
| Priors Close | 124 |
| Purewell | 58,60 |
| Purewell Close | 81 |
| Purewell Cross Road | 68 |
| | |
| Quay Road | 45,47,62 |
| Queens Avenue | 47 |
| Queens Road | 81,82 |
| | |
| Ranelagh Road | 137 |
| Raven Way | 102 |
| Redan Close | 137 |
| Regency Crescent | 28 |
| Regent Way | 45 |
| Reid Street | 49,50 |
| Ringwood Road | 149,150,151,154 |
| Riverlea Road | 43 |
| River Way | 14,16,17,18,19,21 |
| Robins Way | 105 |
| Rothesay Drive | 135,136,137 |
| Rotterdam Drive | 68 |
| Royal Close | 48 |
| The Runway | 112,113 |
| Russell Drive | 82 |
| | |
| Sainsburys Access Road | 106 |
| Salisbury Road | 71,75,76,77,79,80 |
| Sandown Road | 81 |
| Sandy Lane | 33 |
| St. Catherines Way | 21 |
| St Catherines Parade | 38 |
| St. Margarets Avenue | 43,45,47 |
| Saufland Drive | 121 |
| Saufland Place | 121 |
| Saxonford Road | 116,124 |
| Scotts Hill Lane | 68 |
| Seafield Road | 116,124 |
| Seaton Road | 145,146 |
| Seaway Avenue | 116,123,124 |
| Sheldrake Road | 104 |
| Silver Street | 45 |
| Silver Way | 132,135 |
| Cirver way | 102,100 |

| Street Name | Page Number |
|------------------------|----------------------------|
| Smugglers Lane North | 121,130 |
| Smugglers Lane South | 121,132 |
| Somerford Road | 81,94,95,96,107,110 |
| Somerford Service Road | 94,95,96,107,110 |
| Somerford Way | 94 |
| Somerset Road | 27 |
| Sopers Lane | 43,44,45,46 |
| Southcliffe Road | 102,116 |
| South View Road | 43 |
| Stanley Road | 143,144 |
| Stanpit | 81,82,85 |
| Station Road | 51 |
| Stony Lane | 54,56,57,58,63,67,69,70,72 |
| Stony Lane South | 58,60 |
| Stour Road | 25,42,43,46,51 |
| Stourbank Road | 42,43 |
| Stourvale Avenue | 14,26 |
| Stour Way | 17 |
| Stroud Park Avenue | 94 |
| Stuart Road | 143,145 |
| Suffolk Avenue | 38 |
| | |
| Twynham Avenue | 42,51 |
| Tresillian Way | 151 |
| Upper Gordon Road | 154 |
| Valiant Way | 113 |
| Vecta Close | 116 |
| Victoria Road | 85 |
| Viking Way | 103 |
| | |
| Warren Avenue | 88 |
| Waterford Gardens | 146 |
| Waterford Place | 146,148 |
| Waterford Road | 145,148 |
| Watermill Road | 48 |
| Wharncliffe Gardens | 146 |
| Wharncliffe Road | 137,146,147,148 |
| Walkford Road | 150,152,154,156 |
| Whitehall | 45,47 |
| Wickfield Avenue | 45 |
| Wickfield Close | 45 |
| Wick Lane | 45,47 |
| Willow Drive | 46 |
| Willow Way | 46 |
| Wilverley Road | 107,109,110,111 |
| Woodfield Gardens | 129 |
| Woodhayes Avenue | 139 |
| Woodland Way | 122,125,132 |

Christchurch – Street Index for Sign Maps

JF/MP/CBC (Con Parking) Order 2010

| Street Name | Page Number |
|----------------|-------------|
| Woodstock Road | 71 |
| Wortley Road | 143,145,146 |
| Wren Close | 104 |

Borough of Christchurch – Street Index for Sign Maps

JF/MP/CBC (Con Parking) Order 2010

Page iii

ACTIVE DATE OF EACH SIGNS SHEET and REVISION NUMBER

| Area Code | 0 | 1 | 2 | 3 | 4 | 5 | 6 | Page No. |
|------------------------|----------|----------|----------|----------|----------|--|---|----------|
| SZ0997NEN SZ0997NES | 01.03.03 | | | | | | | 2 |
| | 01.03.03 | | | | | | | 3 |
| SZ0997SEN | 01.03.03 | | | | | | | 4 |
| SZ1097NWN | 01.03.03 | | | | | | | 5 |
| SZ1097NWS | 01.03.03 | | | | | | | 6 |
| SZ1097NES | 01.03.03 | 01 00 10 | | | | | | 7 |
| SZ1097SWN | 01.03.03 | 01.03.10 | | | | | | 8 |
| SZ1097SEN | 01.03.03 | | | | | | | 9 |
| SZ1197SWN | 01.03.03 | 01.00.10 | | | | | | 10 |
| SZ1197SEN | 01.03.03 | 01.03.10 | | | | | | 11 |
| SZ1197SES | 01.03.03 | 01.03.10 | | | | | | 12 |
| SZ1297SES | 01.06.07 | 01.07.08 | | | | | | 13 |
| SZ1393NEN | 01.03.03 | | | | | | | 14 |
| SZ1393NES | 01.03.03 | | | | | | | 15 |
| SZ1394NEN | 01.03.03 | 01.03.10 | | | | | | 16 |
| SZ1394NES | 01.03.03 | 01.03.10 | | | | | | 17 |
| SZ1394SEN | 01.03.03 | 01.03.10 | | | | | | 18 |
| SZ1394SES | 01.03.03 | 01.03.10 | | | | | | 19 |
| SZ1395NEN | 01.03.03 | | | | | | | 20 |
| SZ1395SES | 01.03.03 | 01.03.10 | | | | | | 21 |
| SZ1396SWS | 01.03.03 | | | | | | | 22 |
| SZ1492NEN | 01.03.03 | | | | | | | 23 |
| SZ1492NES | 01.03.03 | | | | | | | 24 |
| SZ1492SEN | 01.03.03 | 01.06.07 | | | | | | 25 |
| SZ1493NWN | 01.03.03 | 01.04.09 | 01.03.10 | | | | | 26 |
| SZ1493NWS | 01.03.03 | 01.03.04 | 01.04.05 | 01.07.06 | 01.07.08 | 01.03.10 | | 27 |
| SZ1493NEN | 01.03.03 | 01.04.05 | 01.03.10 | | | i i | | 28 |
| SZ1493NES | 01.03.03 | | | | | | | 29 |
| SZ1493SWN | 01.03.03 | 01.07.06 | | | | | | 30 |
| SZ1493SEN | 01.03.03 | 01.07.08 | 01.03.10 | | 1 | | | 31 |
| SZ1493SES | 01.03.03 | | | | | | | 32 |
| SZ1494NWN | 01.03.03 | 01.03.10 | | | | | | 33 |
| SZ1494NWS | 01.03.03 | 01.06.07 | | | | | | 34 |
| SZ1494NES | 01.03.10 | | | | | | | 35 |
| SZ1494SWN | 01.03.03 | 01.06.07 | 01.03.10 | | | | | 36 |
| SZ1494SWS | 01.03.03 | | | | | | | 37 |
| SZ1494SEN | 01.03.03 | 01.03.10 | | | | | | 38 |
| SZ1494SES | 01.03.03 | 01.03.10 | | | | | | 39 |
| SZ1495SWN | 01.03.03 | | | | | | | 40 |
| SZ1495SWS | 01.03.03 | 01.03.10 | | | | | | 41 |
| SZ1592NWN | 01.03.03 | 01.07.08 | 01.03.10 | | | | | 42 |
| SZ1592NWS | 01.03.03 | 01.04.05 | 01.07.06 | 01.03.10 | | | | 43 |
| SZ1592NEN | 01.03.03 | 01.03.04 | 01.07.06 | 01.06.07 | 01.03.10 | | | 44 |
| SZ1592NES | 01.03.03 | 01.03.04 | 01.04.05 | 01.07.06 | 01.06.07 | 01.03.10 | | 45 |
| SZ1592NE0 | 01.03.03 | 01.00.04 | 01.04.00 | 01.07.00 | 01.00.07 | 01.00.10 | | 46 |
| SZ1592SEN | 01.03.03 | 01.07.06 | | | | | | 40 |
| SZ15920EN | 01.03.03 | 01.07.06 | | | | | | 48 |
| SZ1593NWN | 01.03.03 | 01.04.05 | 01 02 10 | | | | | 48 |
| SZ1593NWS SZ1593SWN | 01.03.03 | 01.04.05 | 01.03.10 | | | | | 50 |
| | | | | 01 02 10 | | | | |
| SZ1593SWS | 01.03.03 | 01.06.07 | 01.07.08 | 01.03.10 | | | | 51 |
| SZ1593SEN | 01.03.03 | 01.04.05 | 04 07 00 | 01.00.10 | | | | 52 |
| SZ1593SES | 01.03.03 | 01.04.05 | 01.07.06 | 01.03.10 | | | | 53 |
| SZ1594NEN | 01.03.10 | 01.00.10 | | | | | | 54 |
| SZ1594SWS | 01.03.03 | 01.03.10 | | | | | | 55 |
| SZ1595SEN | 01.03.03 | 01.03.10 | | | | <u> </u> | | 56 |
| SZ1595SES | 01.03.10 | 01.00.07 | 01.00.10 | | | | | 57 |
| SZ1692NWN | 01.03.03 | 01.06.07 | 01.03.10 | | | | | 58 |
| SZ1692NWS | 01.03.03 | 01.01.07 | 01.07.00 | 01.00.10 | | | | 59 |
| SZ1692NEN | 01.03.03 | 01.04.05 | 01.07.06 | 01.03.10 | | | | 60 |
| SZ1692NES | 01.03.03 | | | | | | | 61 |
| SZ1692SWN | 01.03.03 | 01.00.10 | | | | | | 62 |
| SZ1693NWS | 01.03.03 | 01.03.10 | | | | ļ | | 63 |
| SZ1693NES | 01.03.03 | 01.07.00 | | | | | | 64 |
| SZ1693SWN | 01.03.03 | 01.07.06 | 01.07.00 | 01.00.10 | | | | 65 |
| SZ1693SWS | 01.03.03 | 01.03.04 | 01.07.06 | 01.03.10 | | ļ | | 66 |
| SZ1693SEN | 01.03.03 | 04 07 55 | 0/ 07 | 0100.15 | | ļ | | 67 |
| SZ1693SES | 01.03.03 | 01.07.06 | 01.07.08 | 01.03.10 | | ļ ļ | | 68 |
| SZ1694NWN | 01.03.03 | | | | | | | 69 |
| SZ1694NWS | 01.03.10 | | | | | | | 70 |
| SZ1694NEN | 01.03.03 | 01.07.06 | 01.03.10 | | | | | 71 |
| SZ1694SWN | 01.03.03 | | | | | | | 72 |
| SZ1694SWS | 01.03.03 | | | | | | | 73 |
| SZ1694SEN | 01.03.03 | 01.03.10 | | | | | | 74 |
| SZ1695NWN | 01.03.03 | | | | | | | 75 |
| SZ1695NWS | 01.03.03 | 01.06.07 | | | | | | 76 |
| SZ1695SWN | 01.03.03 | 01.06.07 | 01.03.10 | | 1 | | | 77 |
| | 01.03.03 | 01.06.07 | | | İ | | | 78 |
| SZ1695SWS | 01.03.03 | | | | | | | |

?

| Area Code | 0 | 1 | 2 | 3 | 4 | 5 | 6 | Page No. |
|------------------------|----------|----------|----------|----------|----------|---|---|----------|
| SZ1696SWS | 01.03.03 | | | | | | | 80 |
| SZ1792NWN | 01.03.03 | 01.04.05 | 01.07.06 | 01.03.10 | | | | 81 |
| SZ1792NWS | 01.03.03 | 01.04.05 | 01.07.06 | 01.03.10 | | | | 82 |
| SZ1792NEN | 01.03.03 | 01.03.10 | | | | | | 83 |
| SZ1792NES | 01.03.03 | 01.07.06 | 01.03.10 | | | | | 84 |
| SZ1792SWN | 01.03.03 | 01.03.10 | 01.00.10 | | | | | 85 |
| SZ1792SWS | 01.03.03 | 01.04.05 | 01.03.10 | | | | | 86 |
| SZ1792SEN | 01.03.03 | 01.04.05 | 01.07.06 | 01.06.07 | | | | 87 |
| SZ1792SES | 01.03.03 | 01.04.05 | 01.07.06 | 01.03.10 | | | | 88 |
| SZ1793NWN | 01.03.03 | 01 00 07 | 01.00.10 | | | | | 89 |
| SZ1793NWS | 01.03.03 | 01.06.07 | 01.03.10 | 01 02 10 | | | | 90 |
| SZ1793NEN | 01.03.03 | 01.06.07 | | 01.03.10 | | | | 91 |
| SZ1793NES | 01.03.03 | 01.04.09 | 01.03.10 | | | | | - |
| SZ1793SWN | 01.06.06 | 01.07.00 | 01.00.07 | 01.07.00 | | | | 93 |
| SZ1793SWS | 01.03.03 | 01.07.06 | 01.06.07 | 01.07.08 | | | | - |
| SZ1793SEN SZ1793SES | 01.03.03 | 01.07.06 | 01.03.10 | | | | | 95 |
| | | | | | | | | 90 |
| SZ1891NWN SZ1892NWN | 01.03.03 | 01 02 10 | | | | | | 97 |
| | | 01.03.10 | | | | | | 98 |
| SZ1892NWS | 01.03.03 | 01.03.10 | | | | | | |
| SZ1892NEN | 01.03.03 | 01.03.10 | | | | | | 100 |
| SZ1892NES | 01.03.03 | 01.03.10 | 01.00.10 | | | | | 101 |
| SZ1892SWN | 01.03.03 | 01.04.05 | 01.03.10 | 01.00.10 | | | | 102 |
| SZ1892SWS | 01.03.03 | 01.04.05 | 01.07.06 | 01.03.10 | | | | 103 |
| SZ1892SEN | 01.03.03 | 01.04.05 | 01.07.08 | 01.03.10 | | | | 104 |
| SZ1892SES | 01.03.03 | 01.03.10 | | | | | | 105 |
| SZ1893NWN | 01.03.03 | 01.06.07 | 01.01.00 | 01.00.10 | | | | 106 |
| SZ1893NWS | 01.03.03 | 01.06.07 | 01.04.09 | 01.03.10 | | | | 107 |
| SZ1893NEN | 01.03.03 | 01.00.10 | | | | | | 108 |
| SZ1893NES | 01.03.03 | 01.03.10 | 01.07.00 | | | | | 109 |
| SZ1893SWN | 01.03.03 | 01.04.05 | 01.07.06 | | | | | 110 |
| SZ1893SWS | 01.03.03 | | | | | | | 111 |
| SZ1893SEN | 01.03.03 | | | | | | | 112 |
| SZ1893SES | 01.03.03 | 01.04.05 | 01.07.08 | 01.03.10 | | | | 113 |
| SZ1894SEN | 01.03.03 | | | | | | | 114 |
| SZ1894SES | 01.03.03 | | | | | | | 115 |
| SZ1992NWN | 01.03.03 | 01.03.10 | | | | | | 116 |
| SZ1992NWS | 01.03.03 | 01.04.05 | | | | | | 117 |
| SZ1992NEN | 01.03.03 | | | | | | | 118 |
| SZ1992SWN | 01.03.03 | | | | | | | 119 |
| SZ1993NWS | 01.03.03 | | | | | | | 120 |
| SZ1993NEN | 01.03.03 | 01.04.09 | 01.03.10 | | | | | 121 |
| SZ1993NES | 01.03.03 | | | | | | | 122 |
| SZ1993SWN | 01.03.03 | | | | | | | 123 |
| SZ1993SWS | 01.03.03 | | | | | | | 124 |
| SZ1993SEN | 01.03.03 | | | | | | | 125 |
| SZ1994NWS | 01.03.03 | | | | | | | 126 |
| SZ1994NES | 01.03.03 | | | | | | | 127 |
| SZ1994SWN | 01.03.03 | | | | | | | 128 |
| SZ1994SEN | 01.03.03 | 01.03.10 | | | | | | 129 |
| SZ1994SES | 01.03.06 | 01.04.09 | 01.03.10 | | | | | 130 |
| SZ2093NWN | 01.03.03 | 01.03.10 | | | | | | 131 |
| SZ2093NWS | 01.03.03 | | | | | | | 132 |
| SZ2093NEN | 01.04.09 | | | | | | | 133 |
| SZ2093NES | 01.03.03 | | | | | | | 134 |
| SZ2093SWN | 01.03.03 | 01.06.07 | 01.03.10 | | | | | 135 |
| SZ2093SWS | 01.03.03 | | | | | | | 136 |
| SZ2093SEN | 01.03.03 | 01.03.10 | | | | | | 137 |
| SZ2093SES | 01.03.03 | | | | | | | 138 |
| SZ2094SWN | 01.03.03 | 01.03.10 | | | | | | 139 |
| SZ2094SWS | 01.03.03 | 01.03.10 | | | | | | 140 |
| SZ2094SES | 01.04.05 | 01.07.06 | 01.04.09 | | | | | 141 |
| SZ2193NWN | 01.03.03 | 01.03.04 | | | | | | 142 |
| SZ2193NWS | 01.03.03 | 01.03.04 | 01.07.08 | 01.04.09 | 01.03.10 | | | 143 |
| SZ2193NEN | 01.03.03 | 01.04.05 | 01.03.10 | | | | | 144 |
| SZ2193NES | 01.03.03 | 01.04.05 | 01.07.06 | 01.03.10 | | | | 145 |
| SZ2193SWN | 01.03.03 | | | | | | | 146 |
| SZ2193SWS | 01.03.03 | | | | | | | 147 |
| SZ2193SEN | 01.03.03 | 01.07.08 | 1 | | | | | 148 |
| SZ2194NWN | 01.03.03 | | 1 | | | | | 149 |
| SZ2194NWS | 01.03.03 | 01.07.06 | 01.06.07 | 1 | | | | 150 |
| SZ2194NES | 01.03.03 | 01.06.07 | 01.03.10 | | | | | 151 |
| SZ2194SWN | 01.03.03 | | | | | | | 152 |
| SZ2194SWS | 01.04.05 | 01.07.06 | 01.07.08 | 01.03.10 | | | | 152 |
| SZ2194SEN | 01.03.03 | 01.03.10 | 01.07.00 | 01.00.10 | | | | 154 |
| | 01.00.00 | | | - | | | | |
| SZ2293NWS | 01.06.06 | 01.07.08 | | | 1 | | | 155 |

THIS SIGN SHEET REVISION NUMBER 7 SHEET ACTIVE FROM 01.03.10 H:\LTS\CAD\Drawings\CadC\CONSOLIDATED_ORDER\2010\Index of Sheet Plan vs Revision & Page No (2010) (Signs).doc Page iv

| No w | aiting at any time | 111 | No loading | |
|--|---|--|--|--|
| No w | aiting | | Clearway | |
| · Waiti | ng limited | | Hackney carriage | |
| | ng limited with exemption for dent Permit Holders | | Entrance Clearwa | |
| $ \begin{array}{c ccccccccccccccccccccccccccccccccccc$ | ng limited to Buses only | | No Stopping on V | |
| | ng limited to bled badge holders only | BUS STOP | Bus Stop Clearwa | |
| Sheet Revision Number | THE BOROUGH OF CHRISTCHURCH (VARIOUS ROADS AND PARKING PLACES) | | Christchurch Borough Council, | |
| Sheet Active From Date 01.03.10 | (CONSOLIDATION OF ORDERS MADE FOR ON AND OFF-STREET PARKING PLACES) ORDER 2010 | | Civic Offices, Bridge Street, Christchurch, Dorset BH23 1AZ Head of Planning & Transportat | |
| scale n/a | KEY | | Wayne Barraball BA (Hons) M.R.T.P.I. | |
| Cad Ref H:\LTS\CAD\Drawings\CadC\CONSOLIDATED_ | Cad Ref H:\LTS\CAD\Drawings\CadC\CONSOLIDATED_ORDER\2010\Signs\Shadings-Print-20100401.dwg | | | |

ge stand - Clearway

ways -Include School Entrances

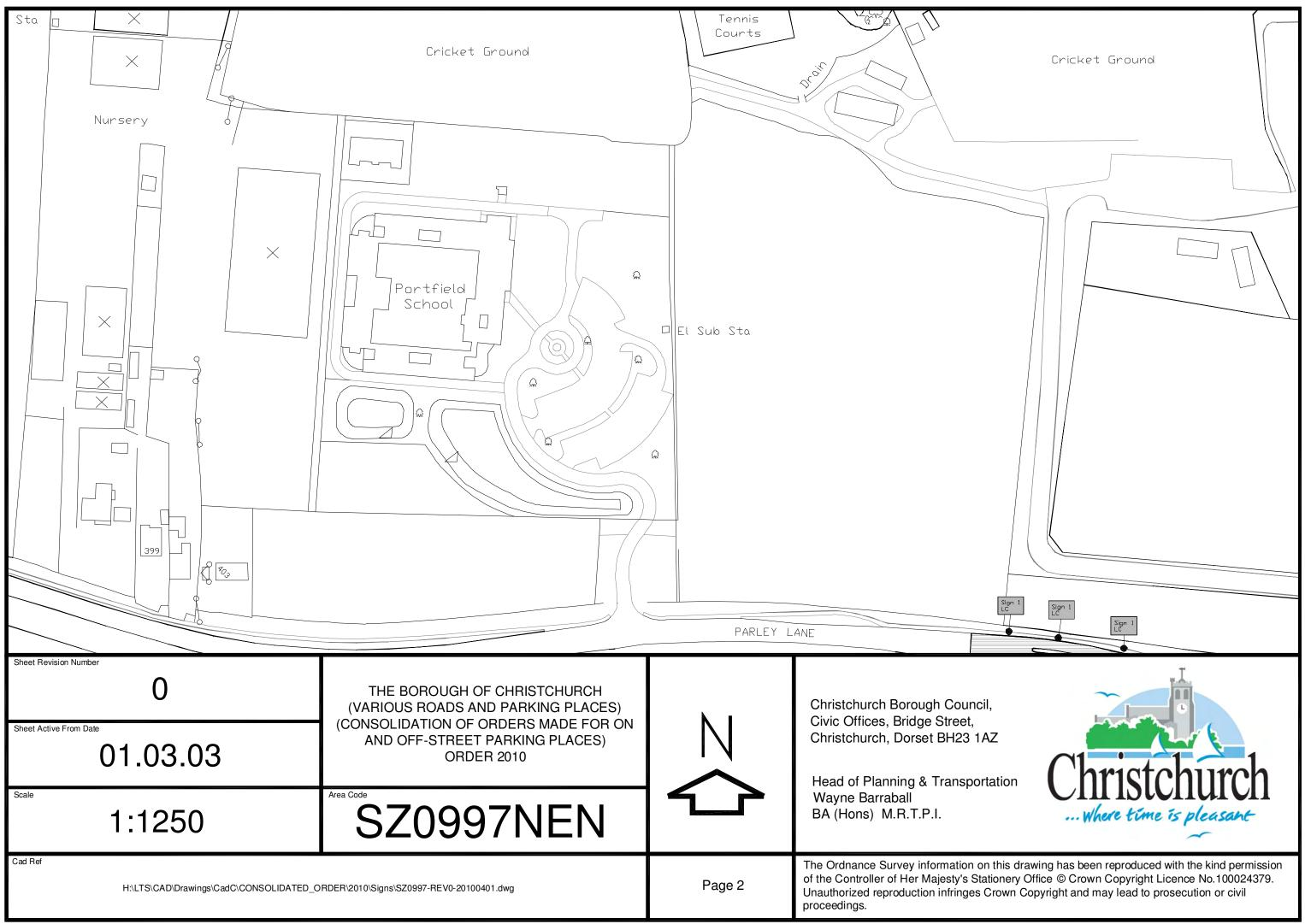
Verges - Clearway

way (In accordance with TSRGD Reg29)

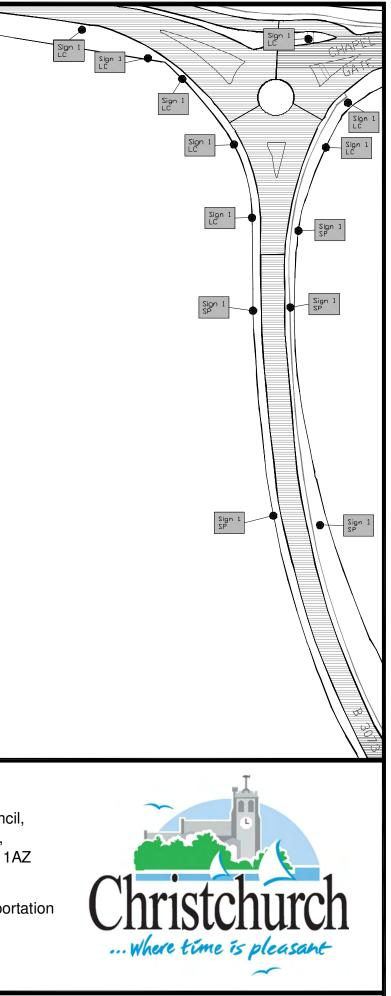
AZ

rtation

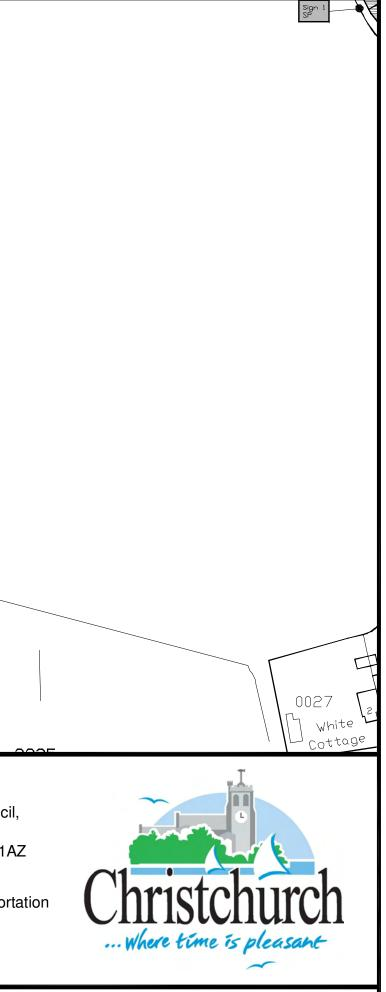


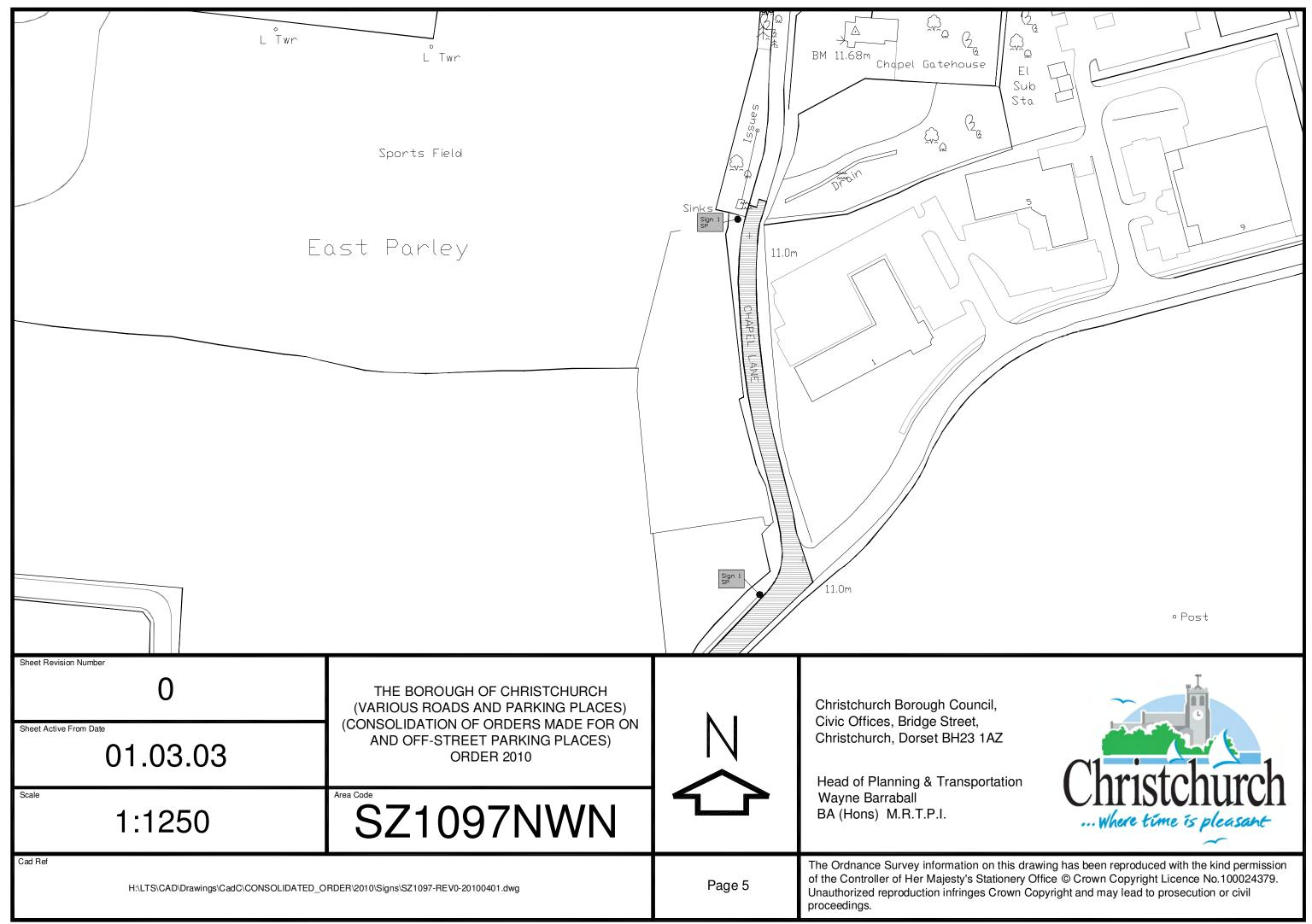


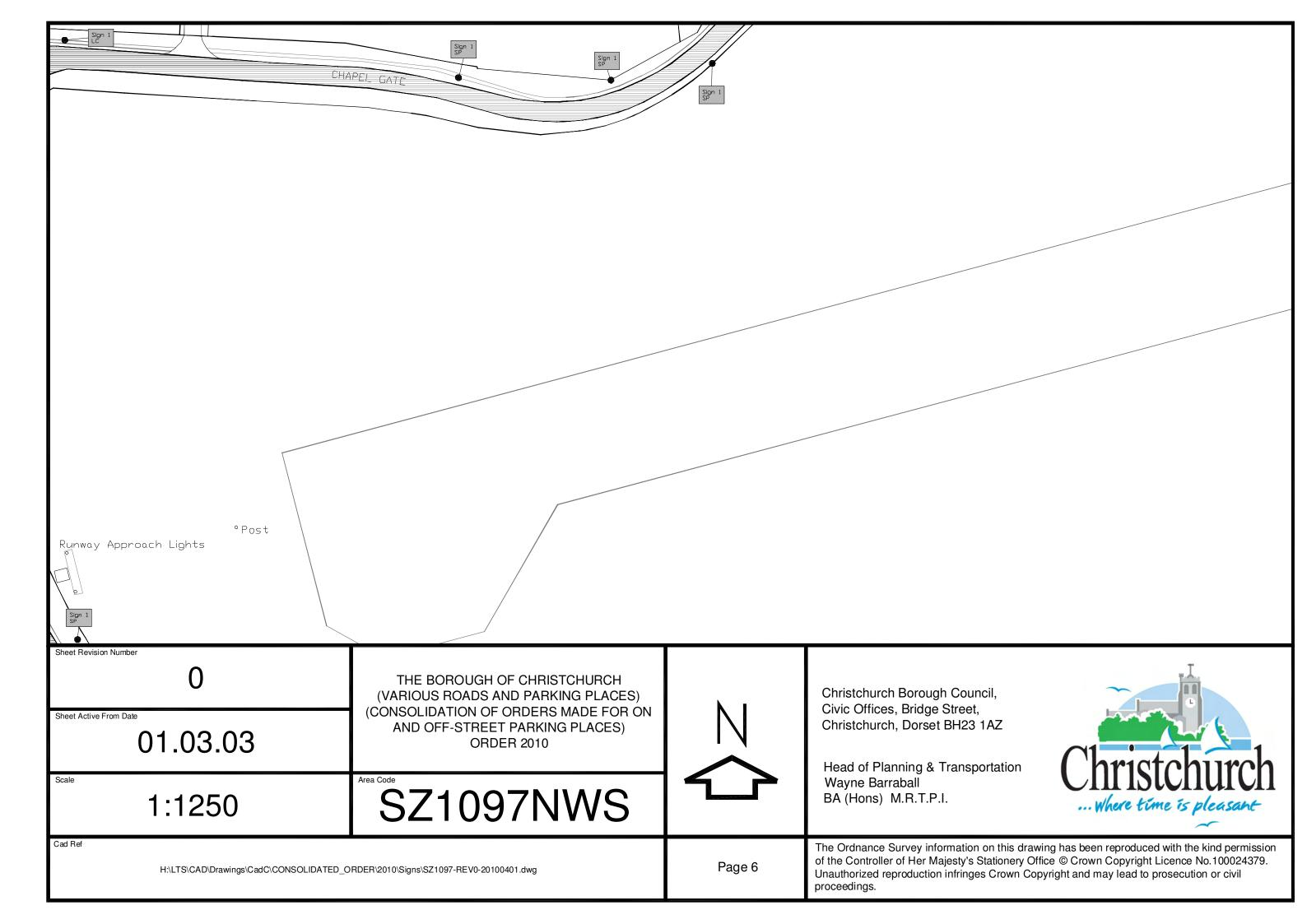
| Sheet Revision Number O Sheet Active From Date O 1 0 0 | THE BOROUGH OF CHRISTCHURCH (VARIOUS ROADS AND PARKING PLACES) (CONSOLIDATION OF ORDERS MADE FOR ON AND OFF-STREET PARKING PLACES) | N | Christchurch Borough Coun Civic Offices, Bridge Street, Christchurch, Dorset BH23 |
|--|---|--------|--|
| 01.03.03 Scale | | | Head of Planning & Transpo Wayne Barraball BA (Hons) M.R.T.P.I. |
| 1:1250 Cad Ref | SZ0997NES | | The Ordnance Survey information |
| H:\LTS\CAD\Drawings\CadC\CONSOLIDATED_C | 0RDER\2010\Signs\SZ0997-REV0-20100401.dwg | Page 3 | of the Controller of Her Majesty's S Unauthorized reproduction infringe proceedings. |

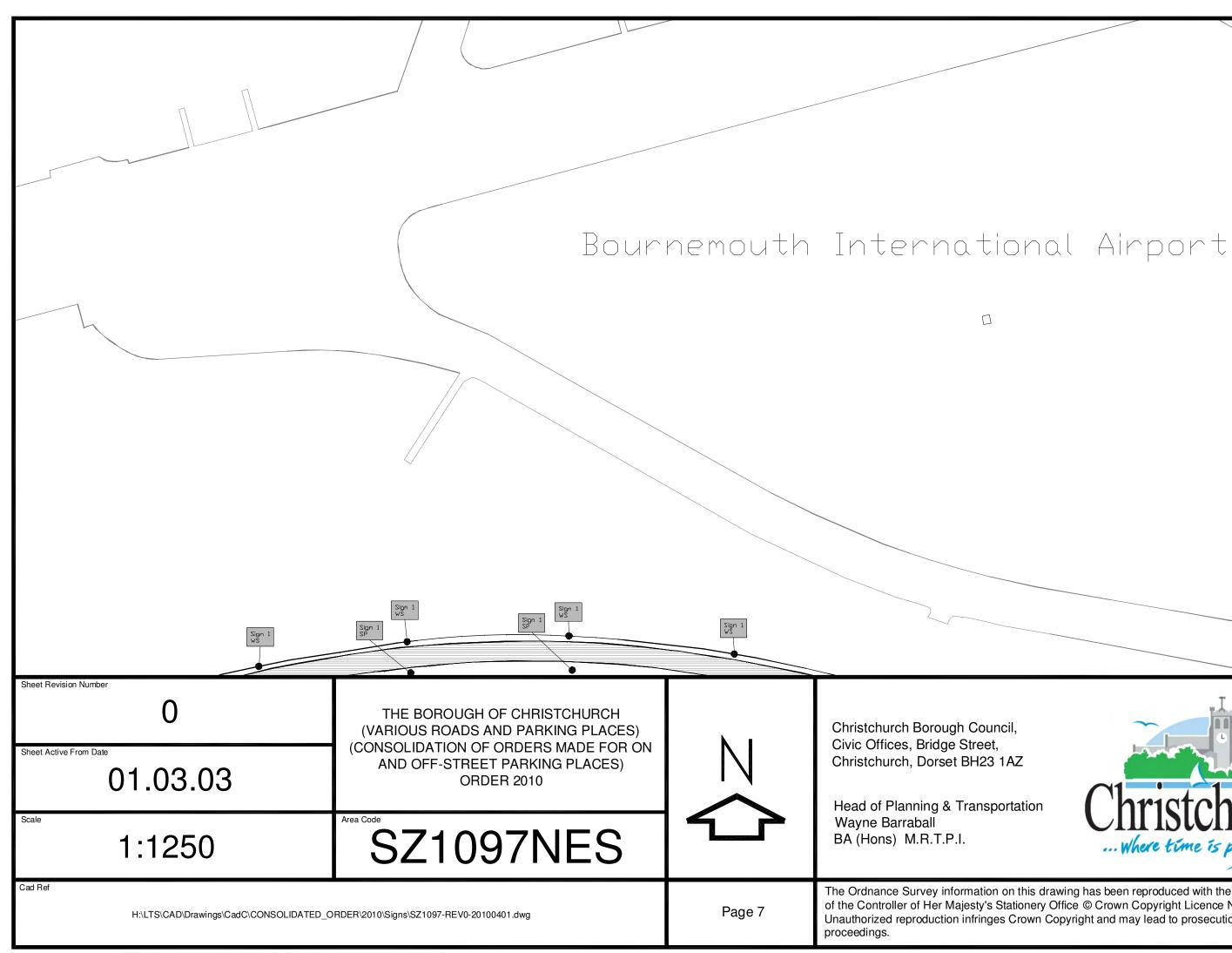


| 5546 | | | |
|---|---|--------|--|
| Sheet Revision Number O Sheet Active From Date 01.03.03 | THE BOROUGH OF CHRISTCHURCH (VARIOUS ROADS AND PARKING PLACES) (CONSOLIDATION OF ORDERS MADE FOR ON AND OFF-STREET PARKING PLACES) ORDER 2010 | N | Christchurch Borough Counc Civic Offices, Bridge Street, Christchurch, Dorset BH23 1 |
| scale 1:1250 | Area Code SZ0997SEN | | Head of Planning & Transpo Wayne Barraball BA (Hons) M.R.T.P.I. |
| Cad Ref H:\LTS\CAD\Drawings\CadC\CONSOLIDATED_ | DRDER\2010\Signs\SZ0997-REV0-20100401.dwg | Page 4 | The Ordnance Survey information of of the Controller of Her Majesty's St Unauthorized reproduction infringes proceedings. |



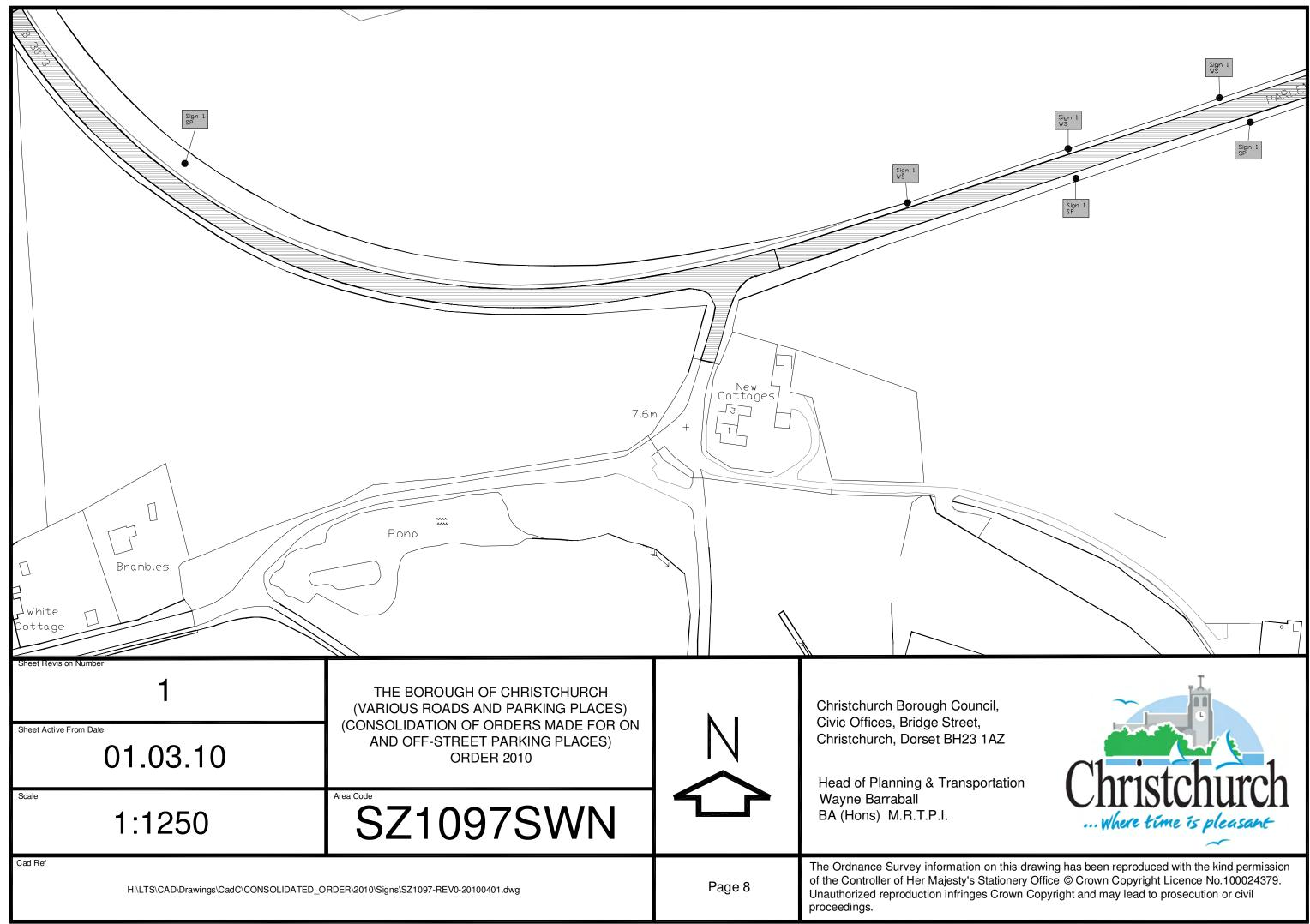




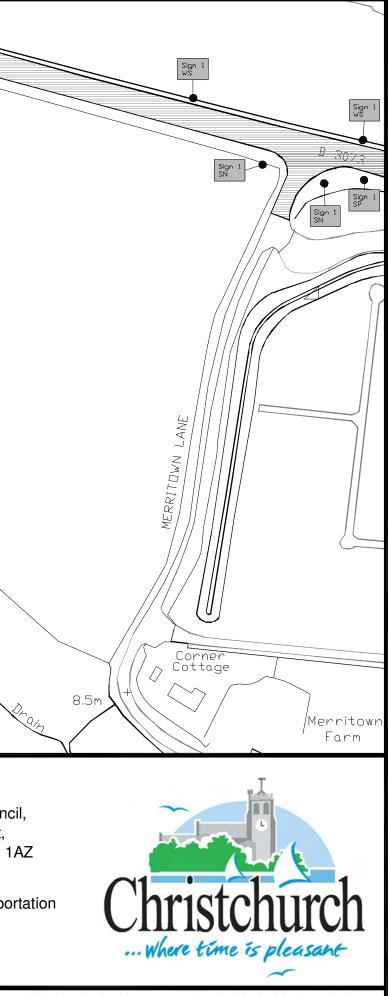


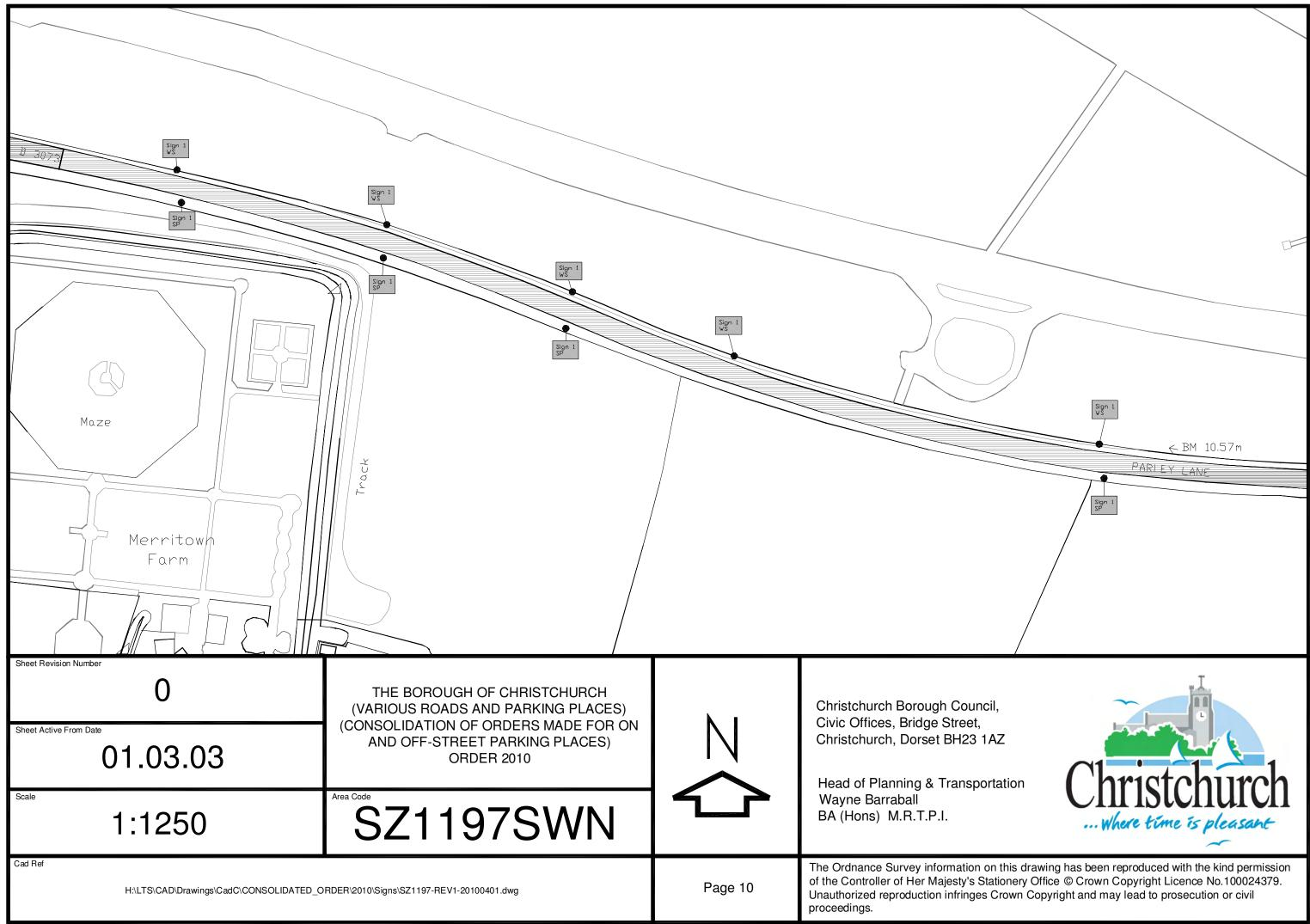


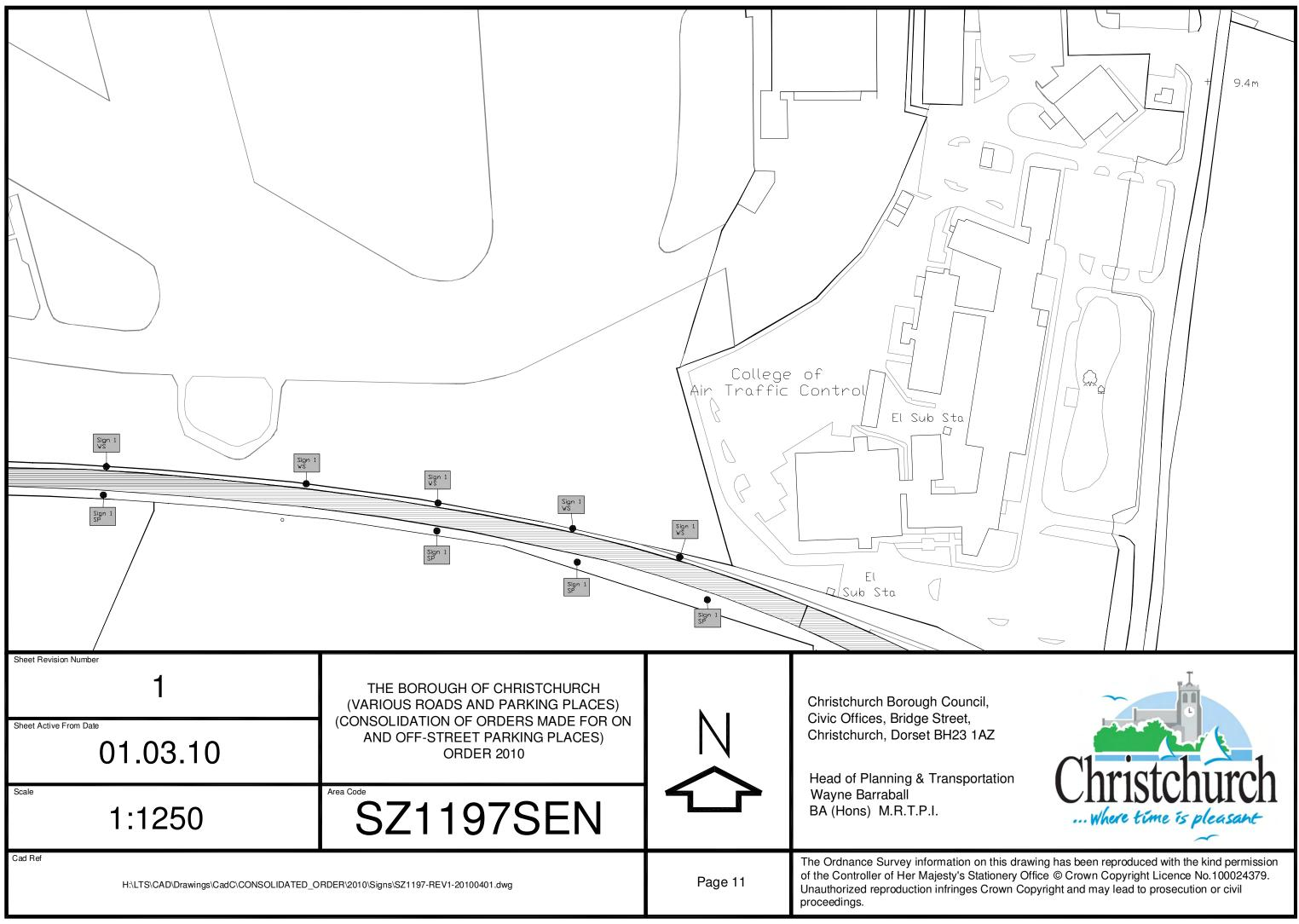
The Ordnance Survey information on this drawing has been reproduced with the kind permission of the Controller of Her Majesty's Stationery Office © Crown Copyright Licence No.100024379. Unauthorized reproduction infringes Crown Copyright and may lead to prosecution or civil

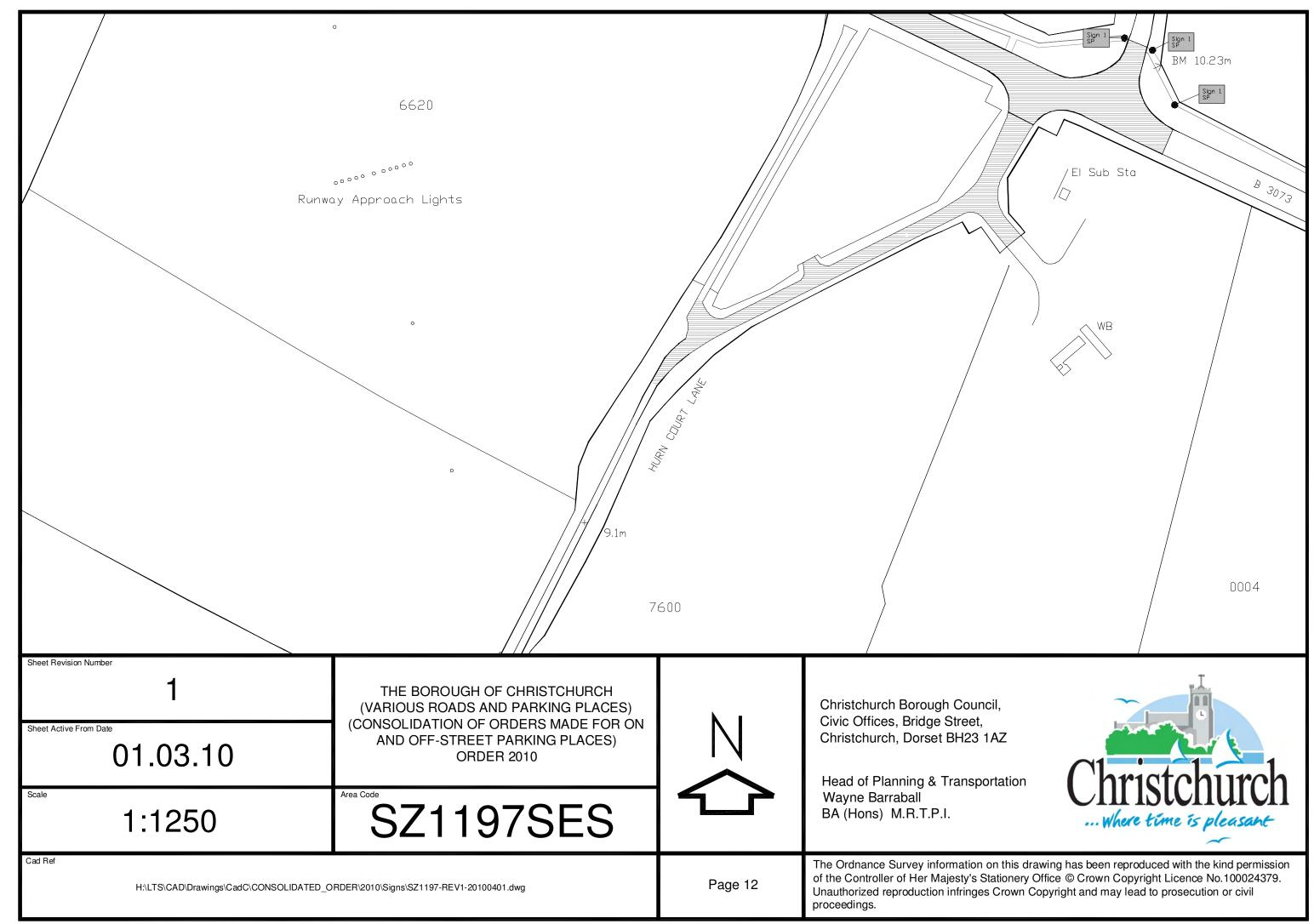


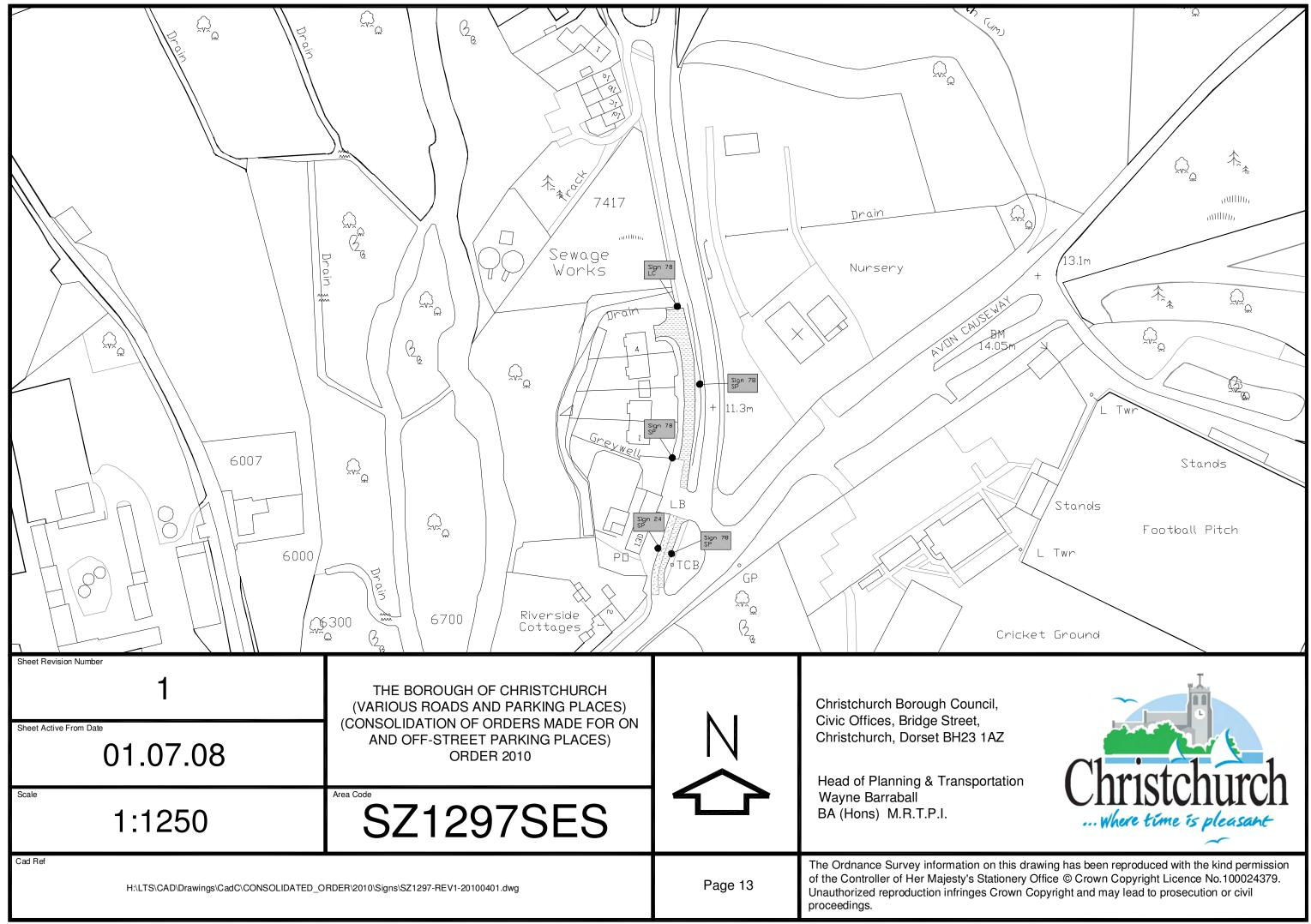
| Sign 1 Sign 1 Sign 1 Sign 2 | | Sign 1 SP | Sign 1 VS Sign 1 Sign 1 |
|---|--|--------------|---|
| Golf Course Twr | | | |
| Sheet Revision Number | THE BOROUGH OF CHRISTCHURCH (VARIOUS ROADS AND PARKING PLACES) | ι. | Christchurch Borough Coun |
| Sheet Active From Date 01.03.03 | (CONSOLIDATION OF ORDERS MADE FOR ON AND OFF-STREET PARKING PLACES) ORDER 2010 | | Civic Offices, Bridge Street, Christchurch, Dorset BH23 Head of Planning & Transpo |
| Scale 1:1250 | Area Code SZ1097SEN | | Wayne Barraball BA (Hons) M.R.T.P.I. |
| Cad Ref H:\LTS\CAD\Drawings\CadC\CONSOLIDATED_C | DRDER\2010\Signs\SZ1097-REV0-20100401.dwg | Page 9 | The Ordnance Survey information of the Controller of Her Majesty's S Unauthorized reproduction infringe proceedings. |

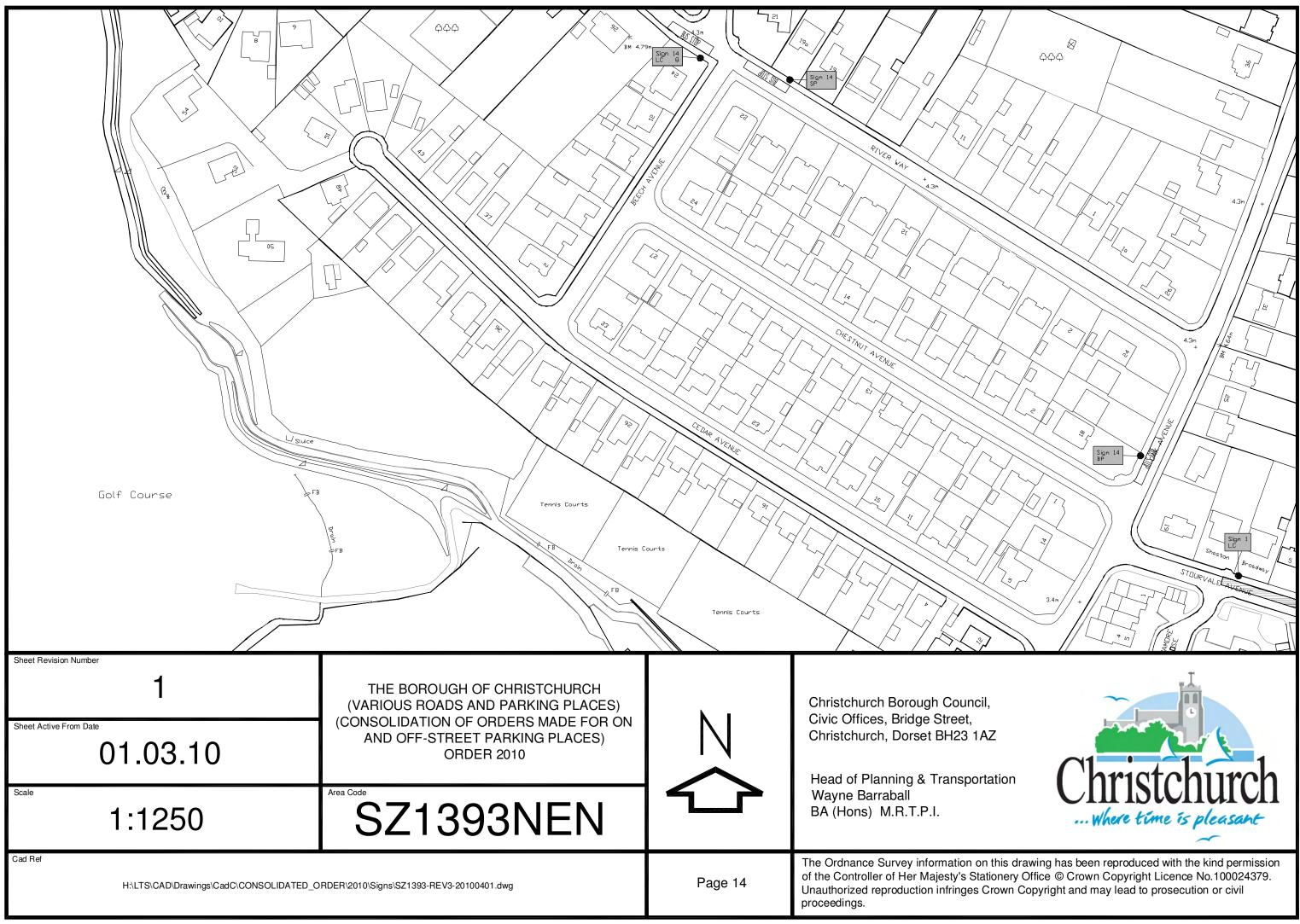


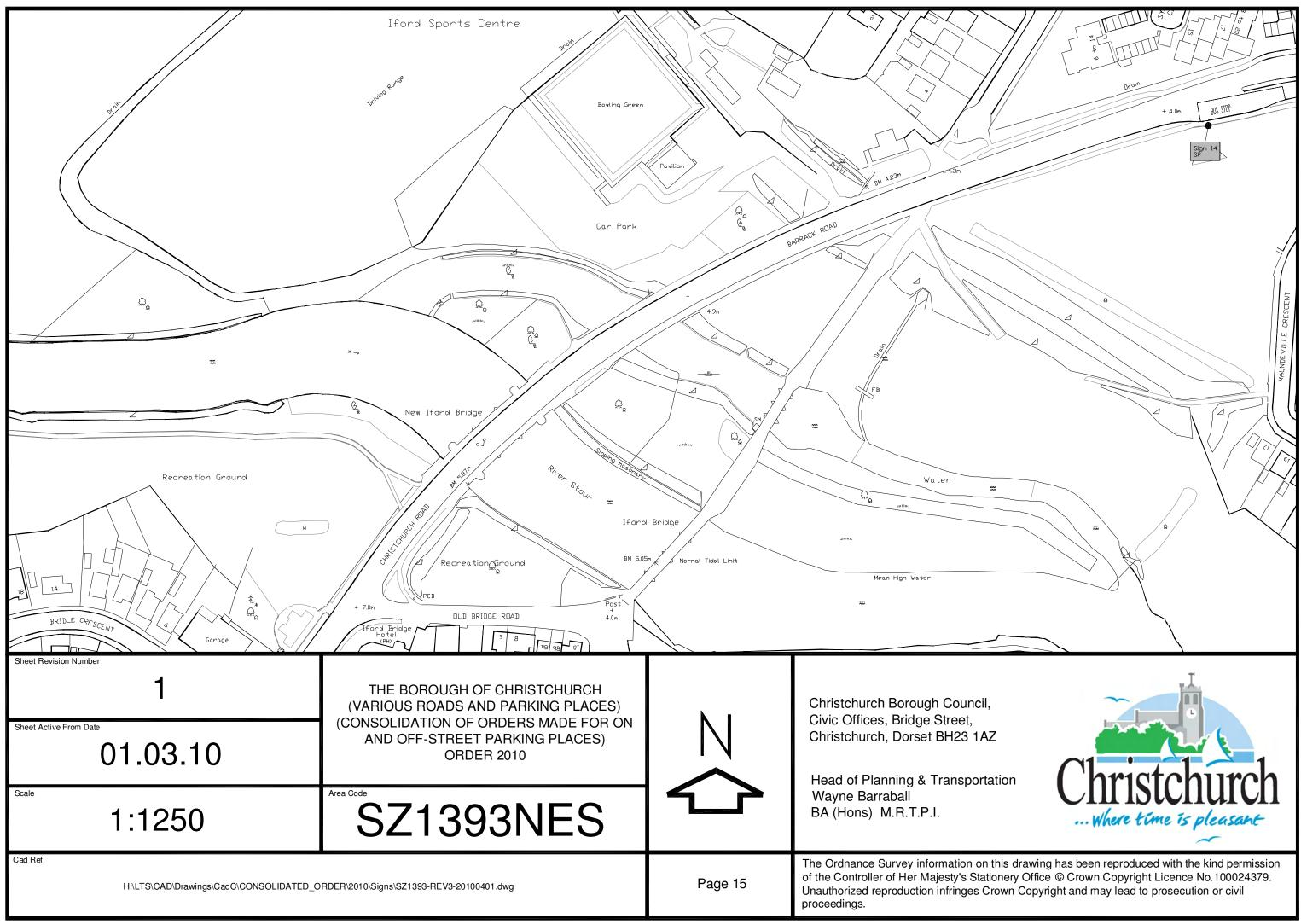


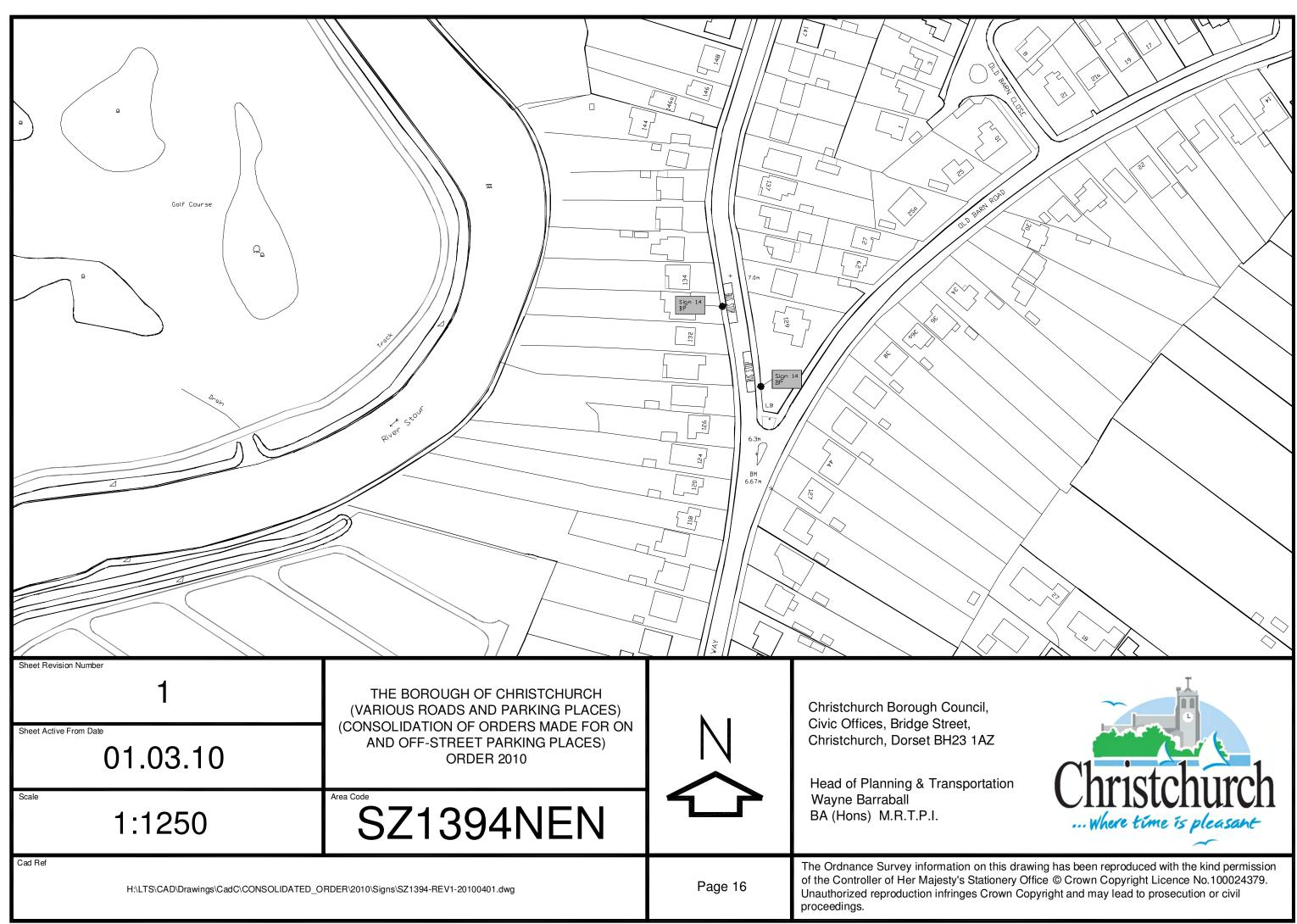


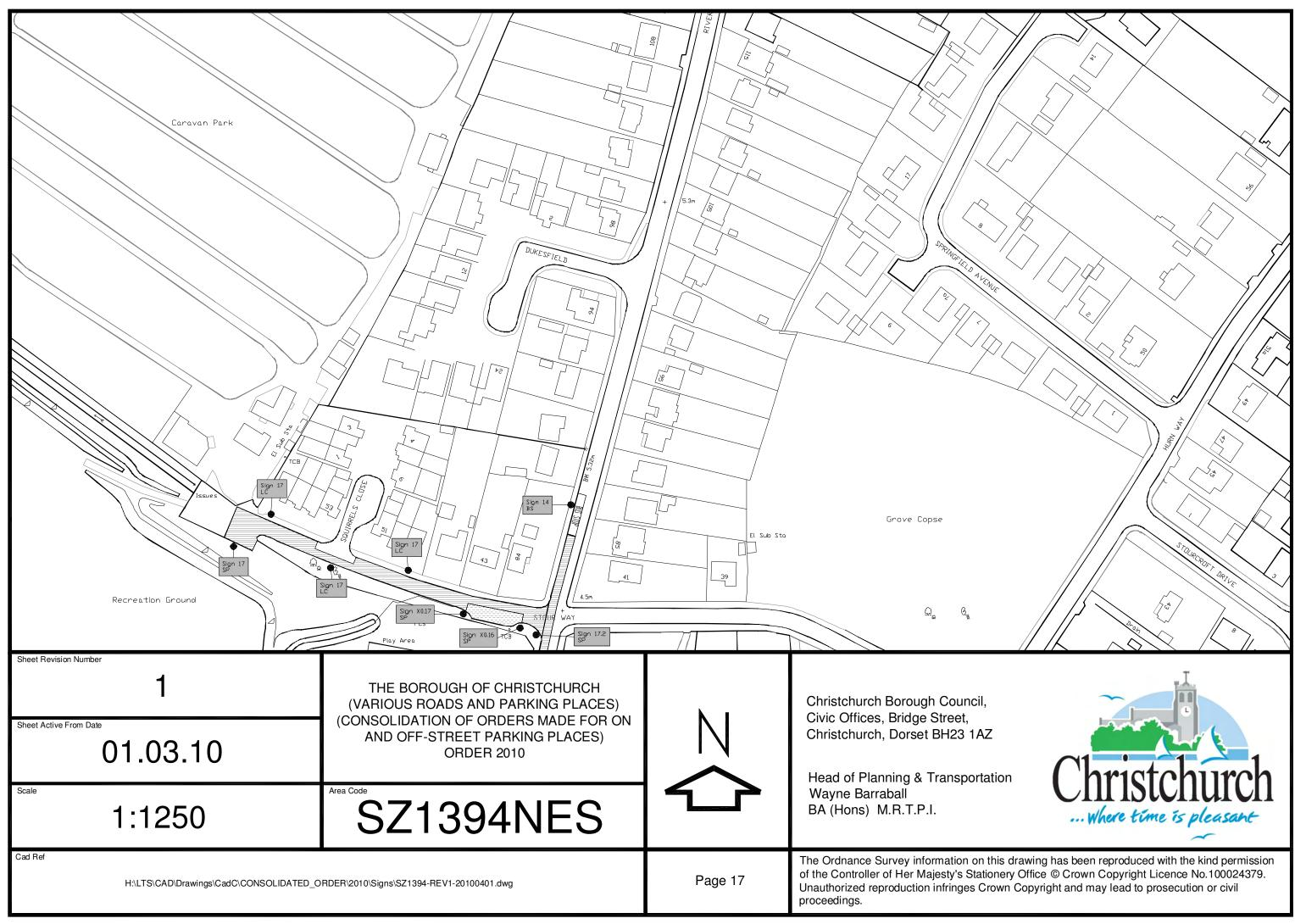


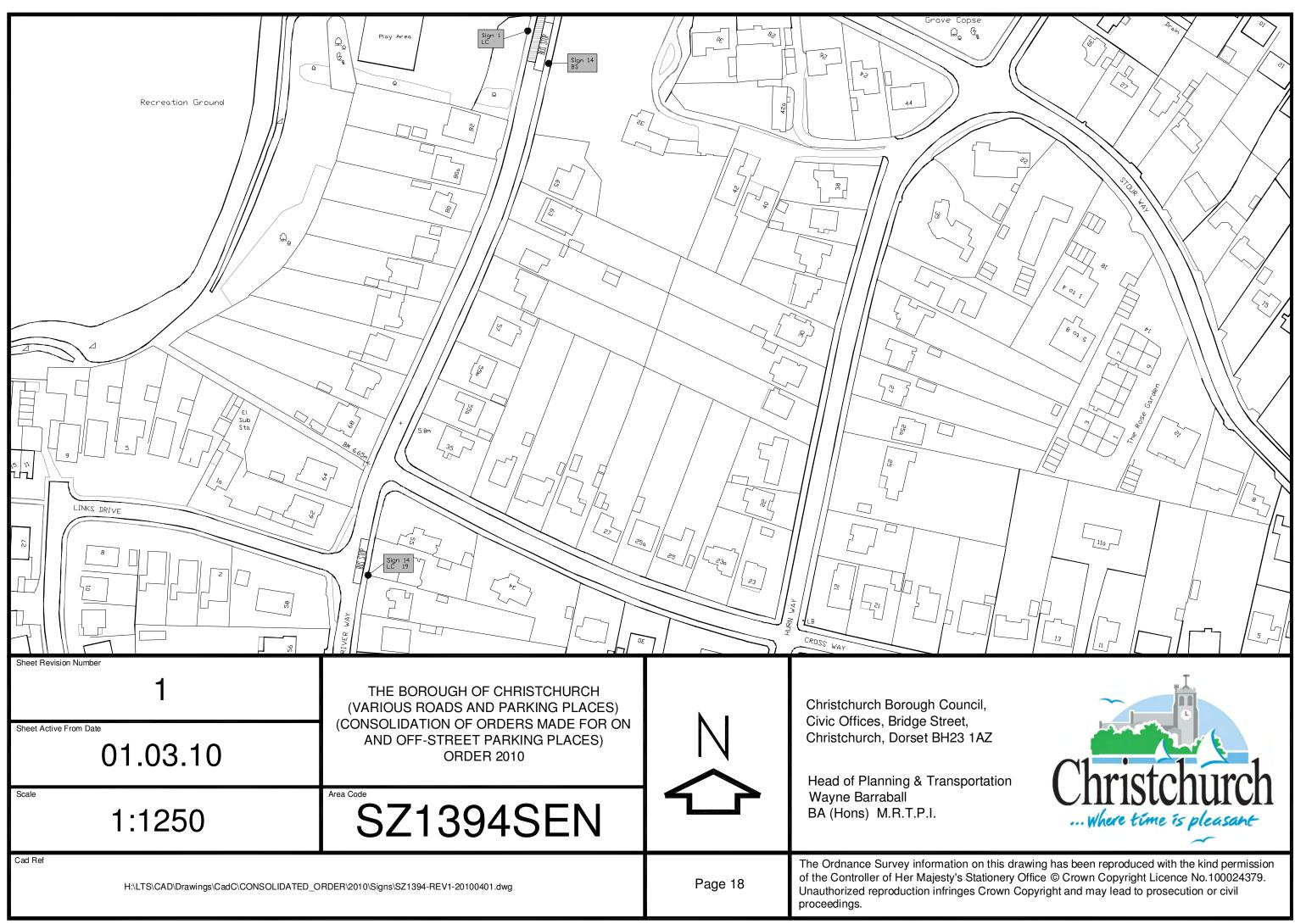


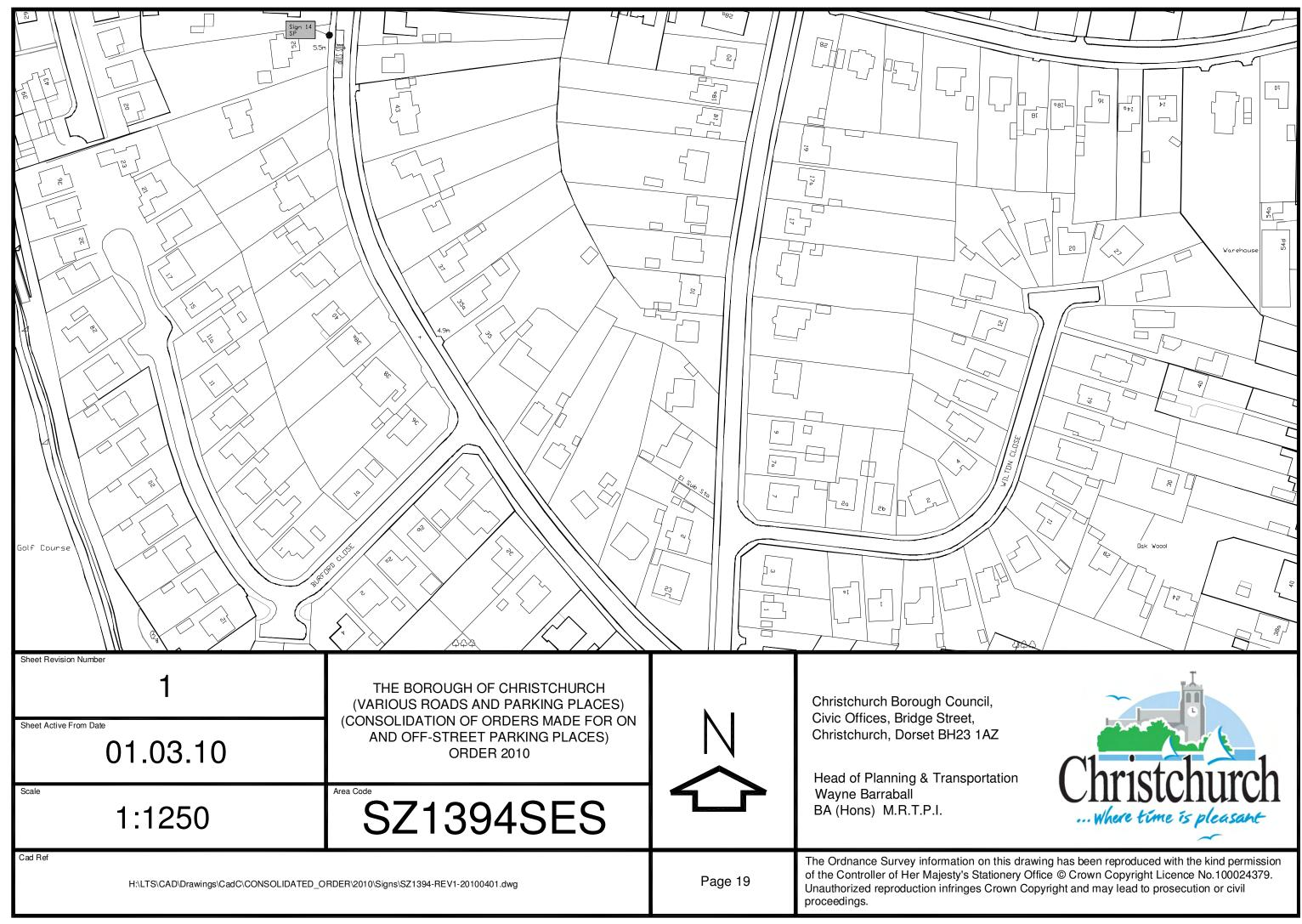










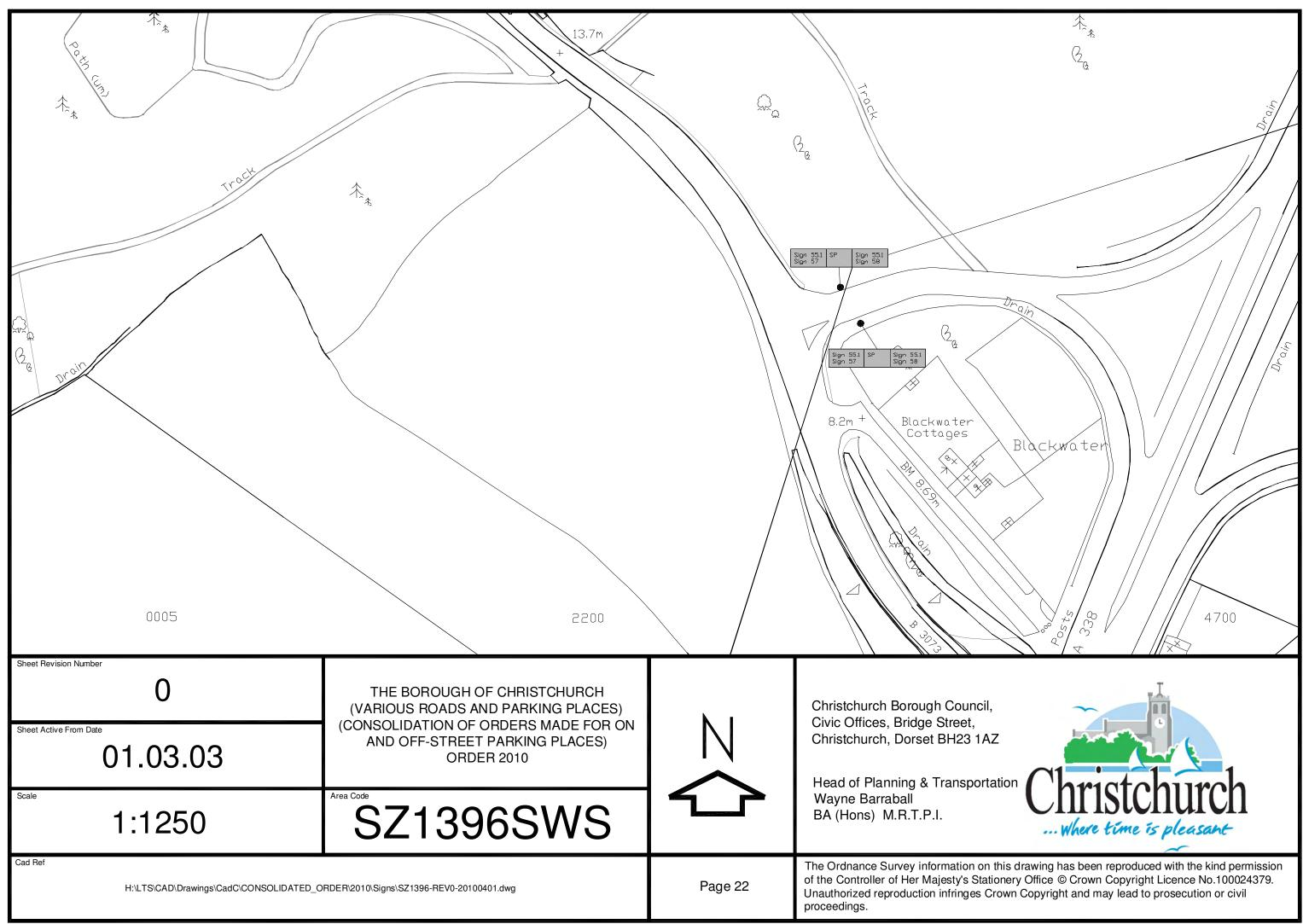


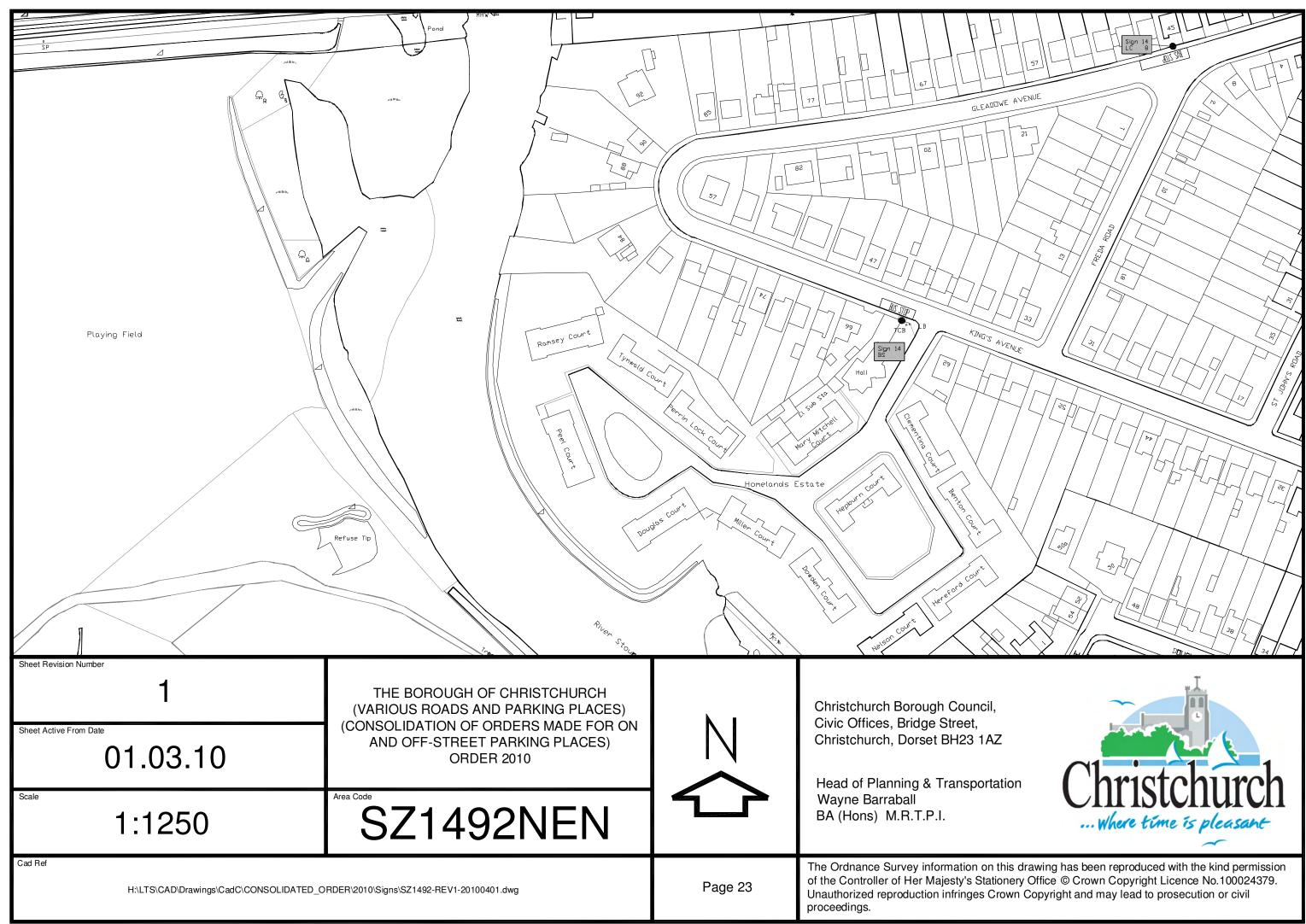
| Blackwater | Ga Aa Blockwater Firs A C C C C C C C C C C C C C | | Cg willins institutes insti |
|--|---|---------|--|
| Sheet Revision Number | THE BOROUGH OF CHRISTCHURCH (VARIOUS ROADS AND PARKING PLACES) | | Christchurch Borough Counci Civic Offices, Bridge Street, |
| Sheet Active From Date 01.03.03 | (CONSOLIDATION OF ORDERS MADE FOR ON AND OFF-STREET PARKING PLACES) ORDER 2010 | | Christchurch, Dorset BH23 1 Head of Planning & Transpor |
| ^{Scale} 1:1250 | Area Code SZ1395NEN | | Wayne Barraball BA (Hons) M.R.T.P.I. |
| Cad Ref H:\LTS\CAD\Drawings\CadC\CONSOLIDATED_C | DRDER\2010\Signs\SZ1395-REV1-20100401.dwg | Page 20 | The Ordnance Survey information of of the Controller of Her Majesty's Sta Unauthorized reproduction infringes proceedings. |

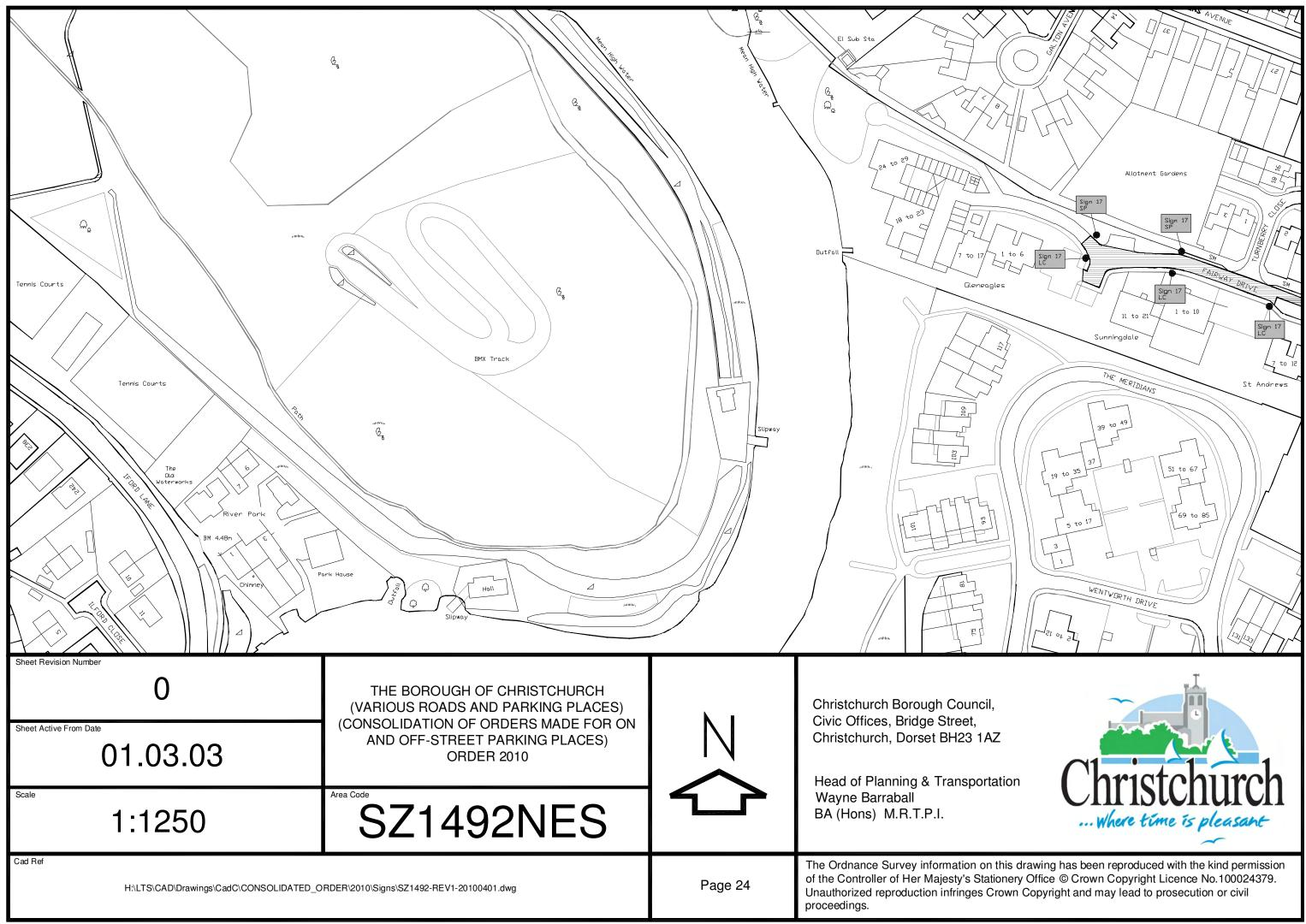


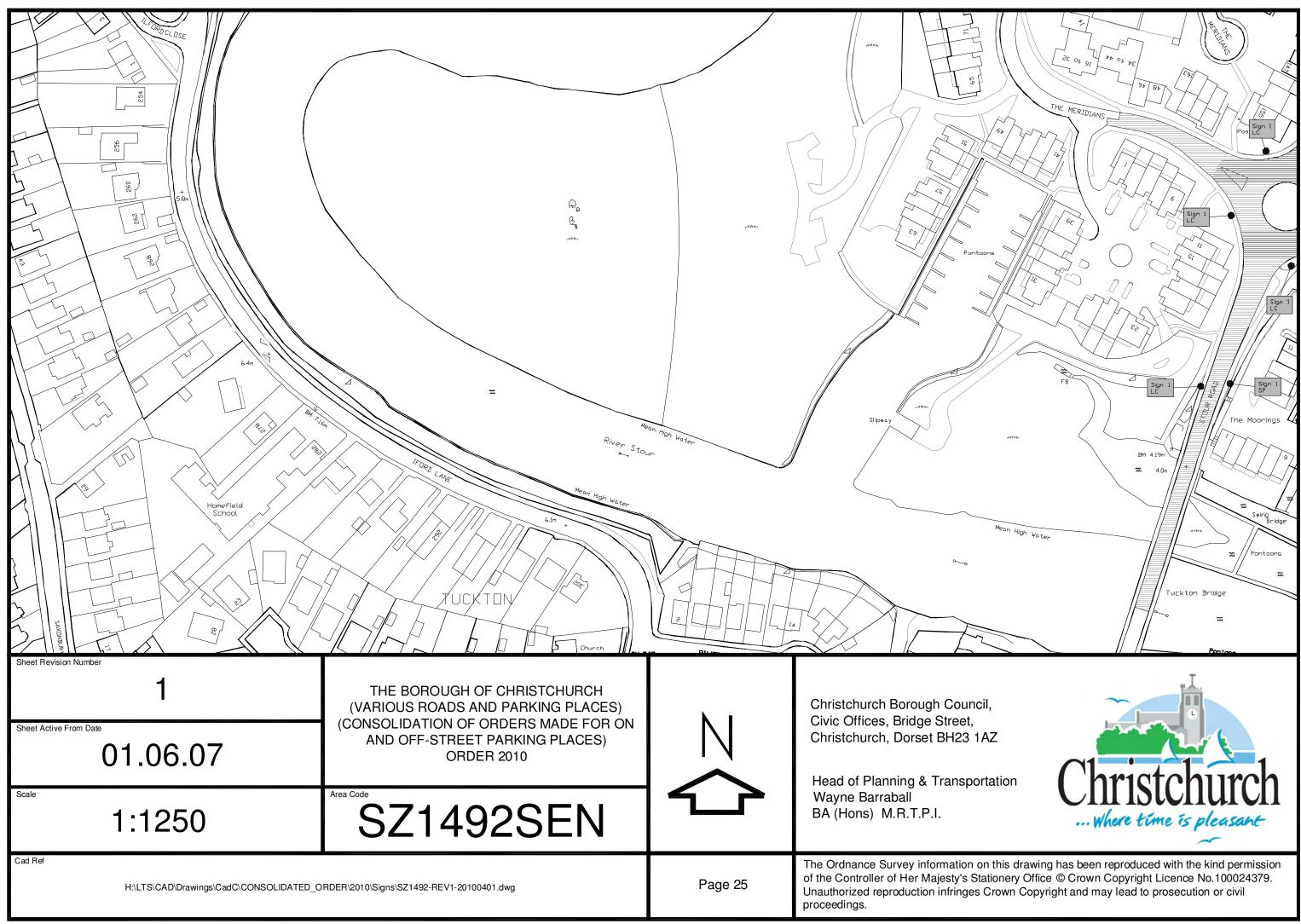
| Golf Course | | CUNIFER CLUSE | ign 14 is is is is is is is is is is |
|---|---|---------------|--|
| Sheet Revision Number | THE BOROUGH OF CHRISTCHURCH (VARIOUS ROADS AND PARKING PLACES) (CONSOLIDATION OF ORDERS MADE FOR ON | NI | Christchurch Borough Coun Civic Offices, Bridge Street, |
| 01.03.10 | AND OFF-STREET PARKING PLACES) ORDER 2010 | | Christchurch, Dorset BH23 |
| ^{Scale} 1:1250 | Area Code SZ1395SES | | Wayne Barraball BA (Hons) M.R.T.P.I. |
| Cad Ref H:\LTS\CAD\Drawings\CadC\CONSOLIDATED_C | RDER\2010\Signs\SZ1395-REV1-20100401.dwg | Page 21 | The Ordnance Survey information of the Controller of Her Majesty's S Unauthorized reproduction infringer proceedings. |

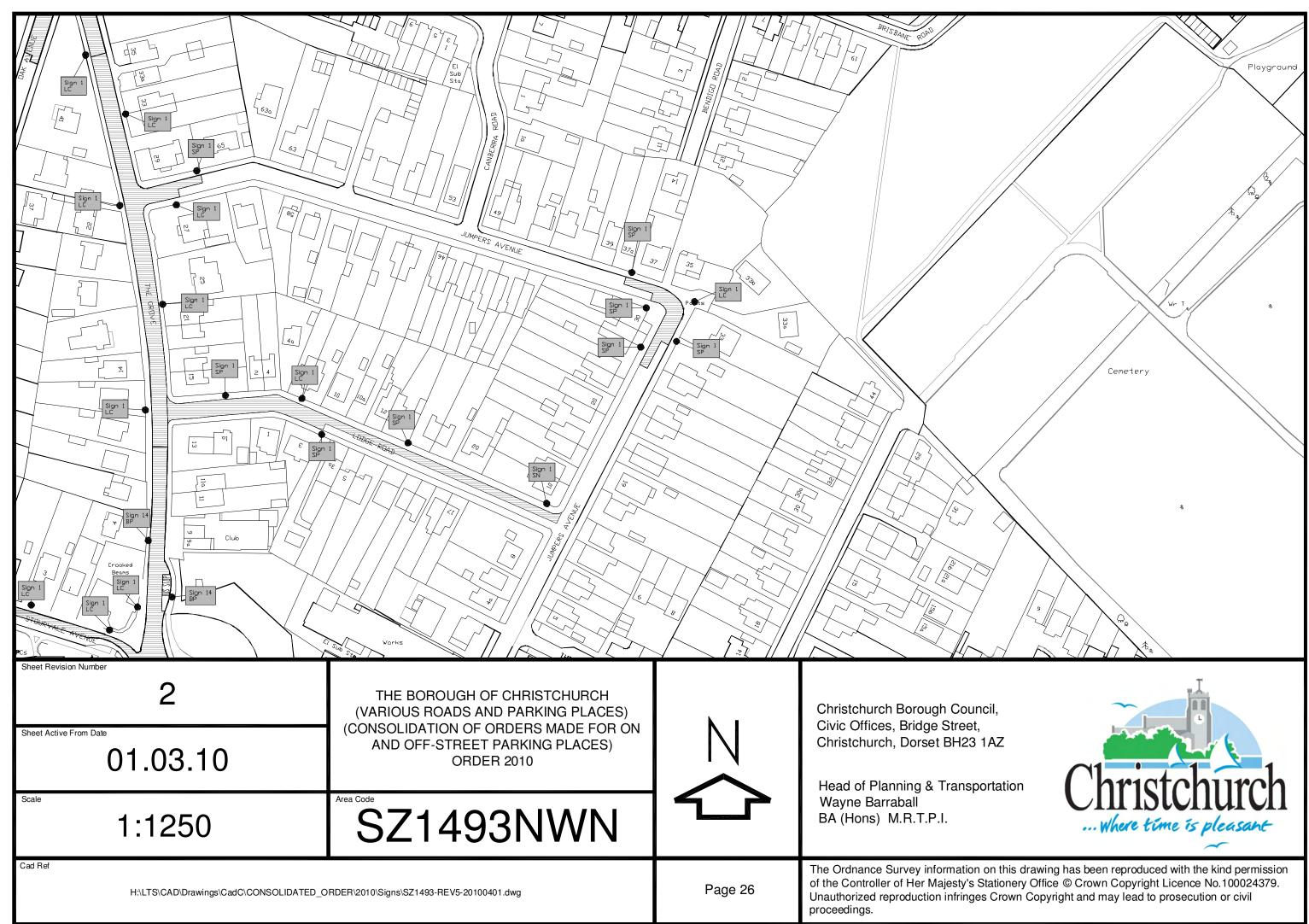


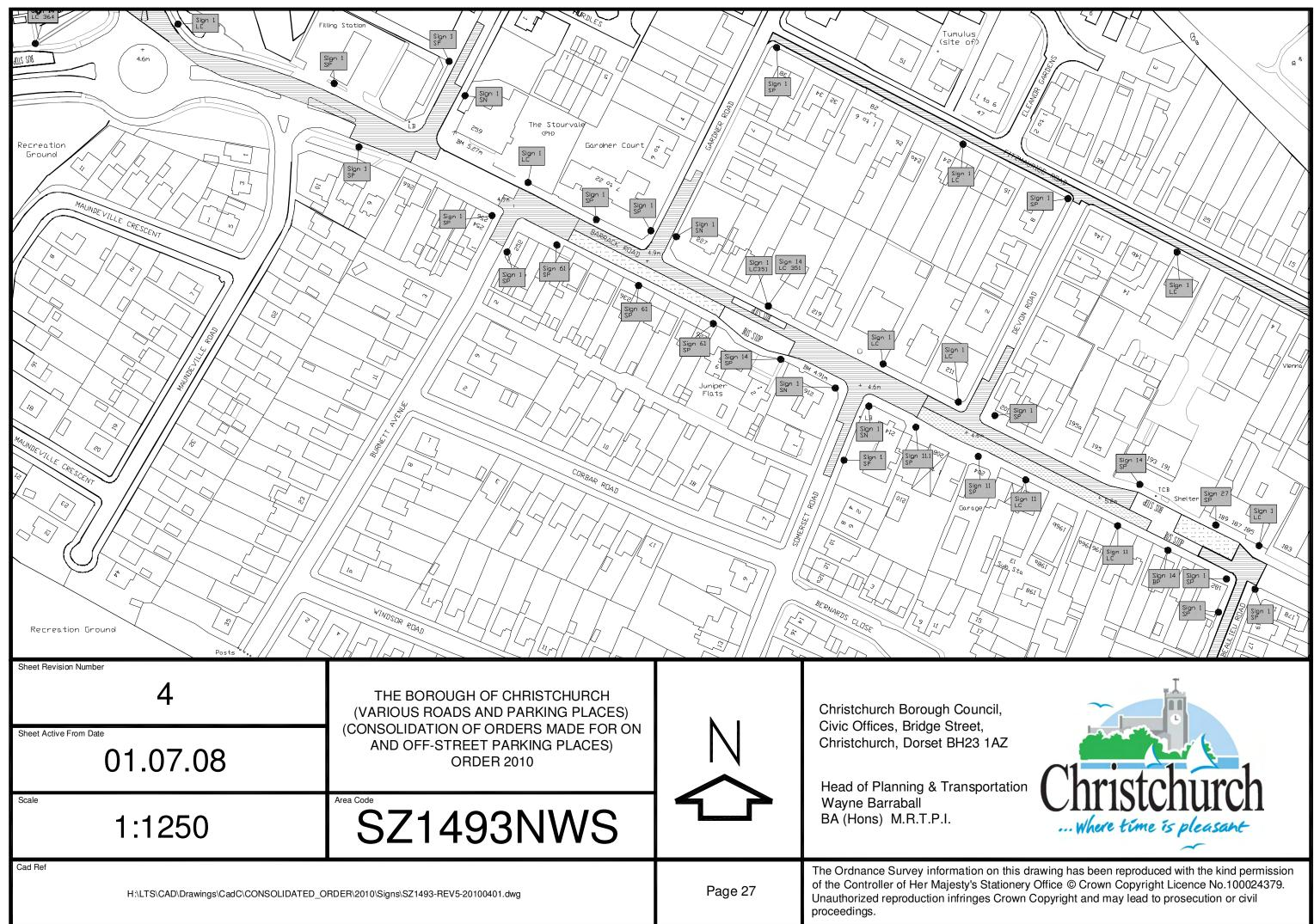


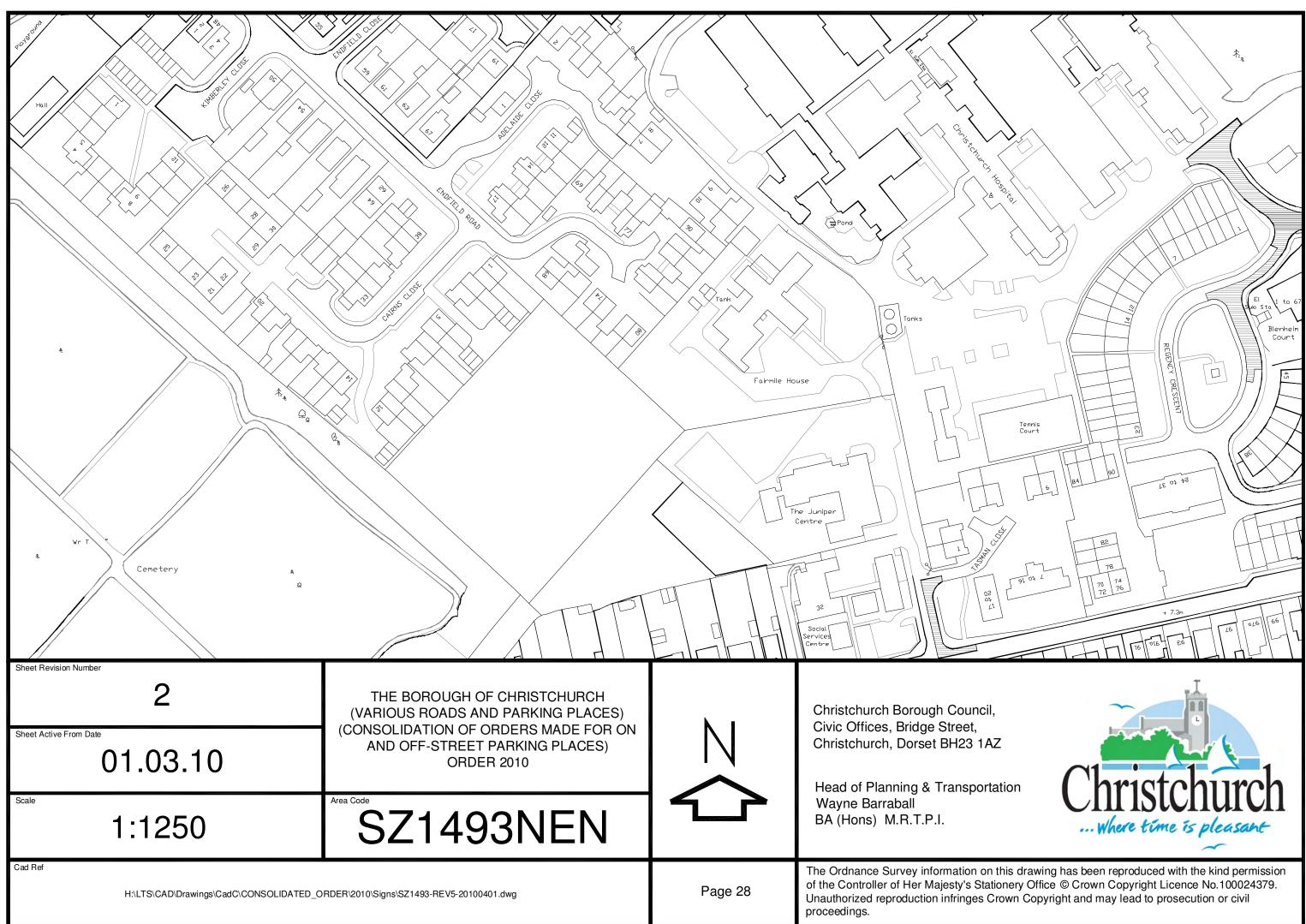


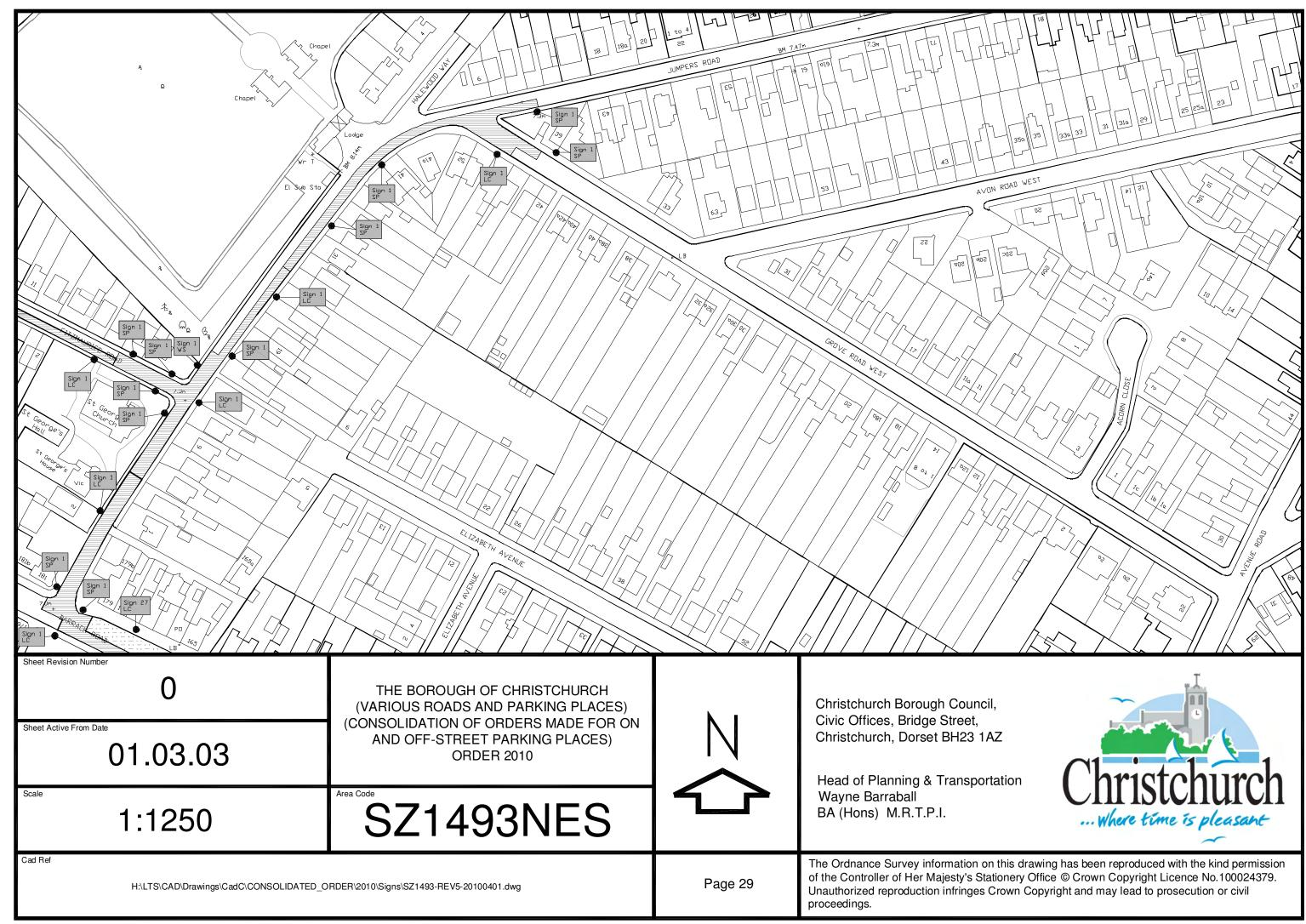


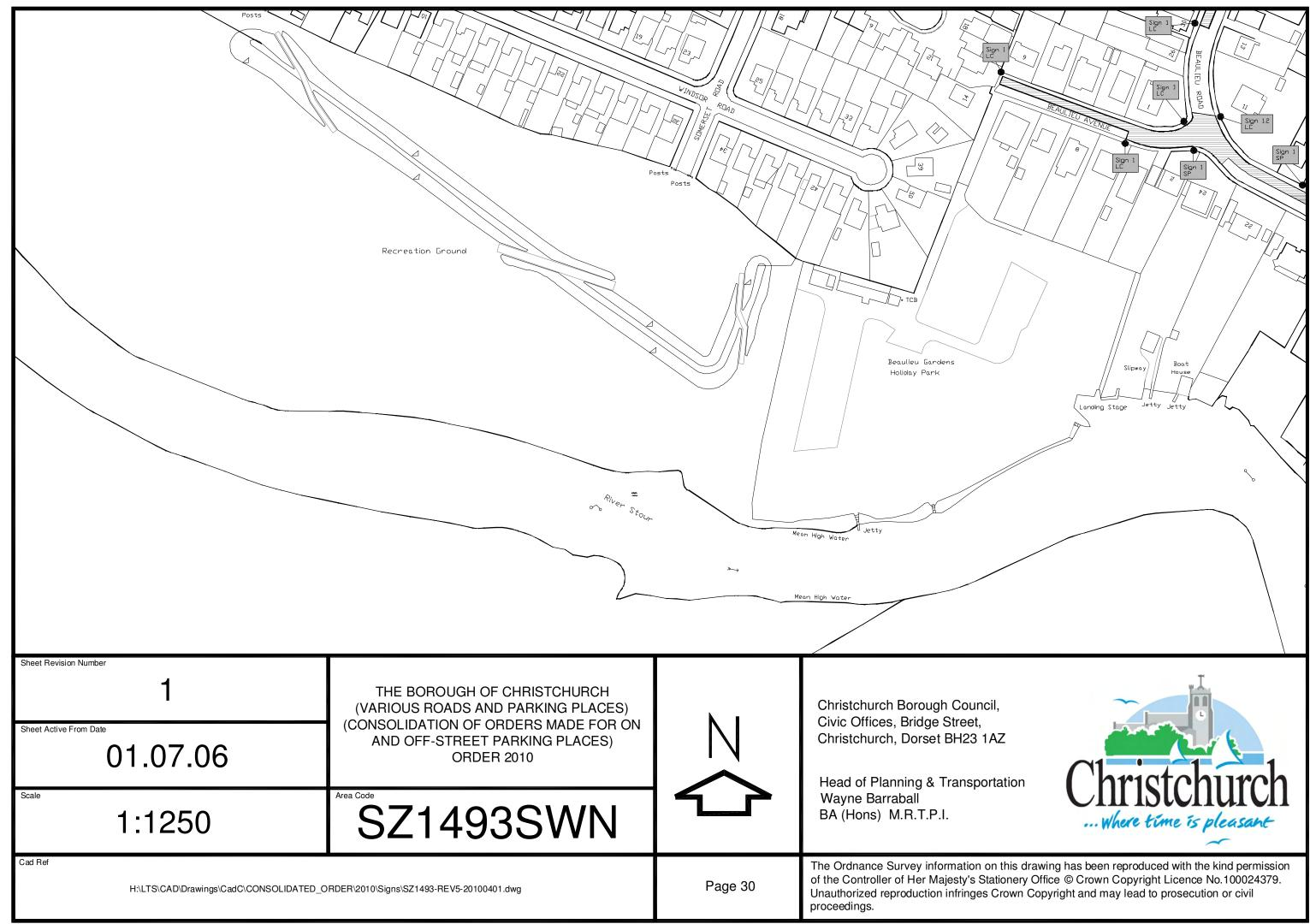


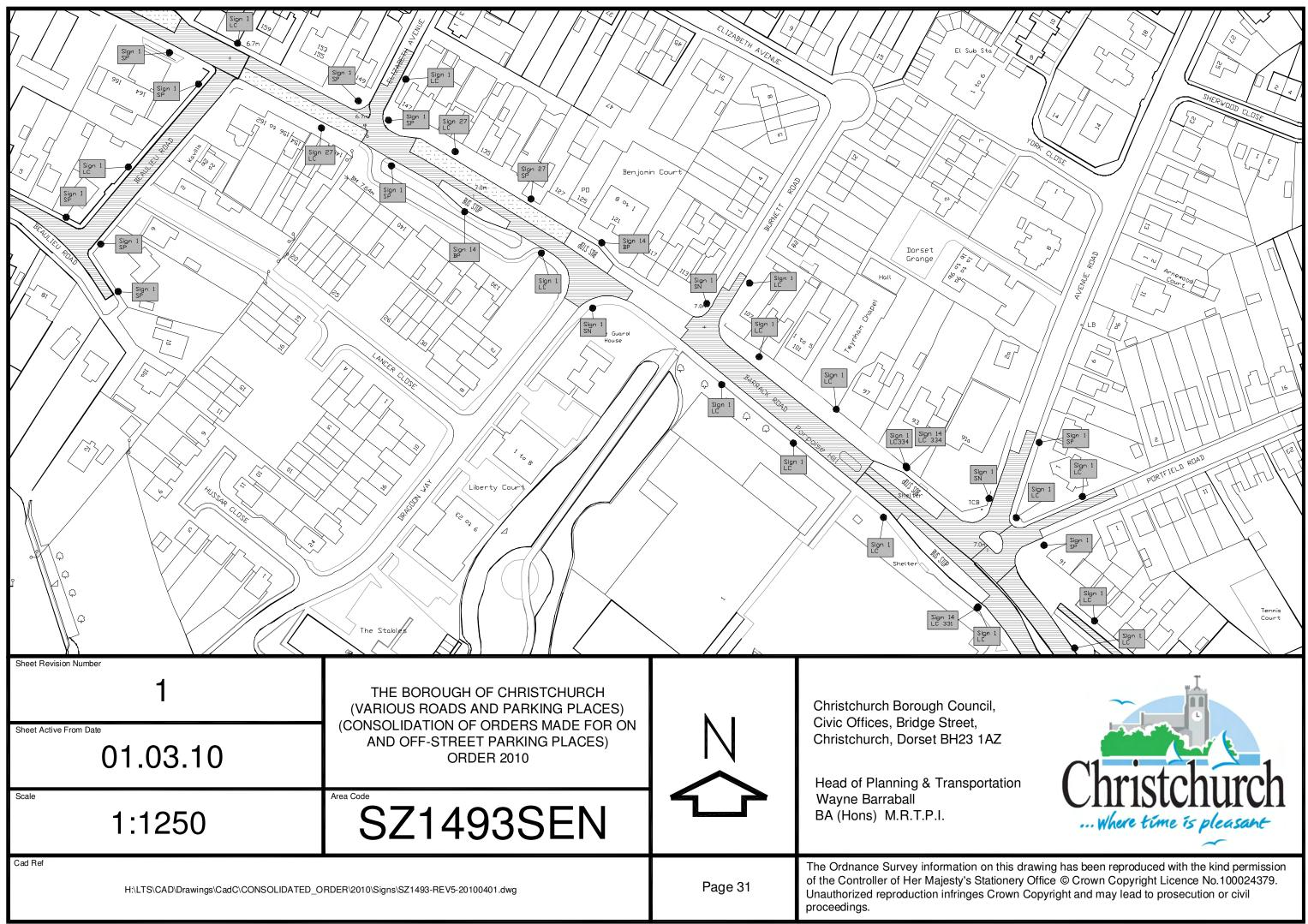


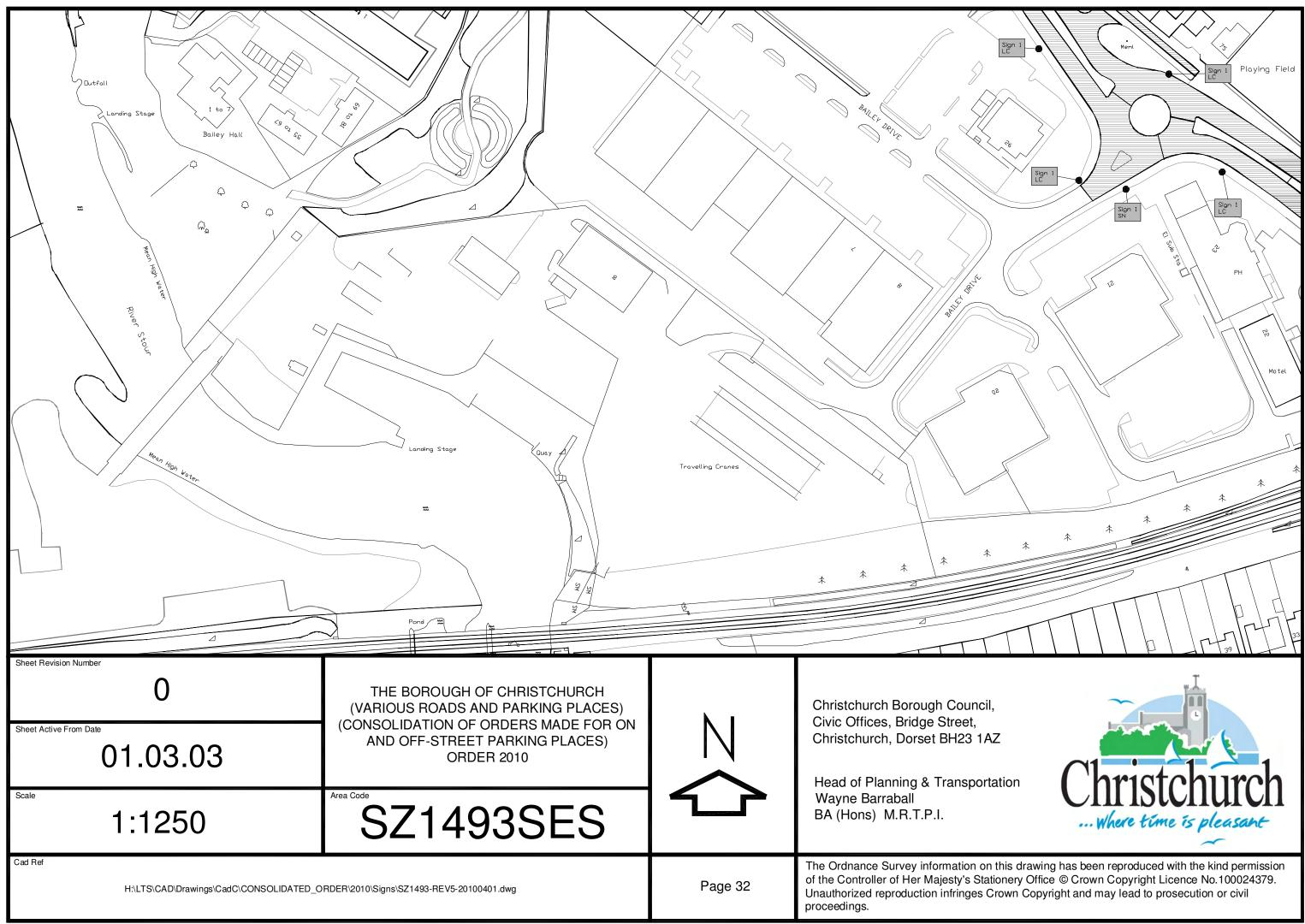


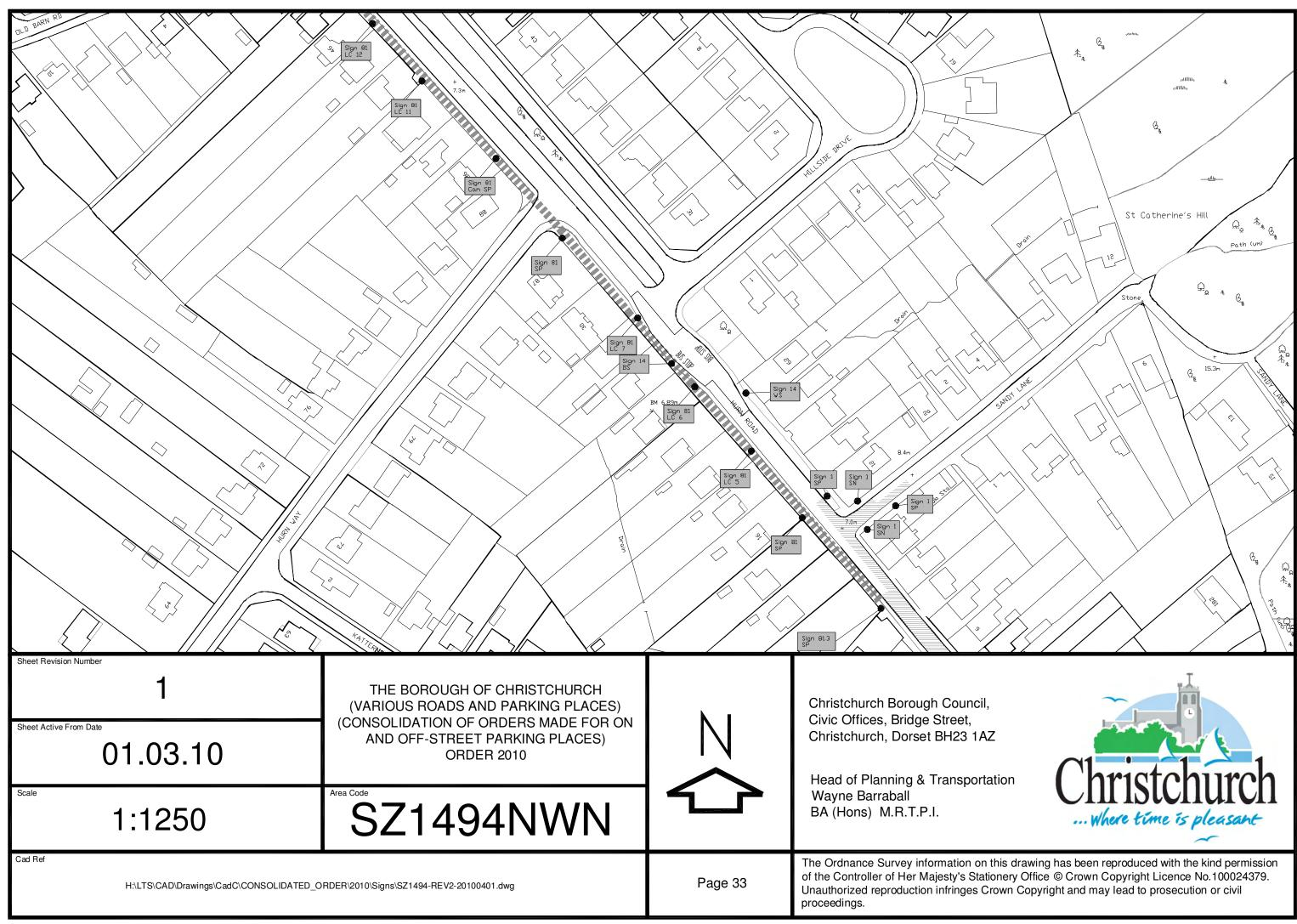


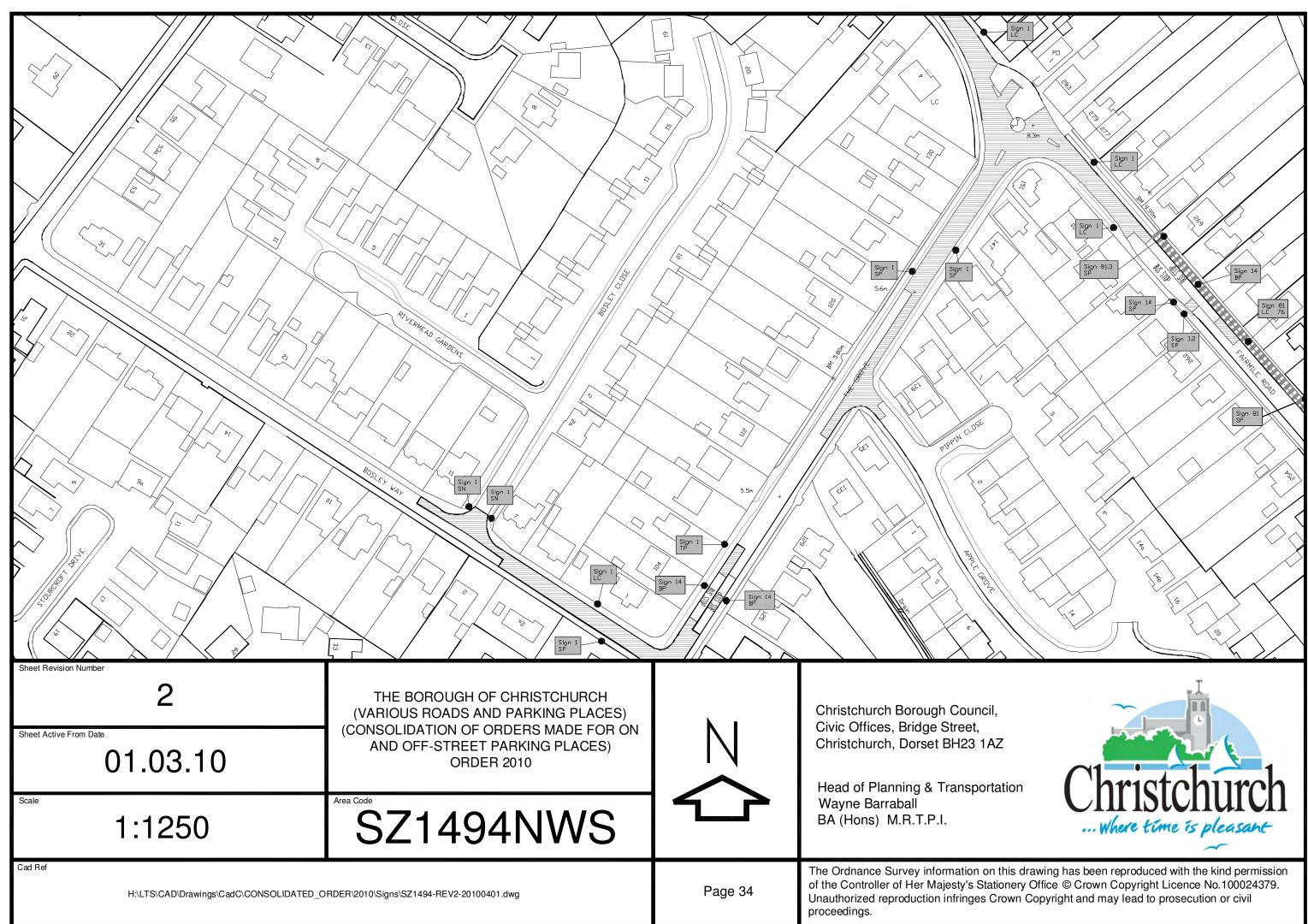


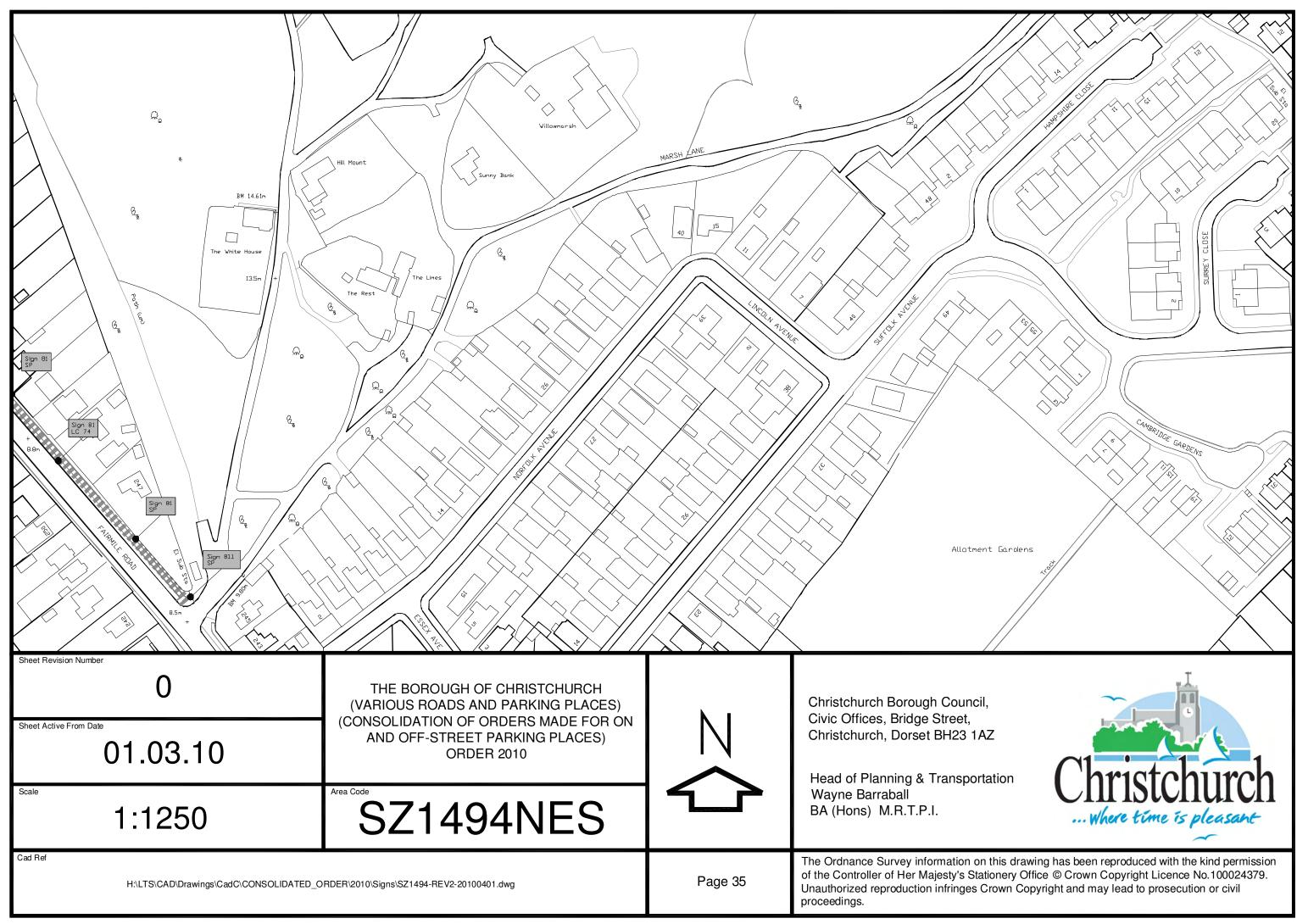


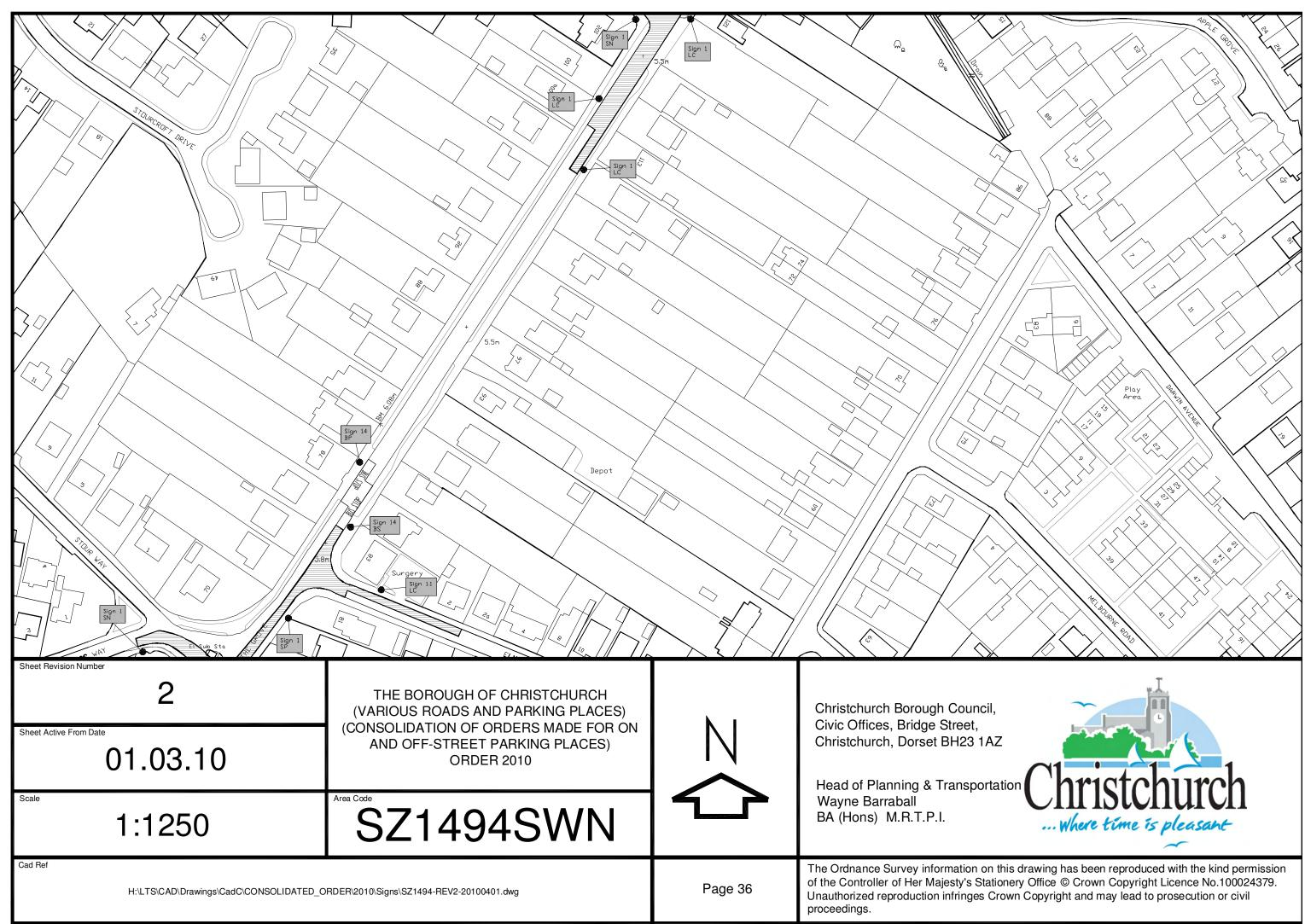


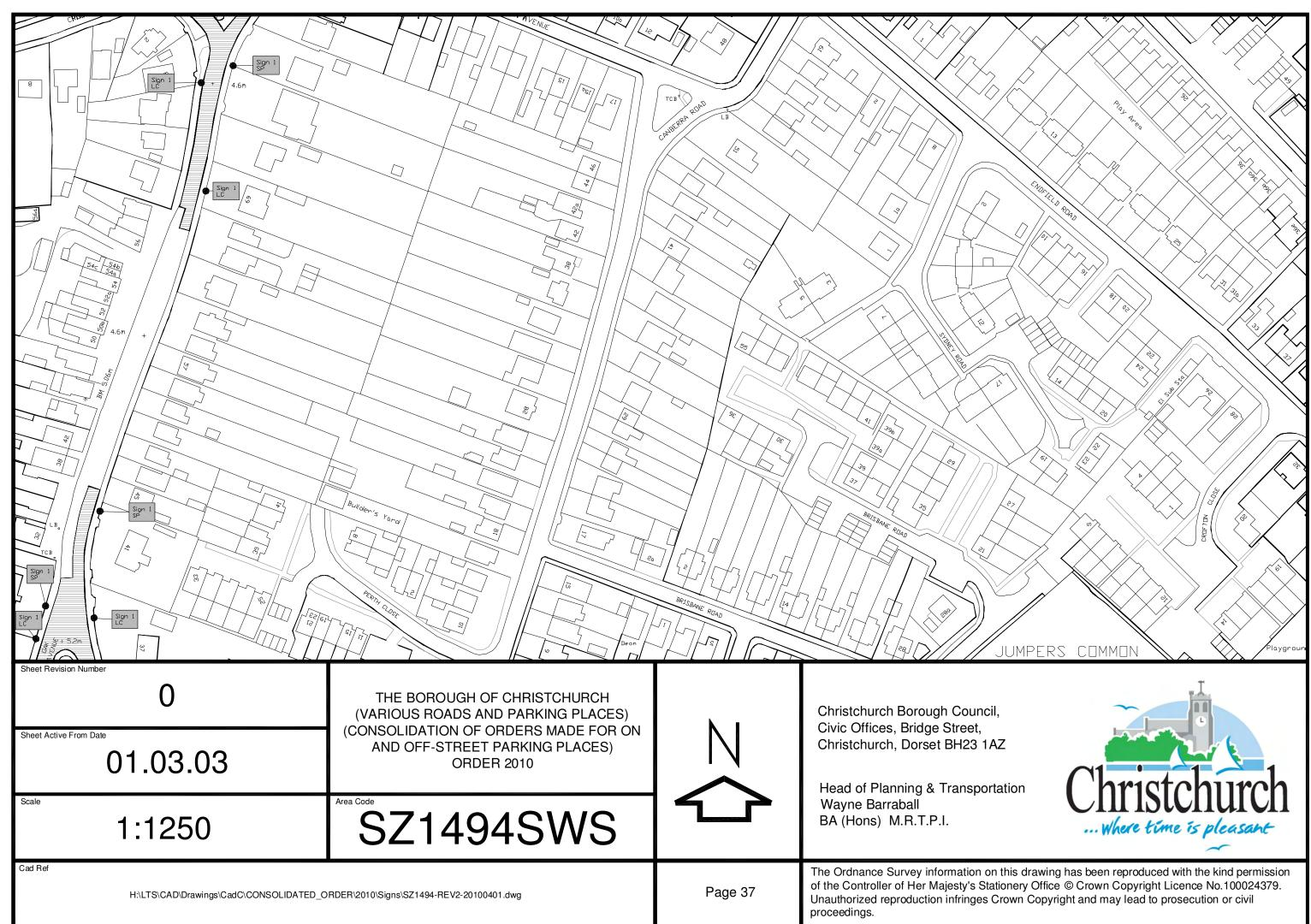


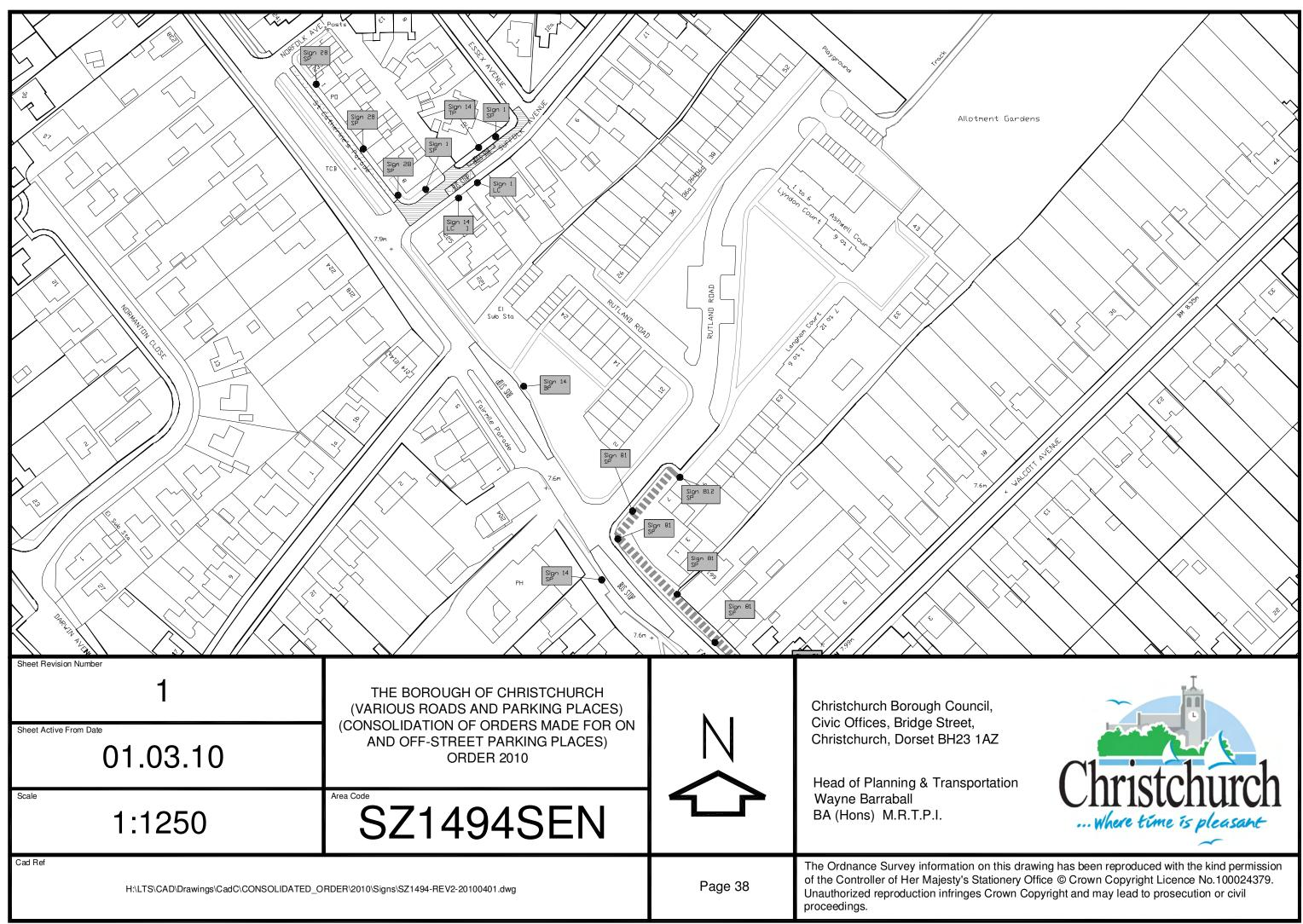


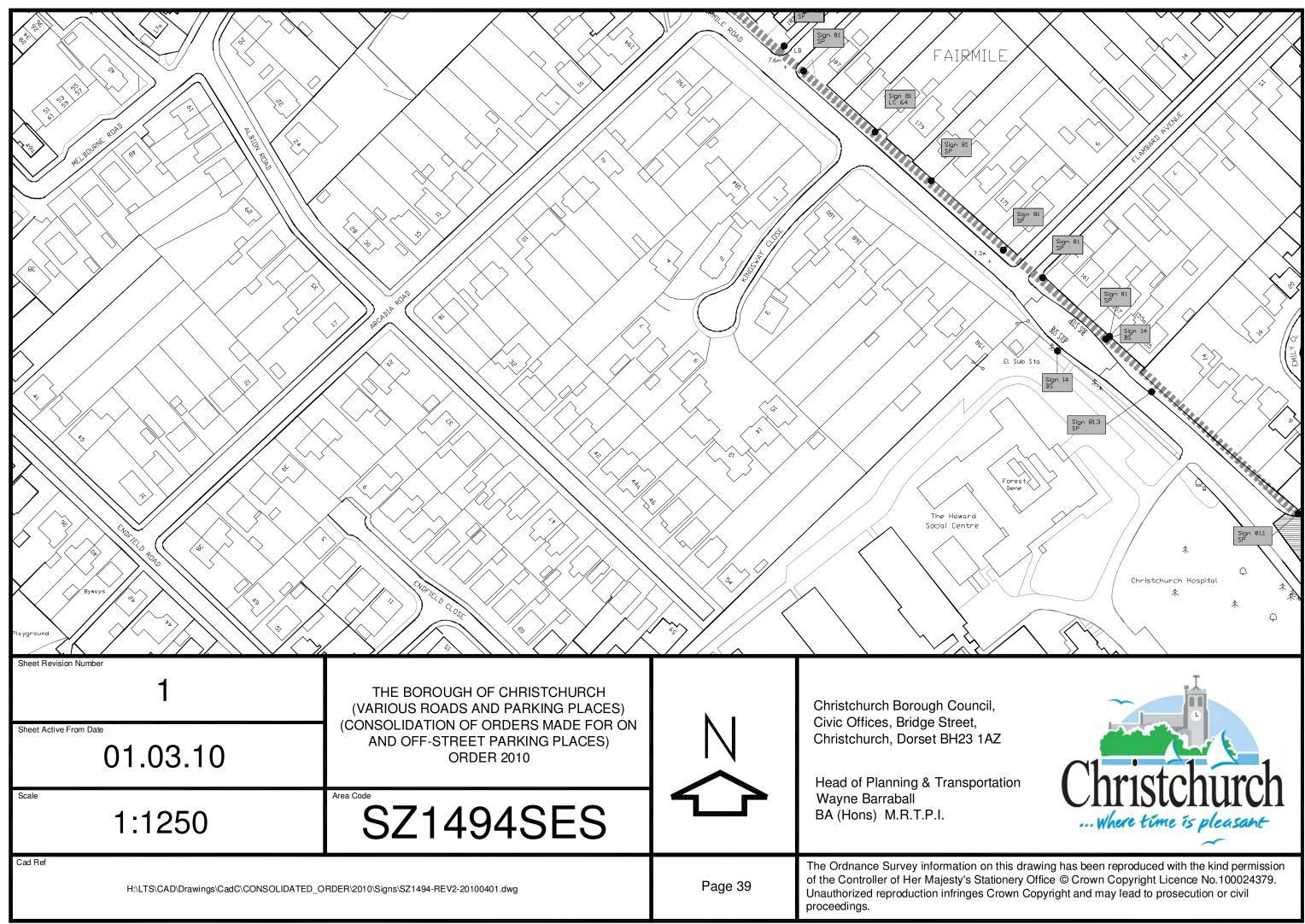


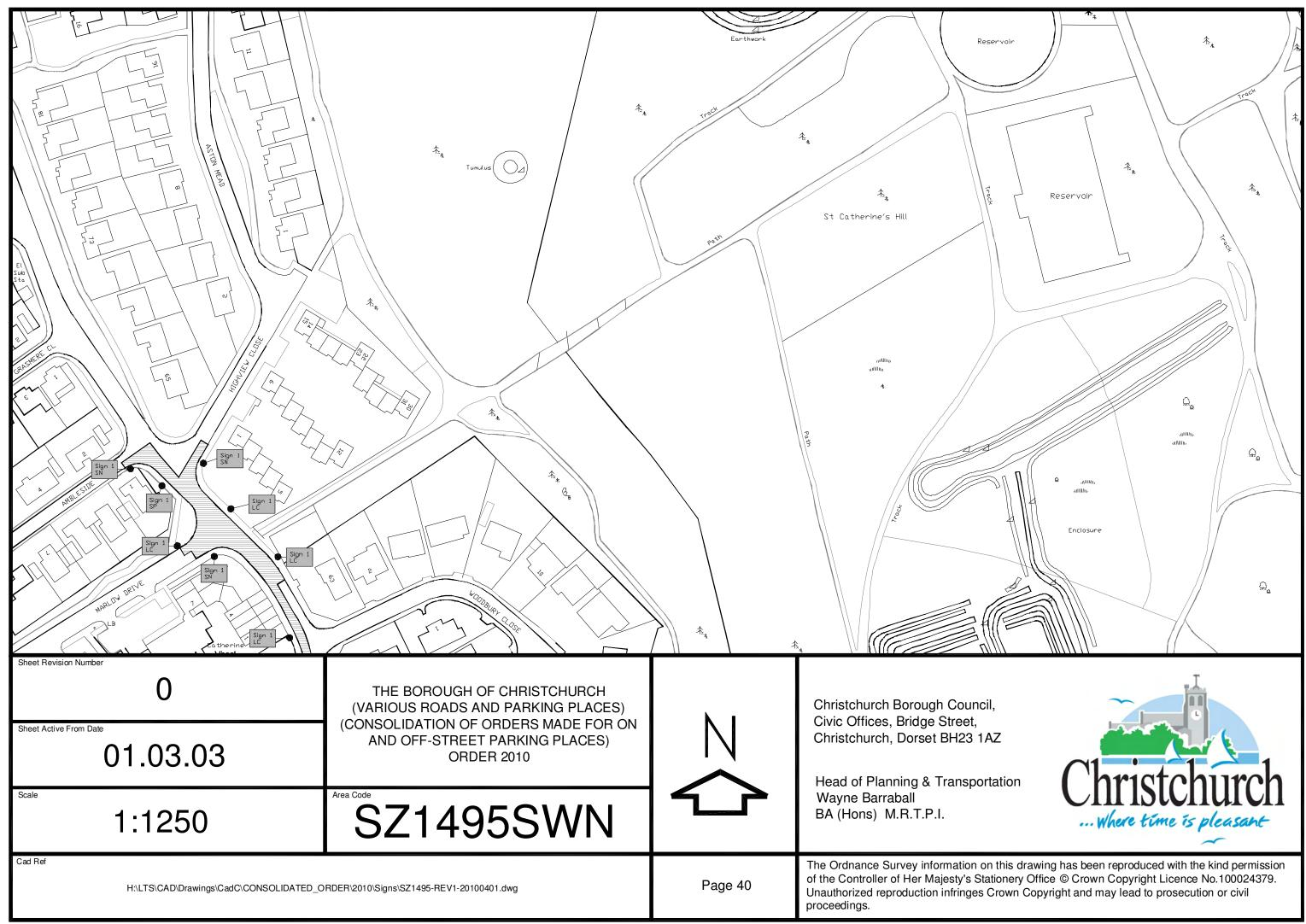


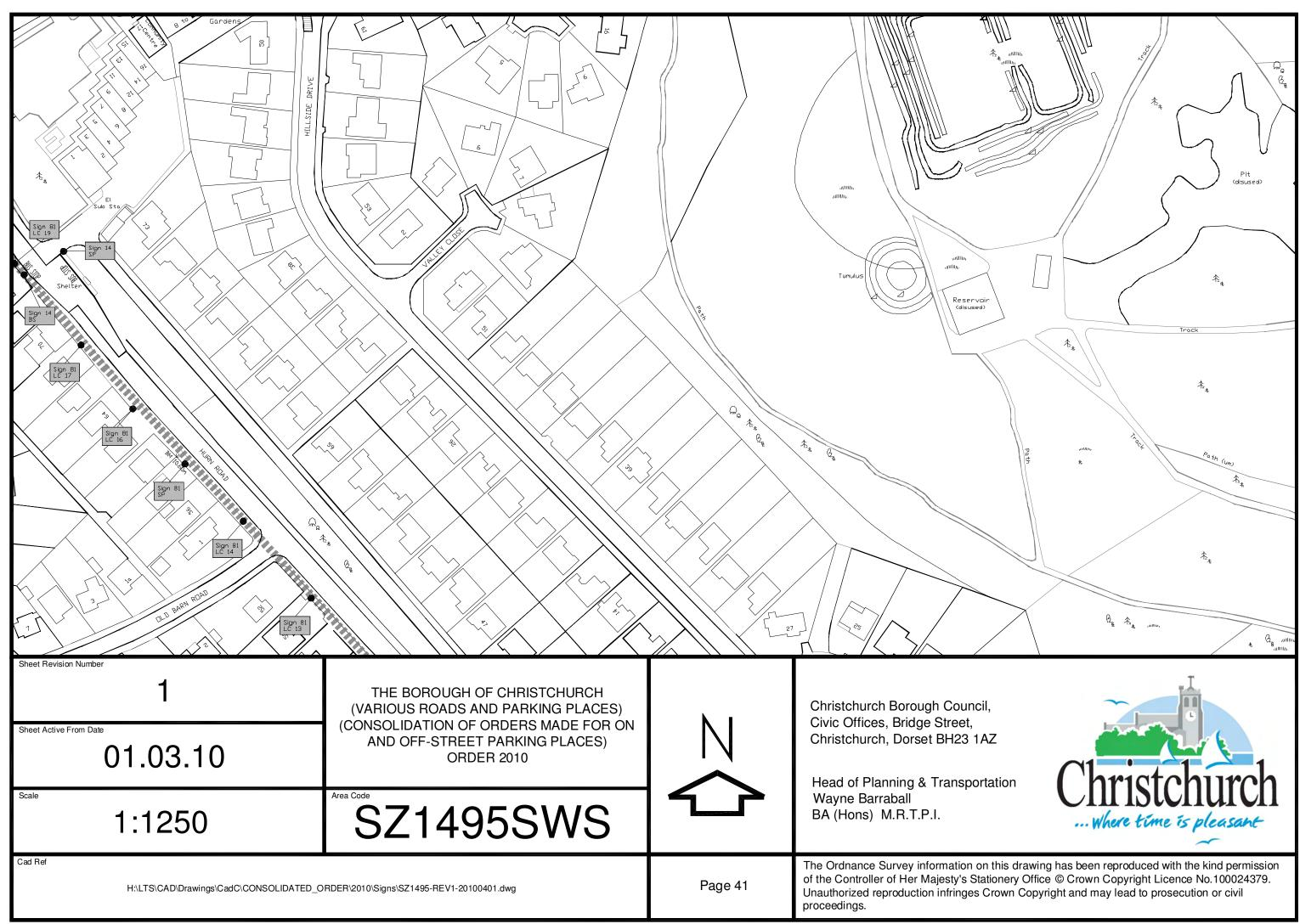


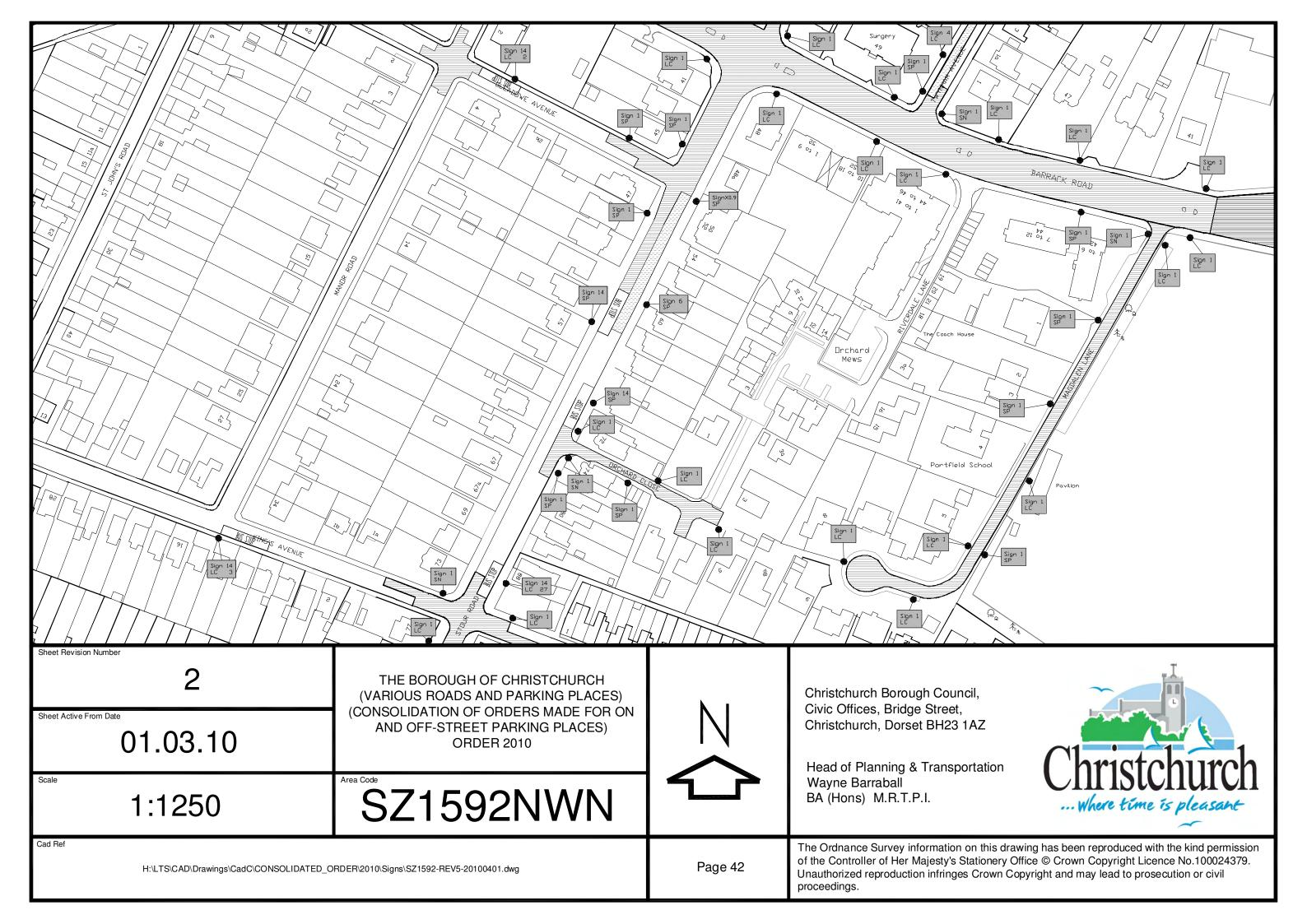


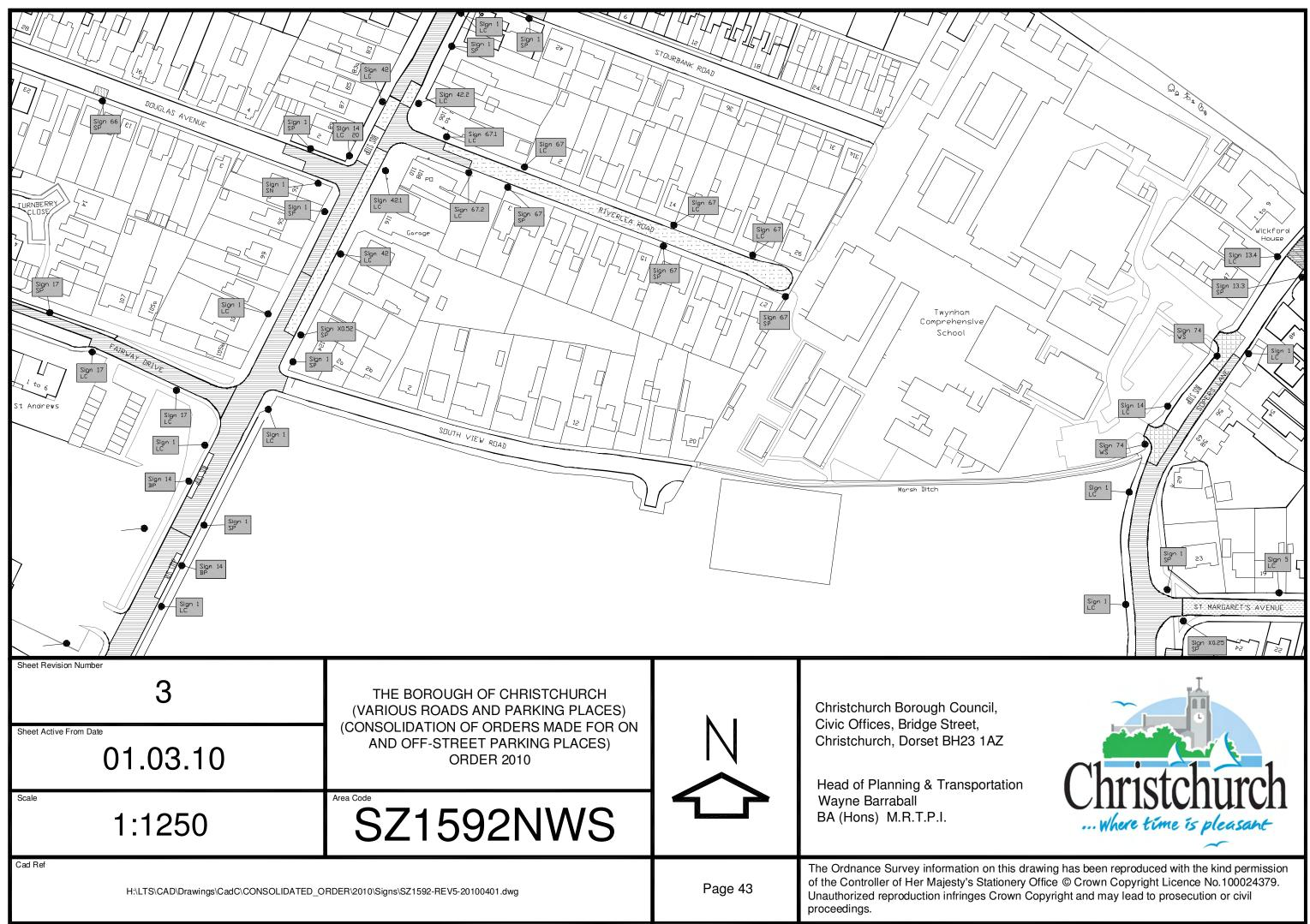


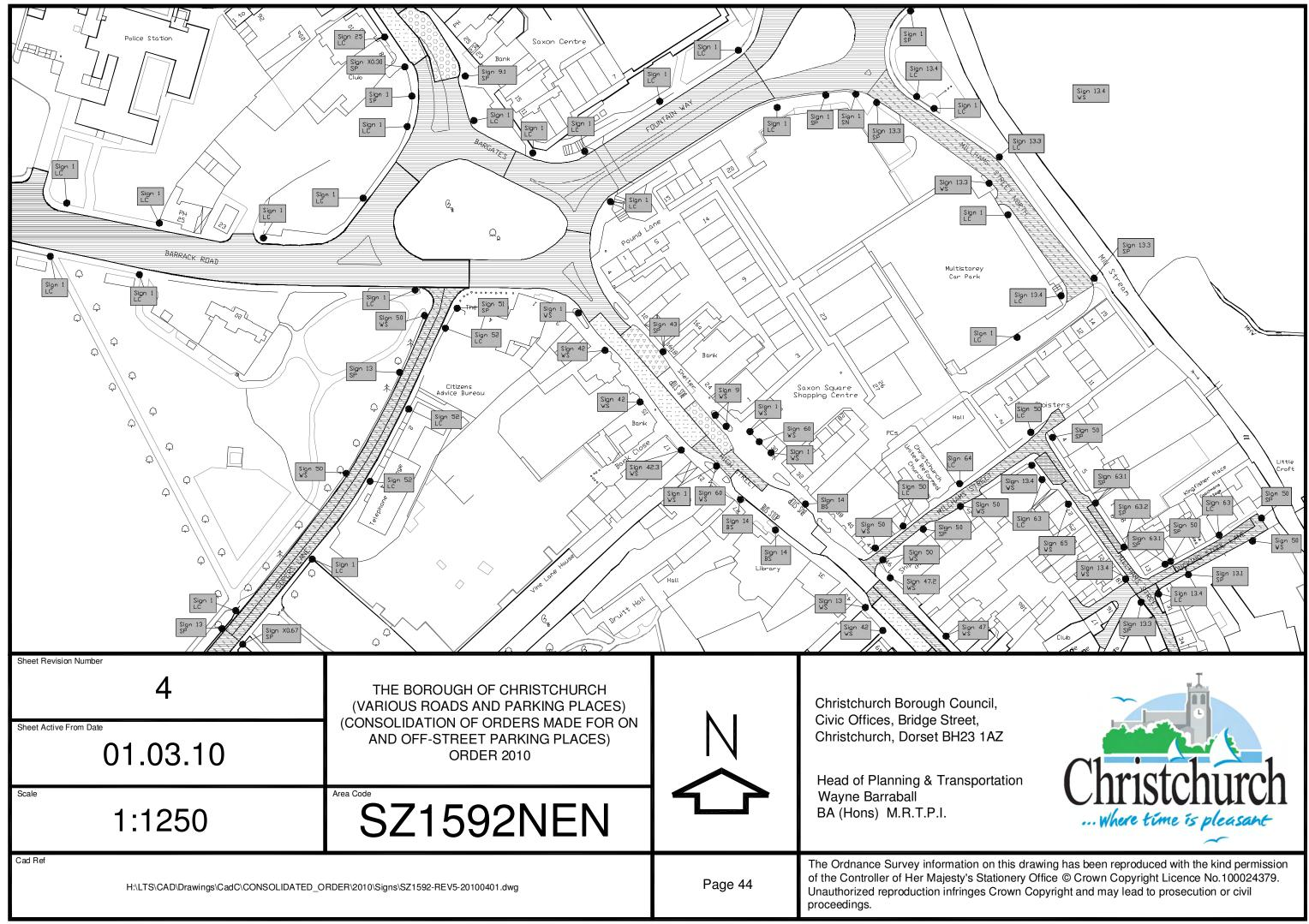


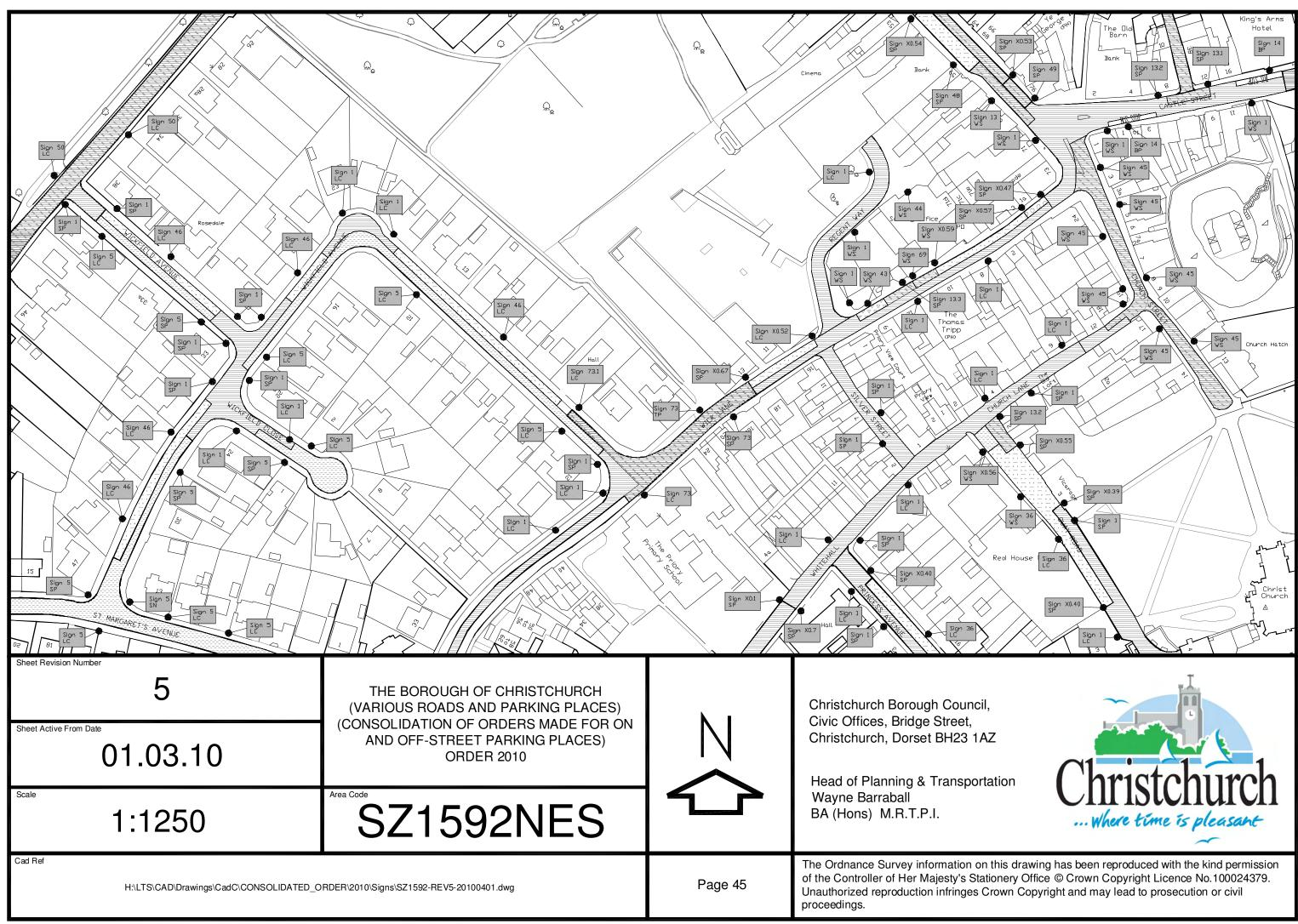


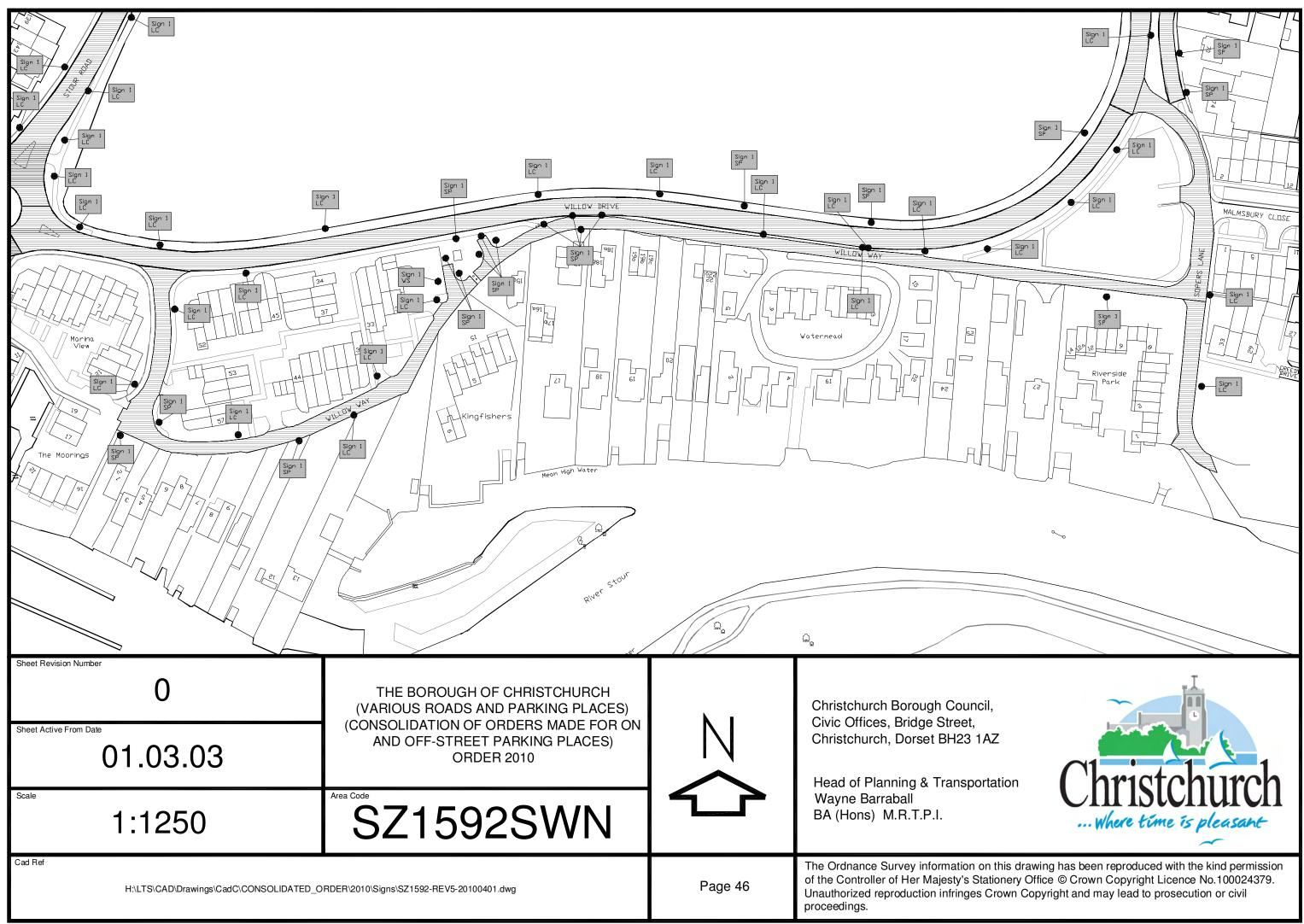


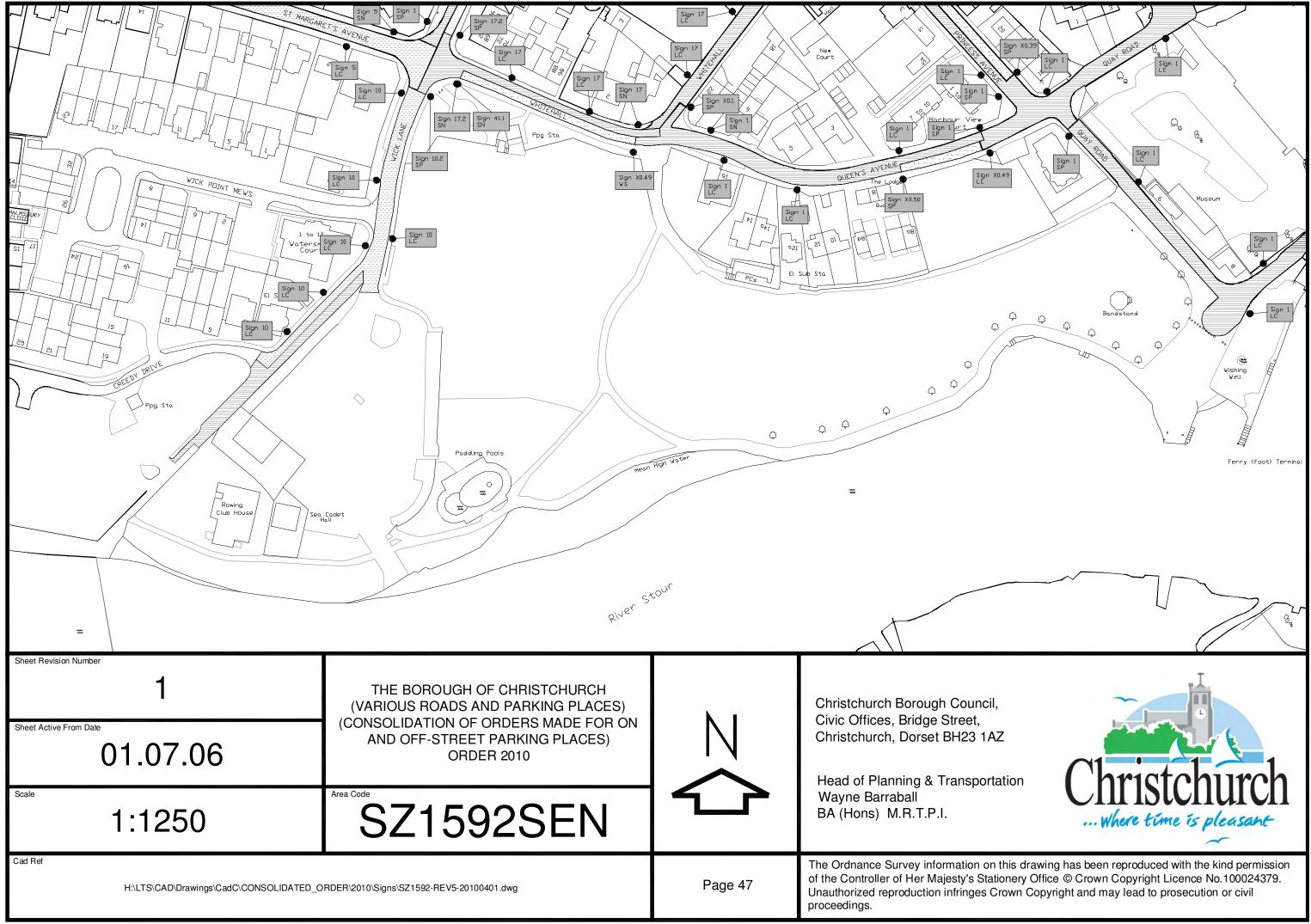


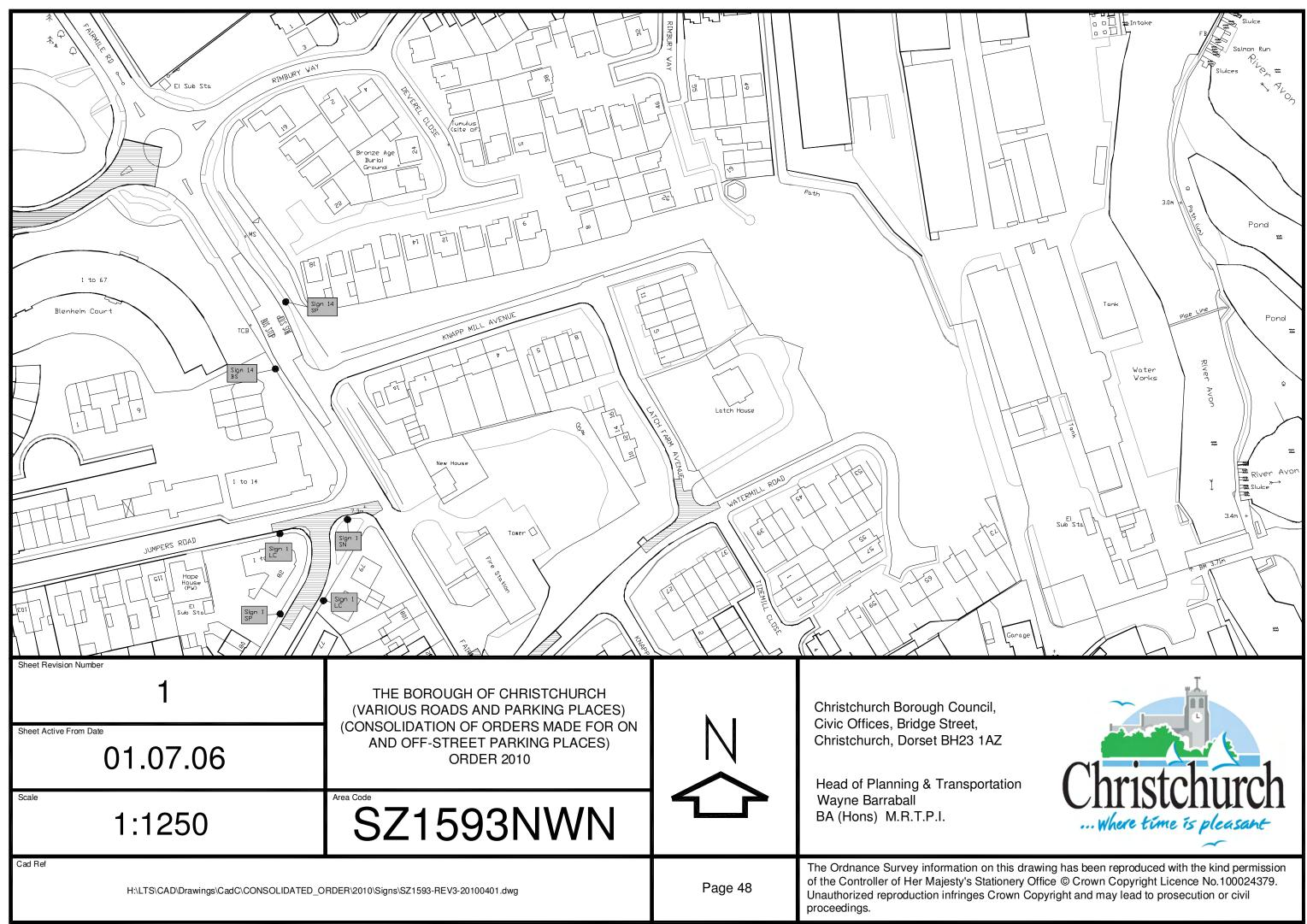


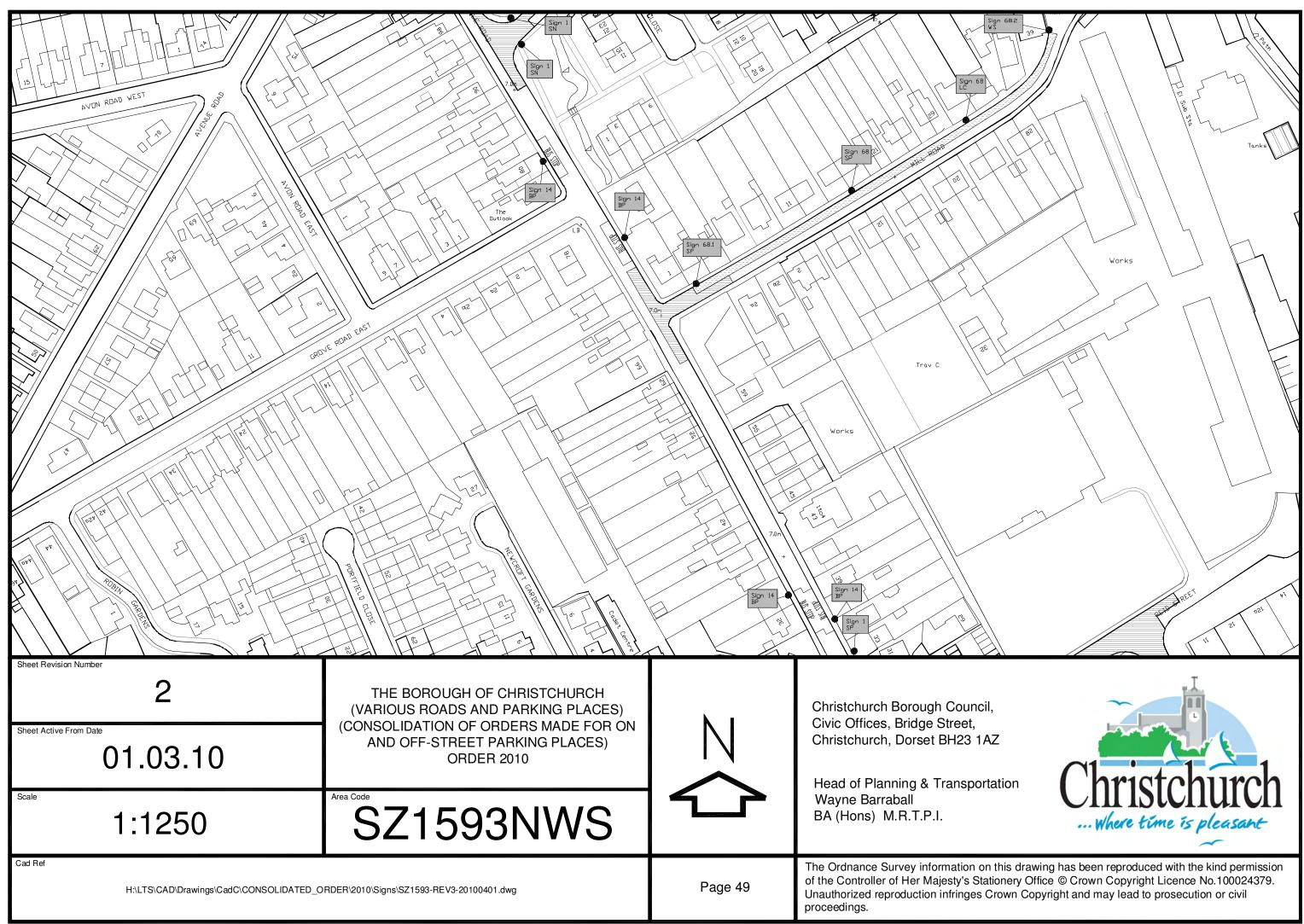


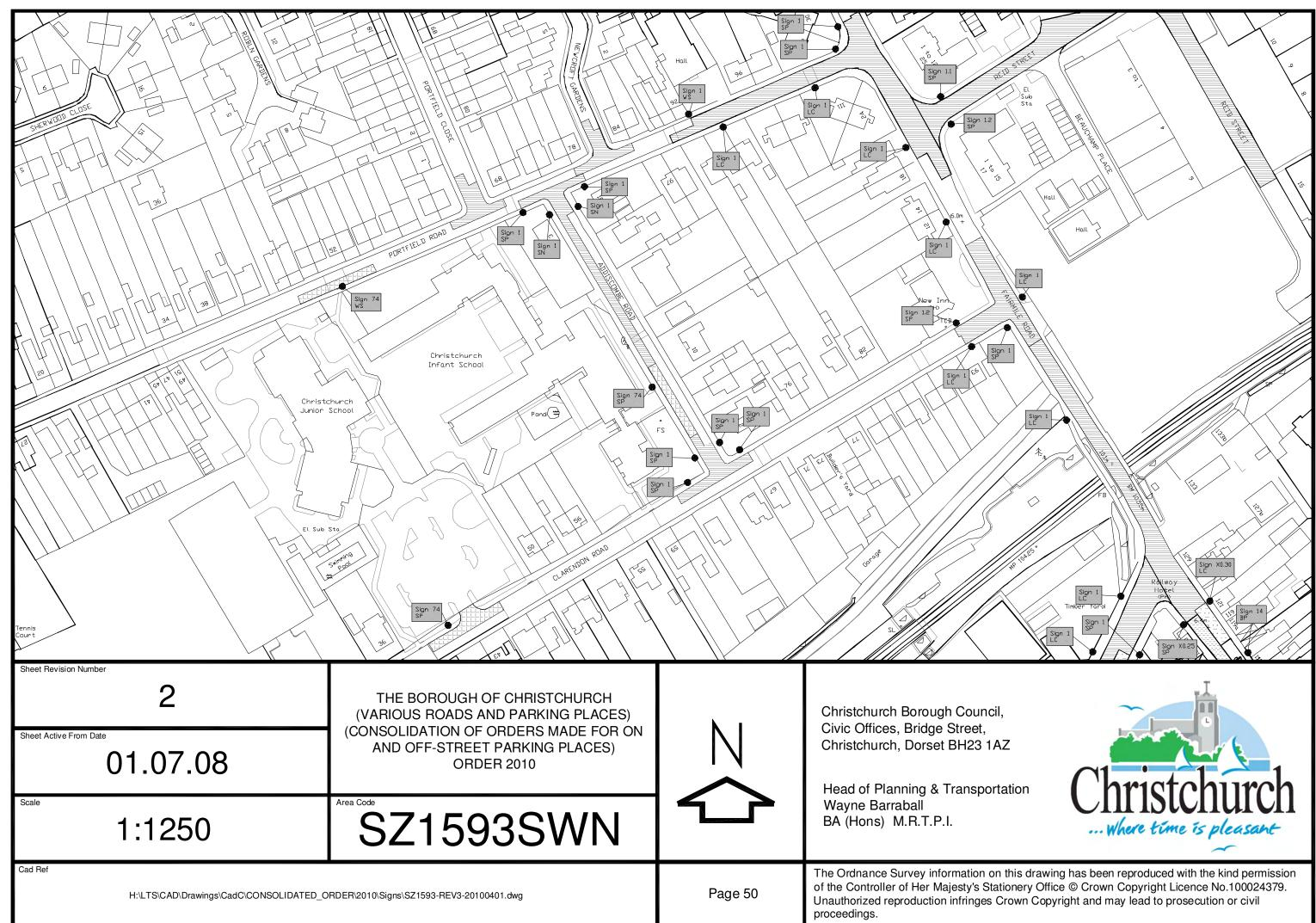


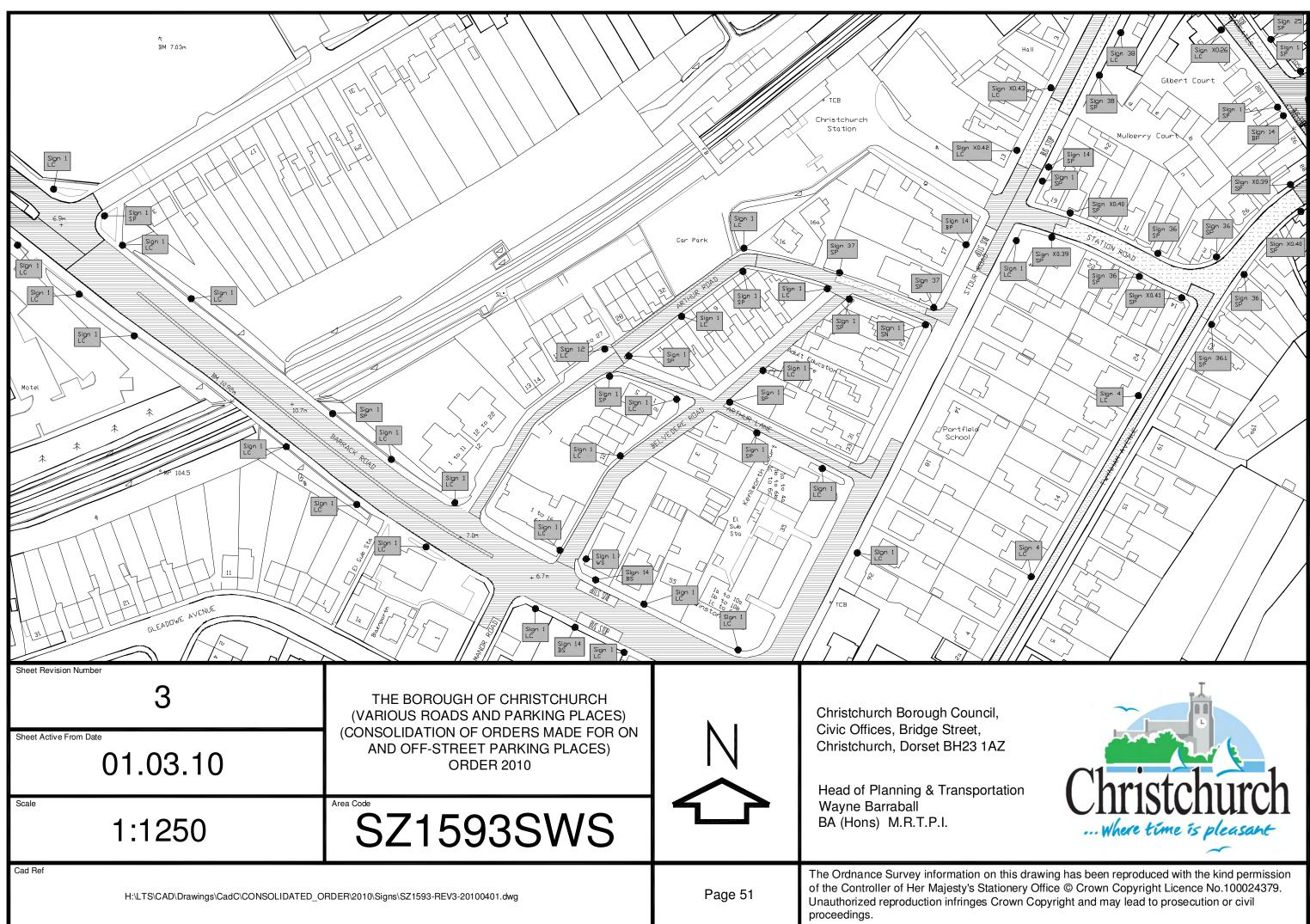


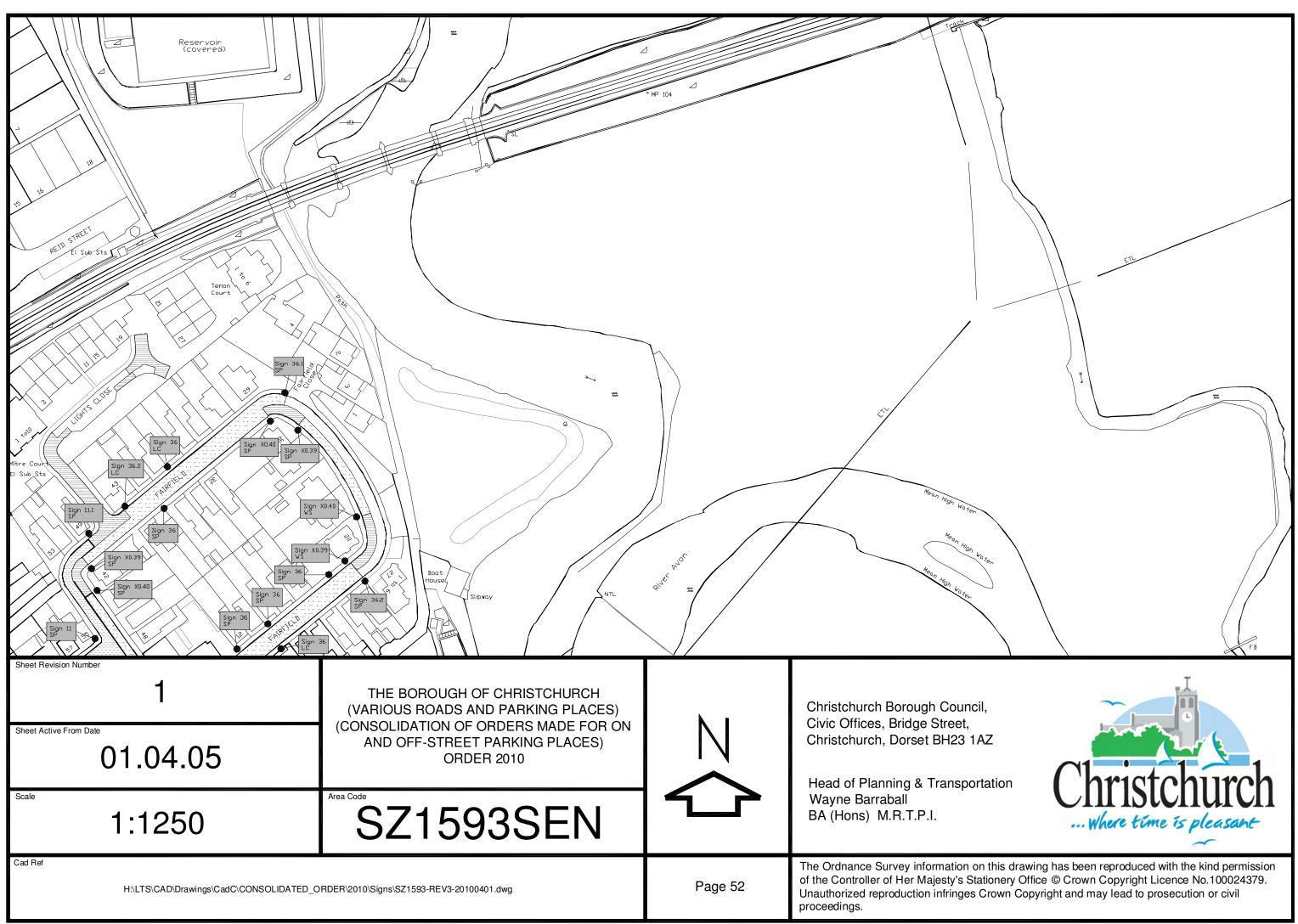


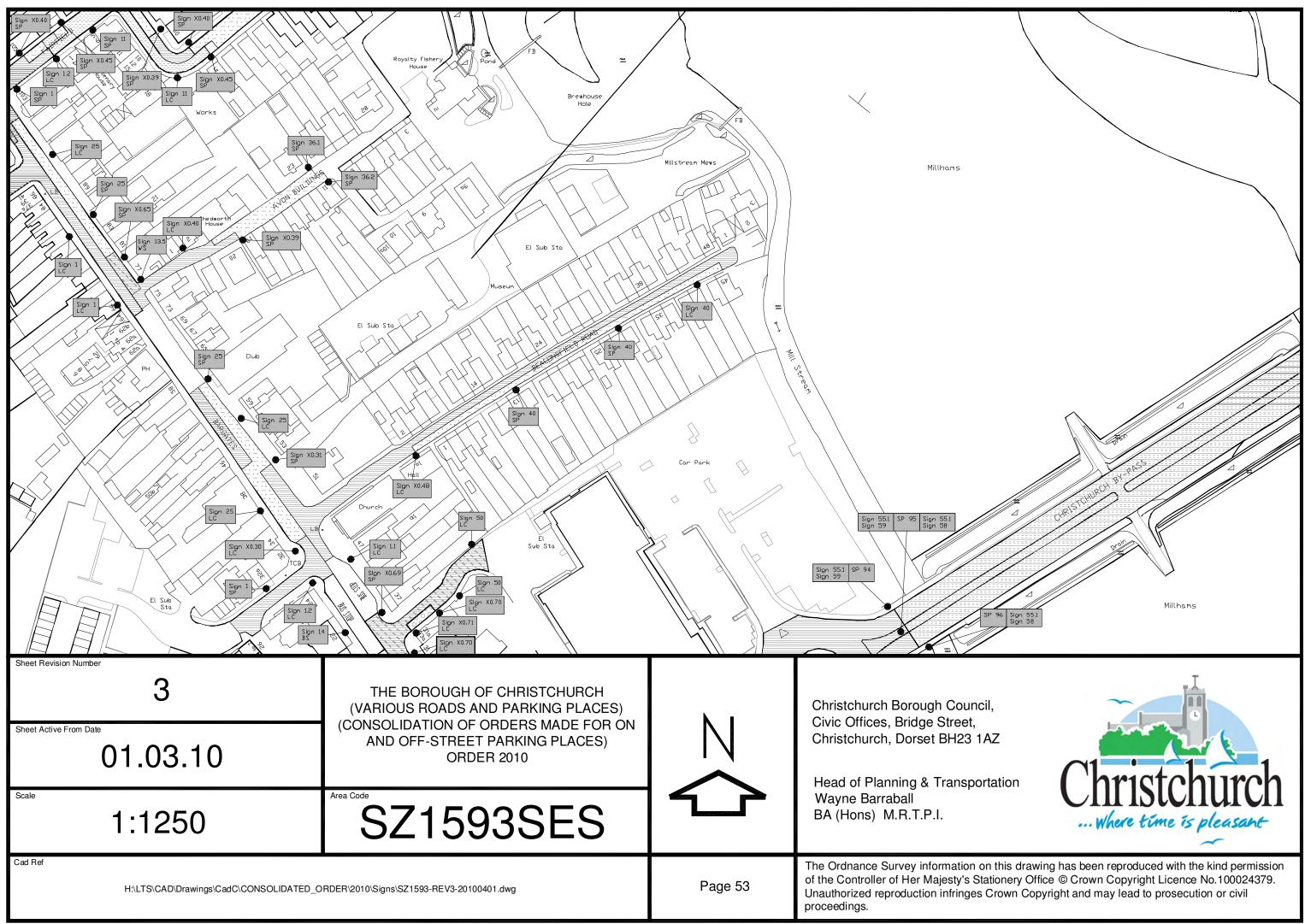


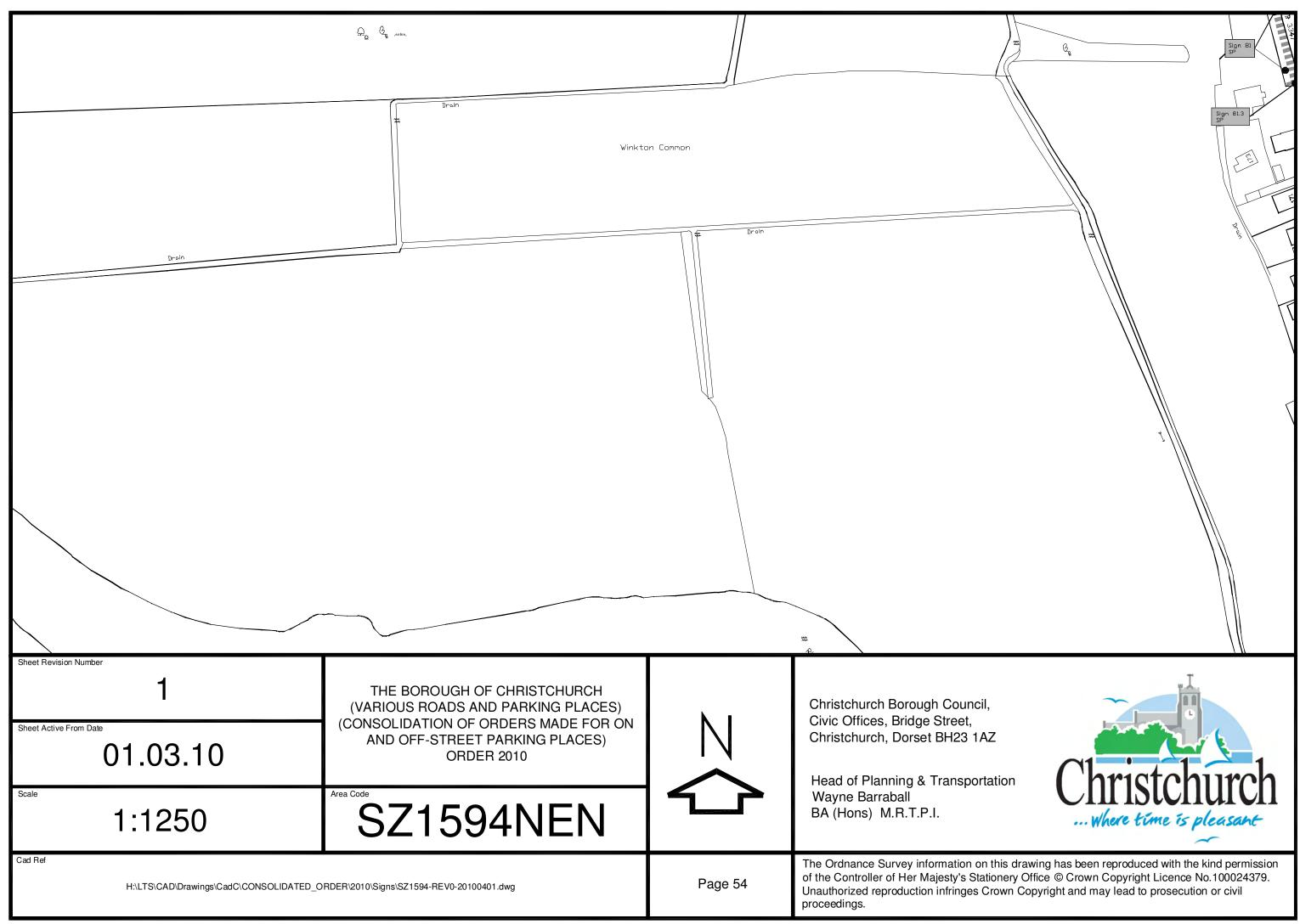


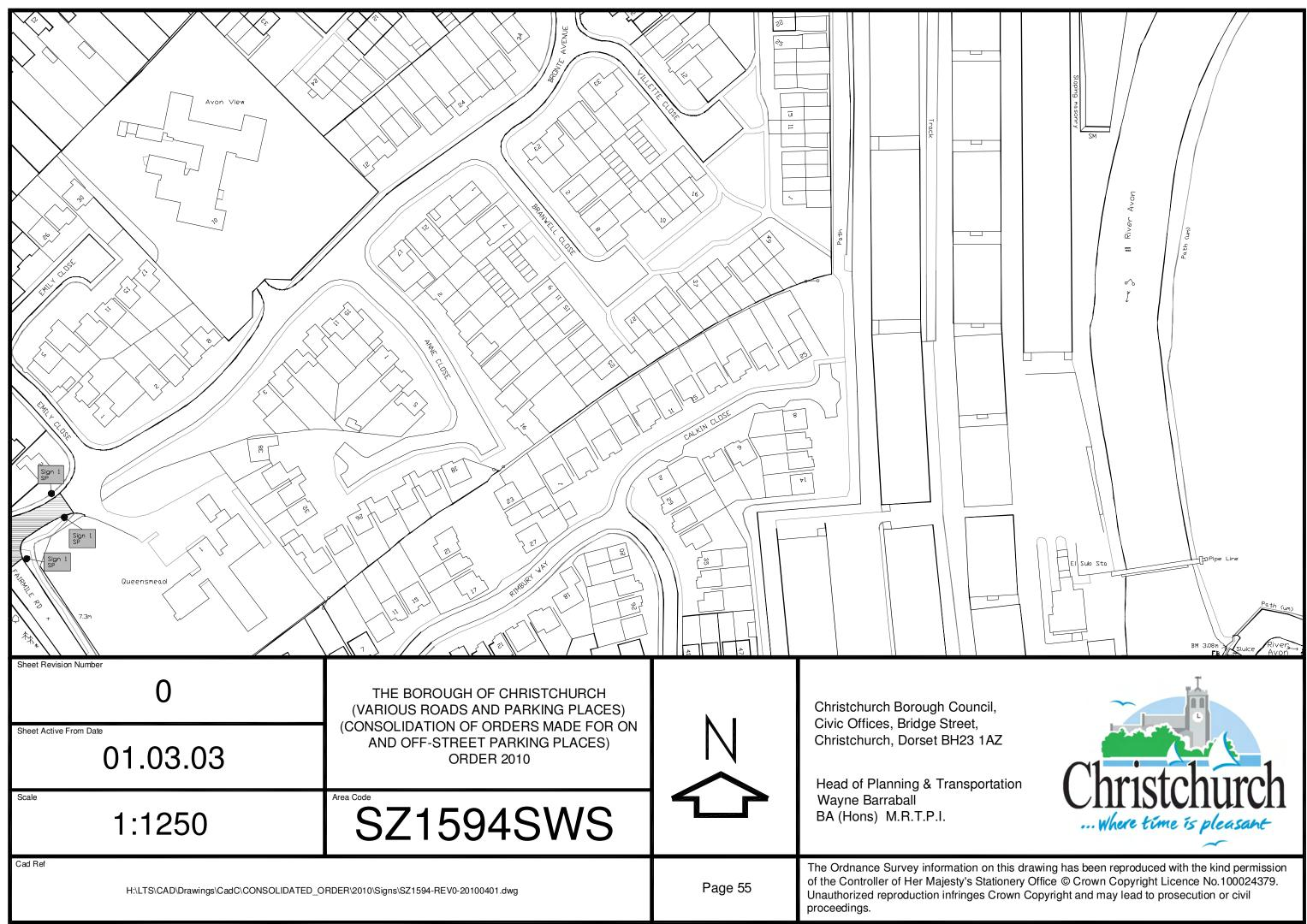


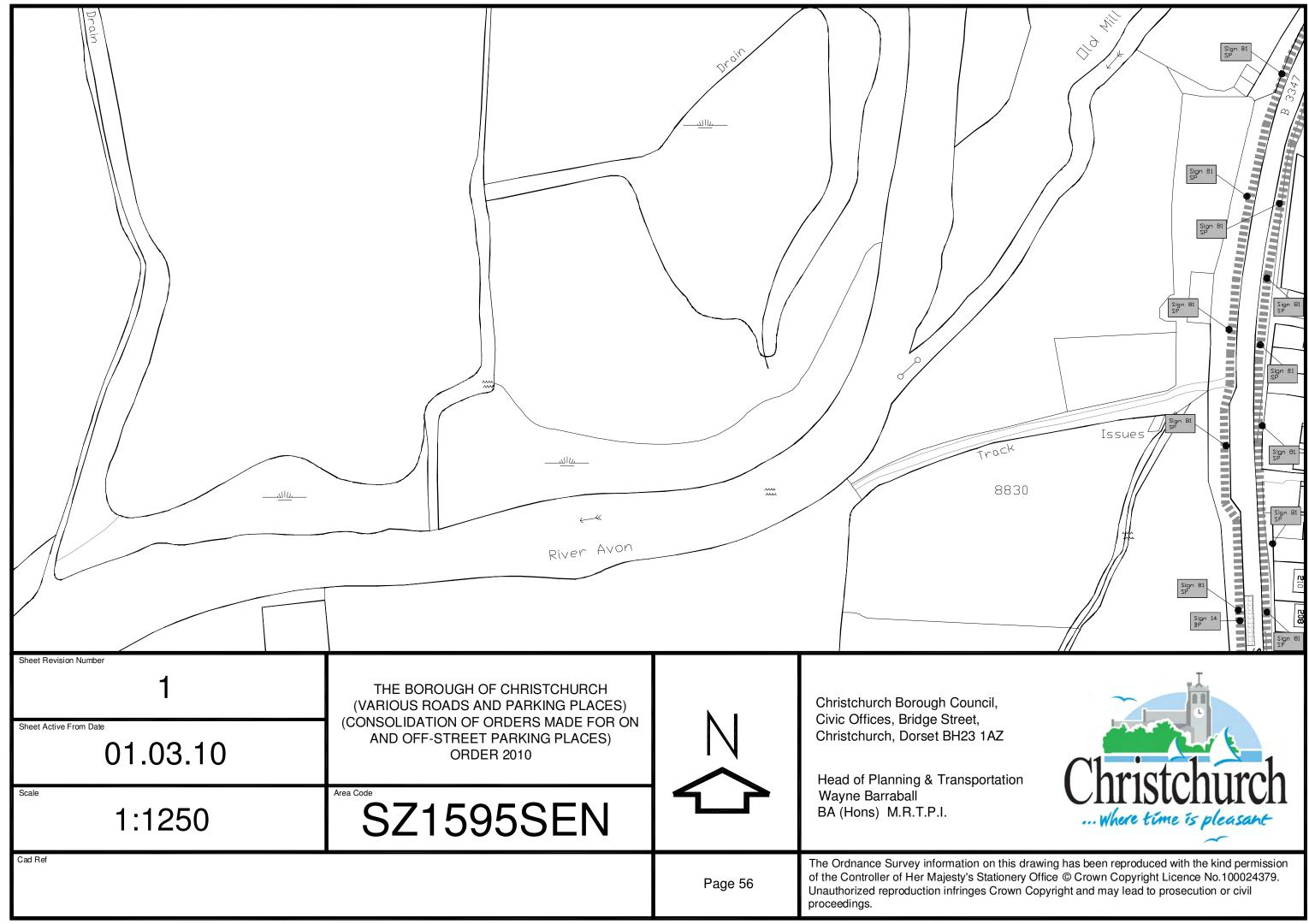


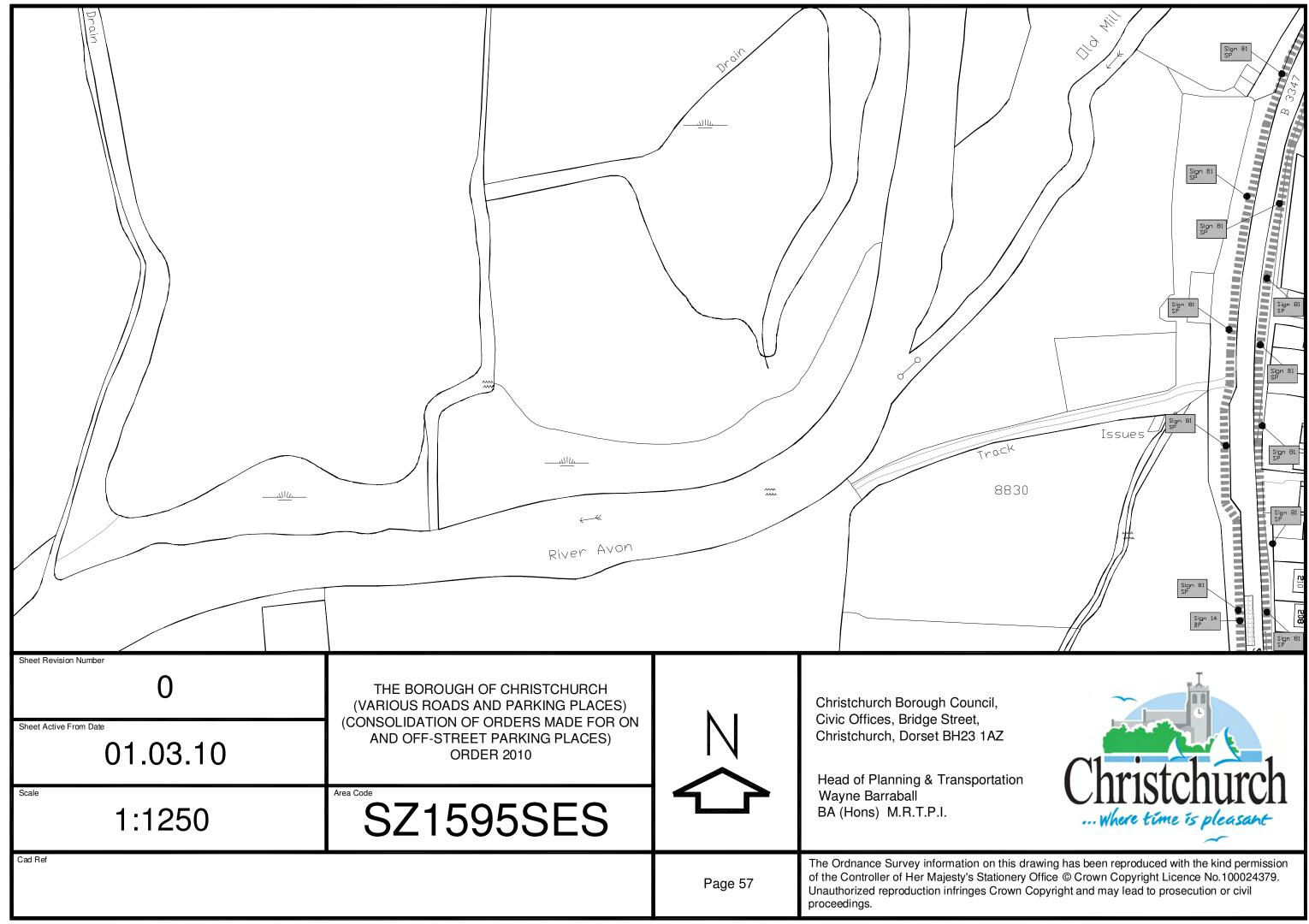


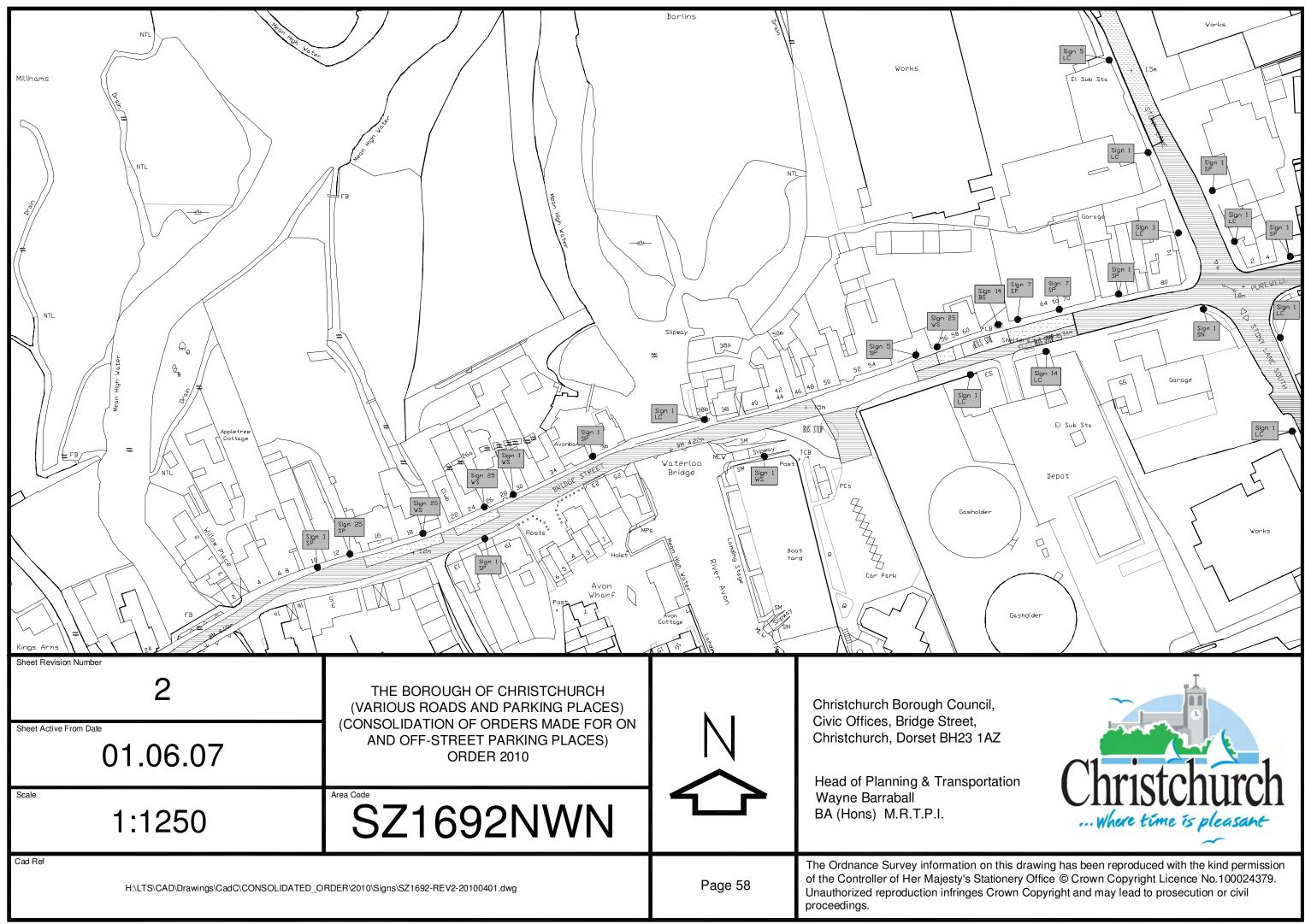


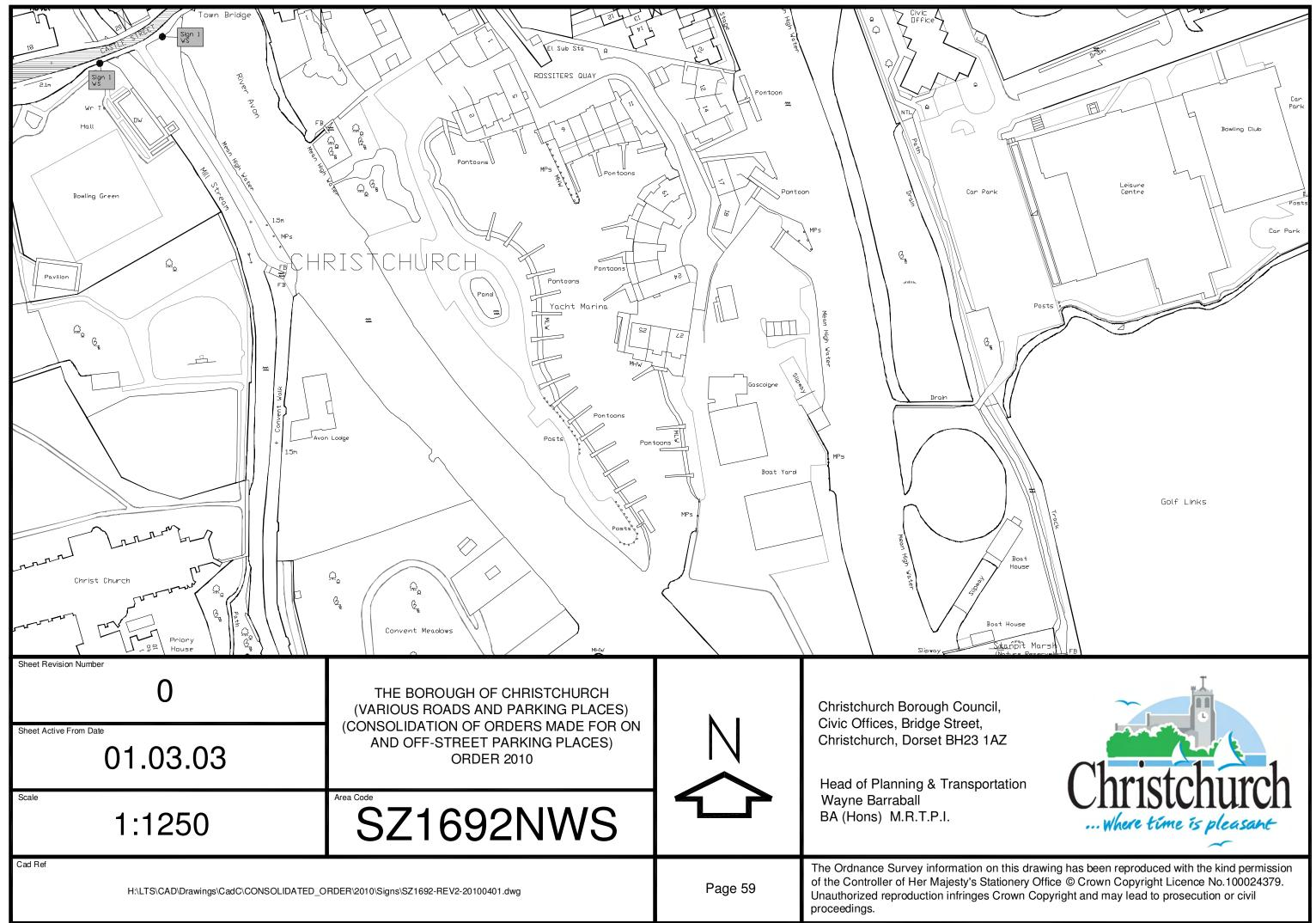


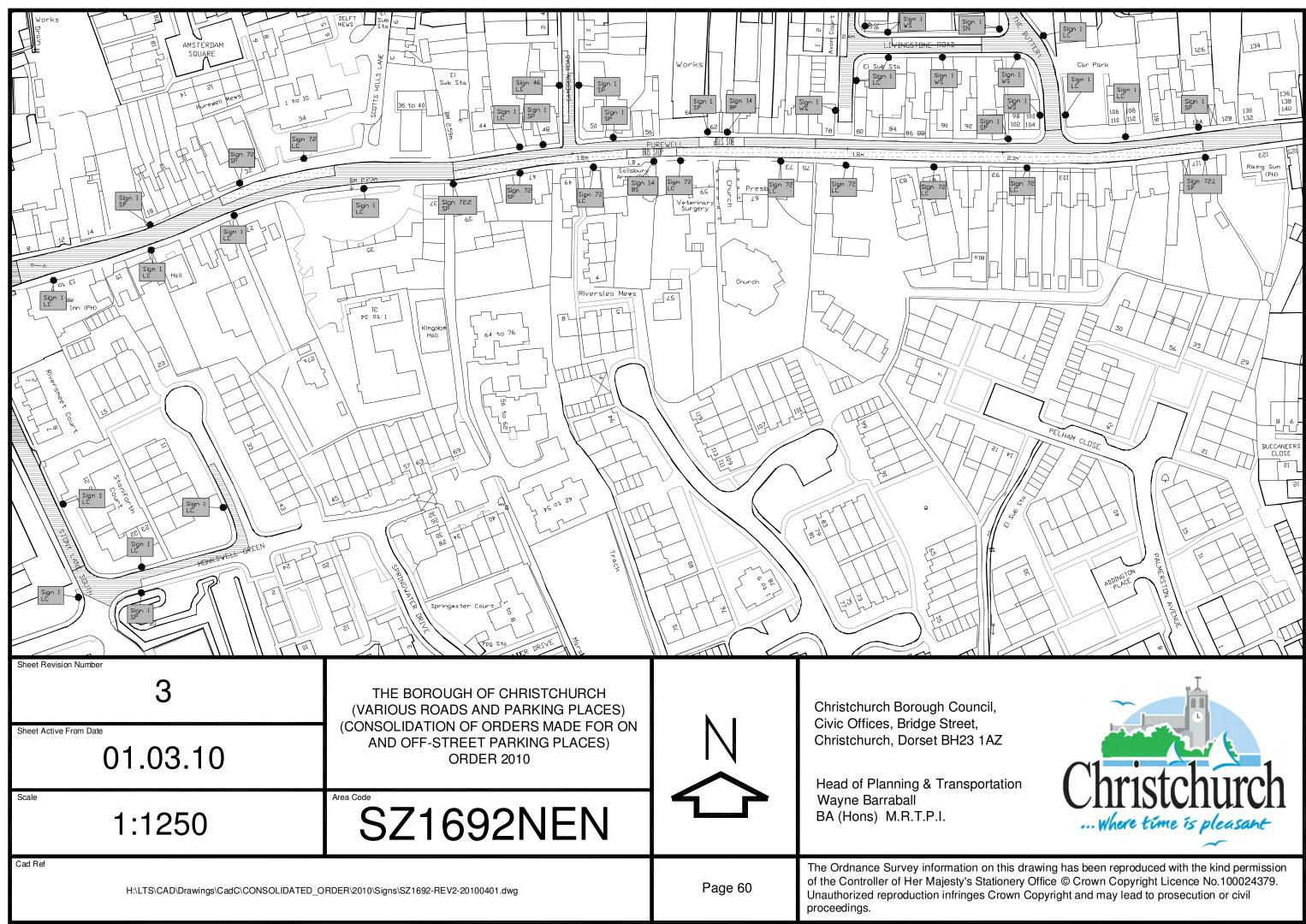


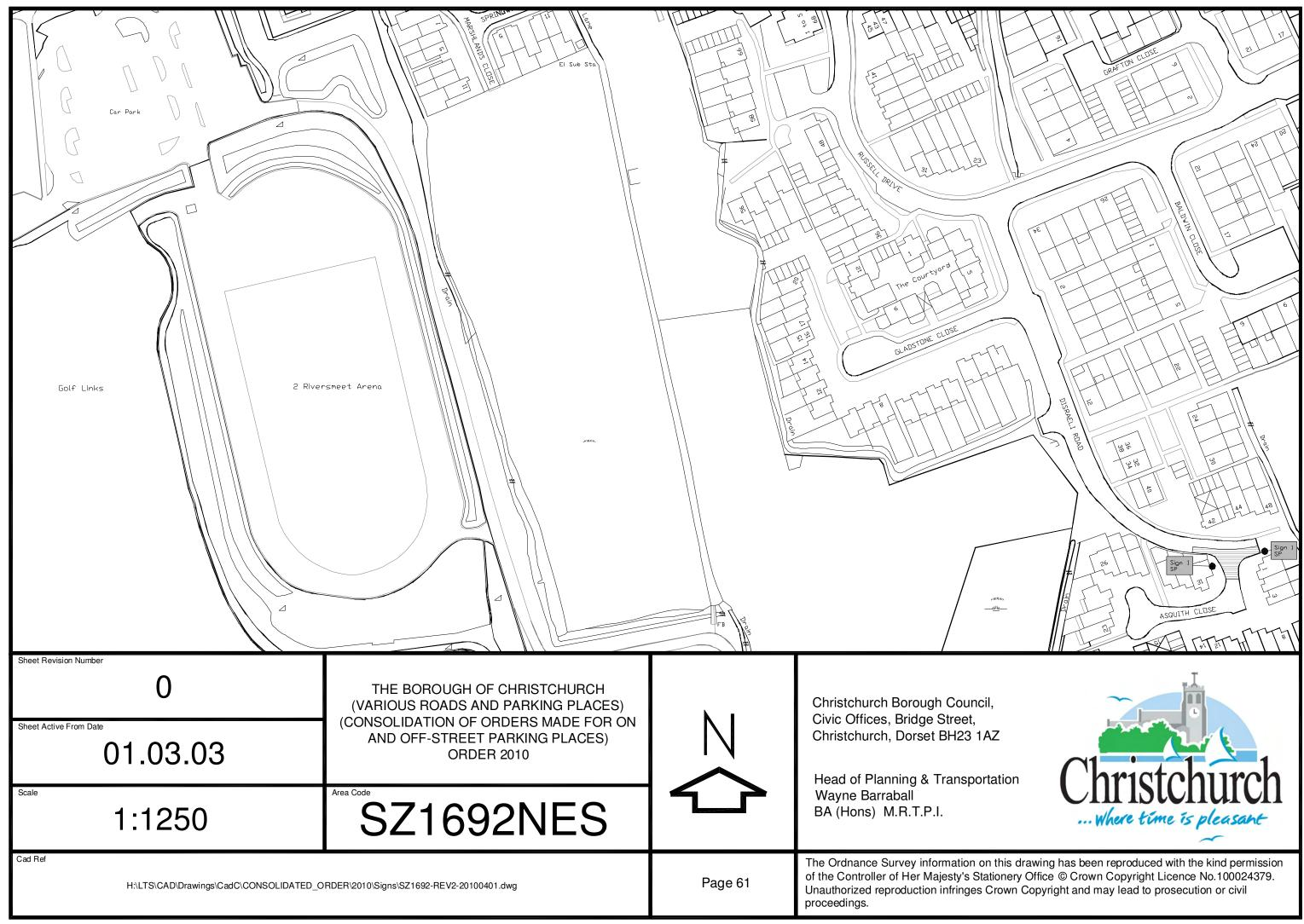


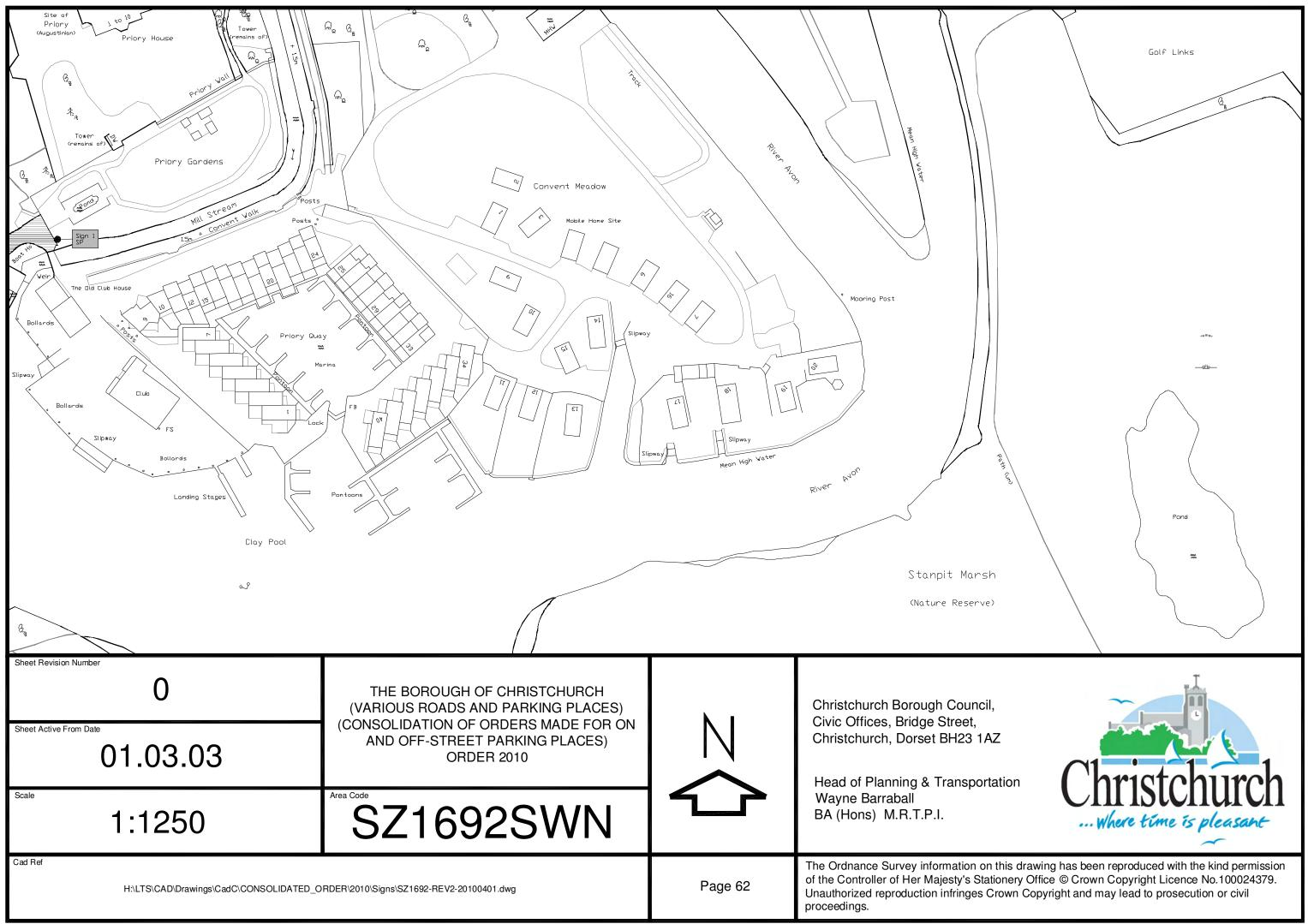




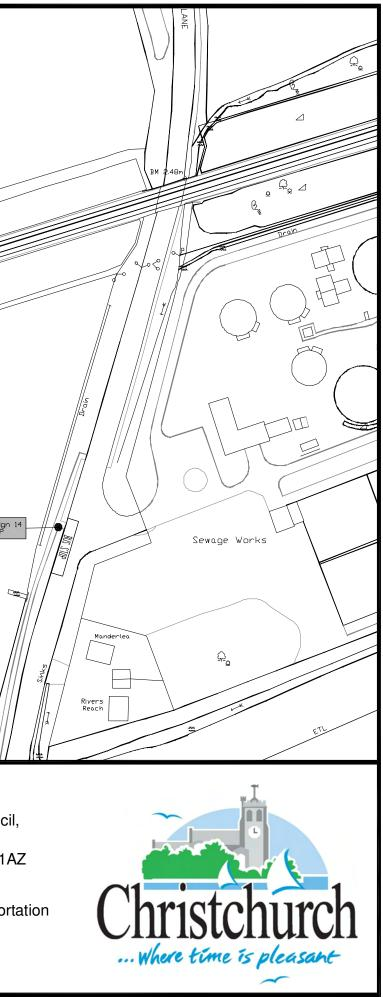




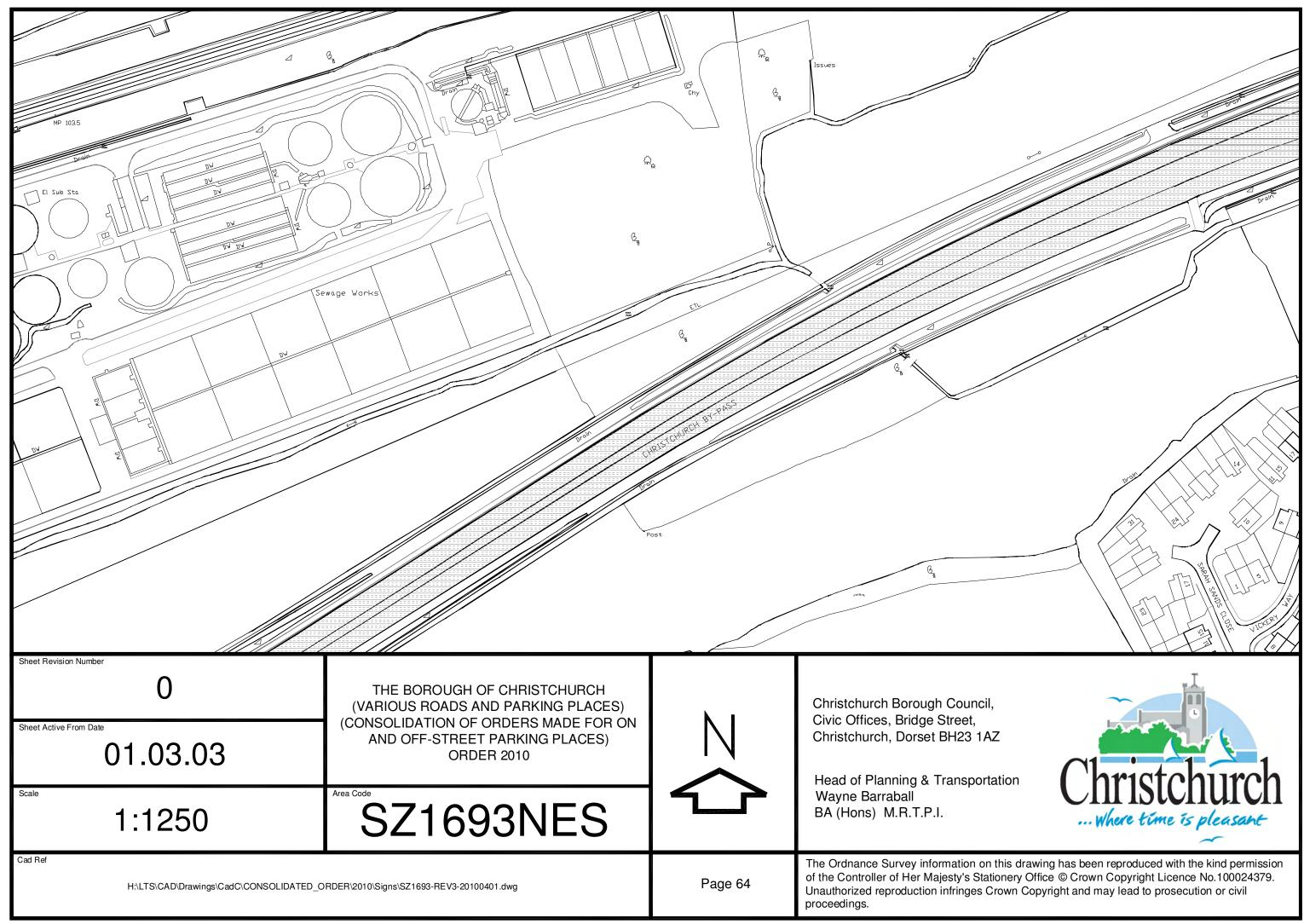


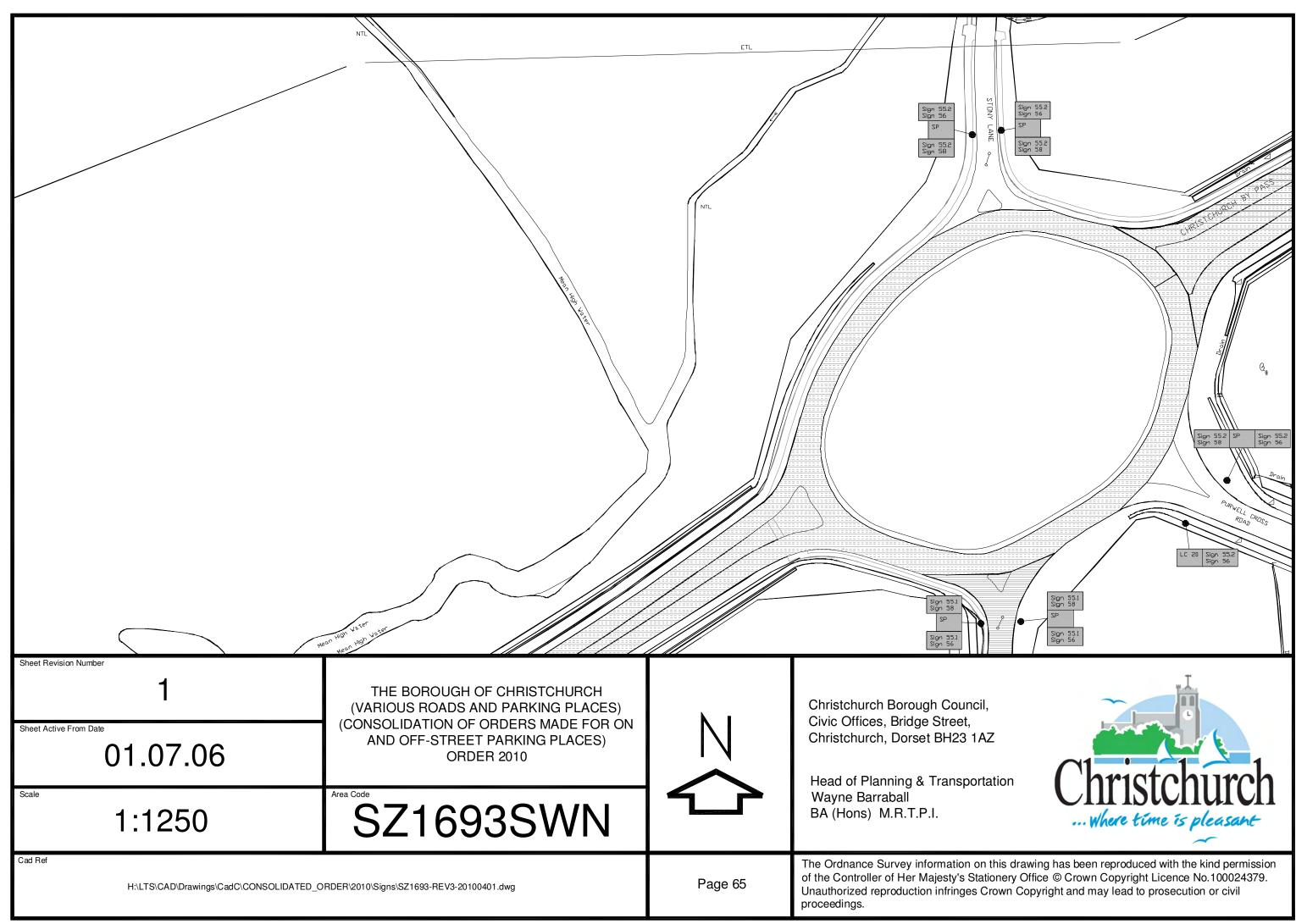


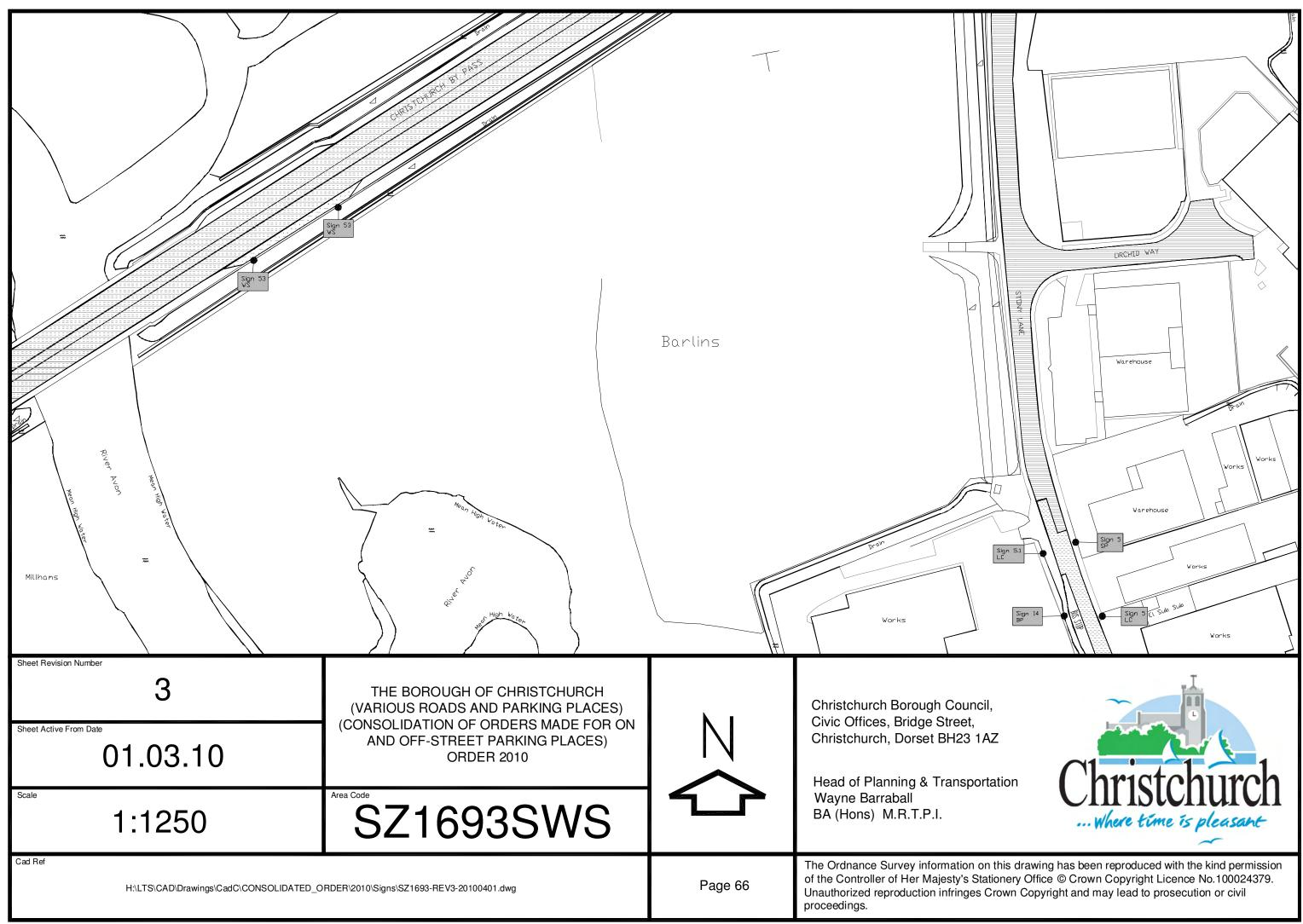
| Sheet Revision Number Sheet Active From Date | THE BOROUGH OF CHRISTCHURCH (VARIOUS ROADS AND PARKING PLACES) (CONSOLIDATION OF ORDERS MADE FOR ON | NI | Christchurch Borough Cound Civic Offices, Bridge Street, |
|---|---|---------|--|
| 01.03.10 | AND OFF-STREET PARKING PLACES) ORDER 2010 | | Christchurch, Dorset BH23 1 Head of Planning & Transpo |
| ^{Scale} 1:1250 | Area Code SZ1693NWS | | Wayne Barraball BA (Hons) M.R.T.P.I. |
| Cad Ref H:\LTS\CAD\Drawings\CadC\CONSOLIDATED_(| DRDER\2010\Signs\SZ1693-REV3-20100401.dwg | Page 63 | The Ordnance Survey information of the Controller of Her Majesty's S Unauthorized reproduction infringes proceedings. |

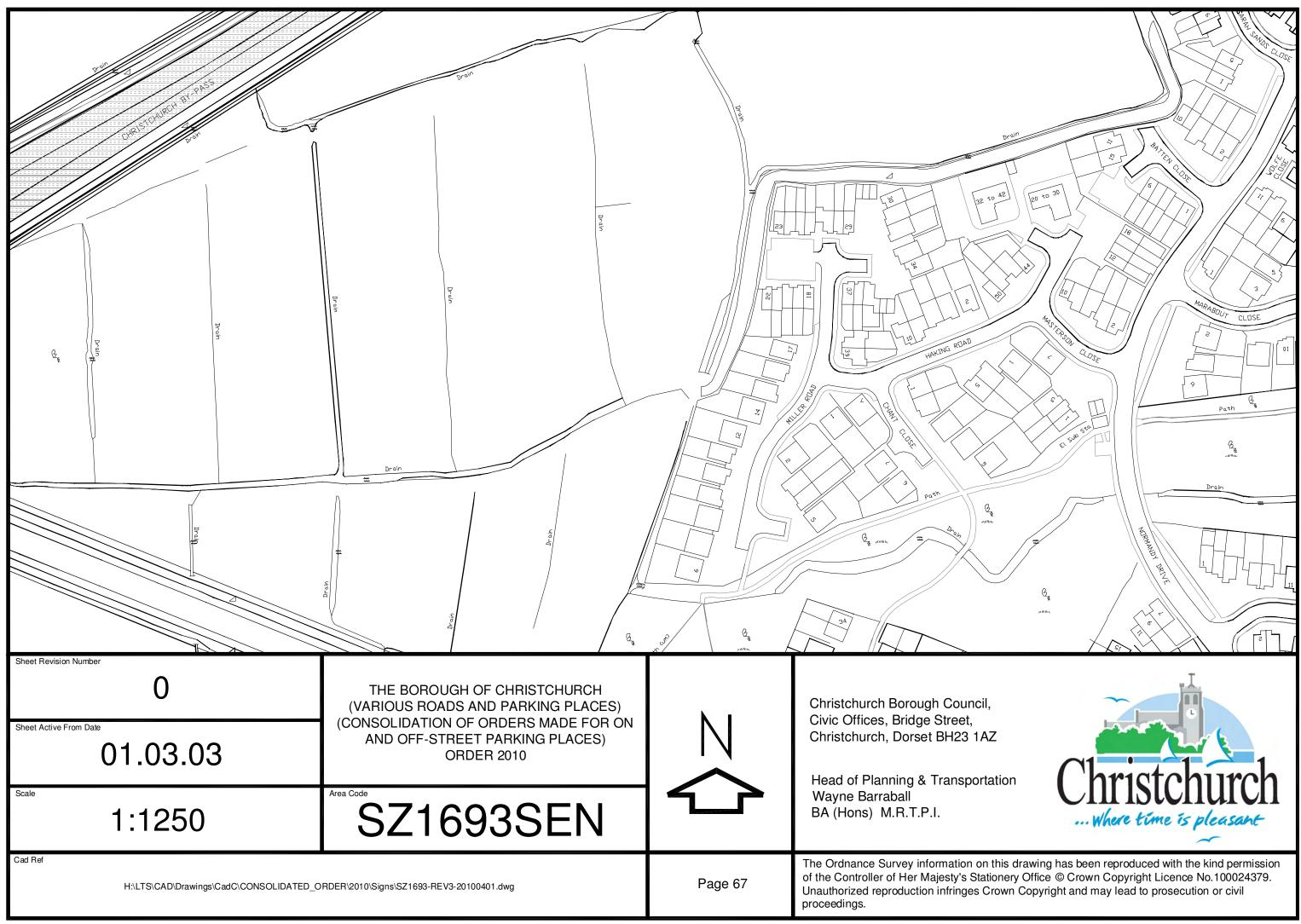


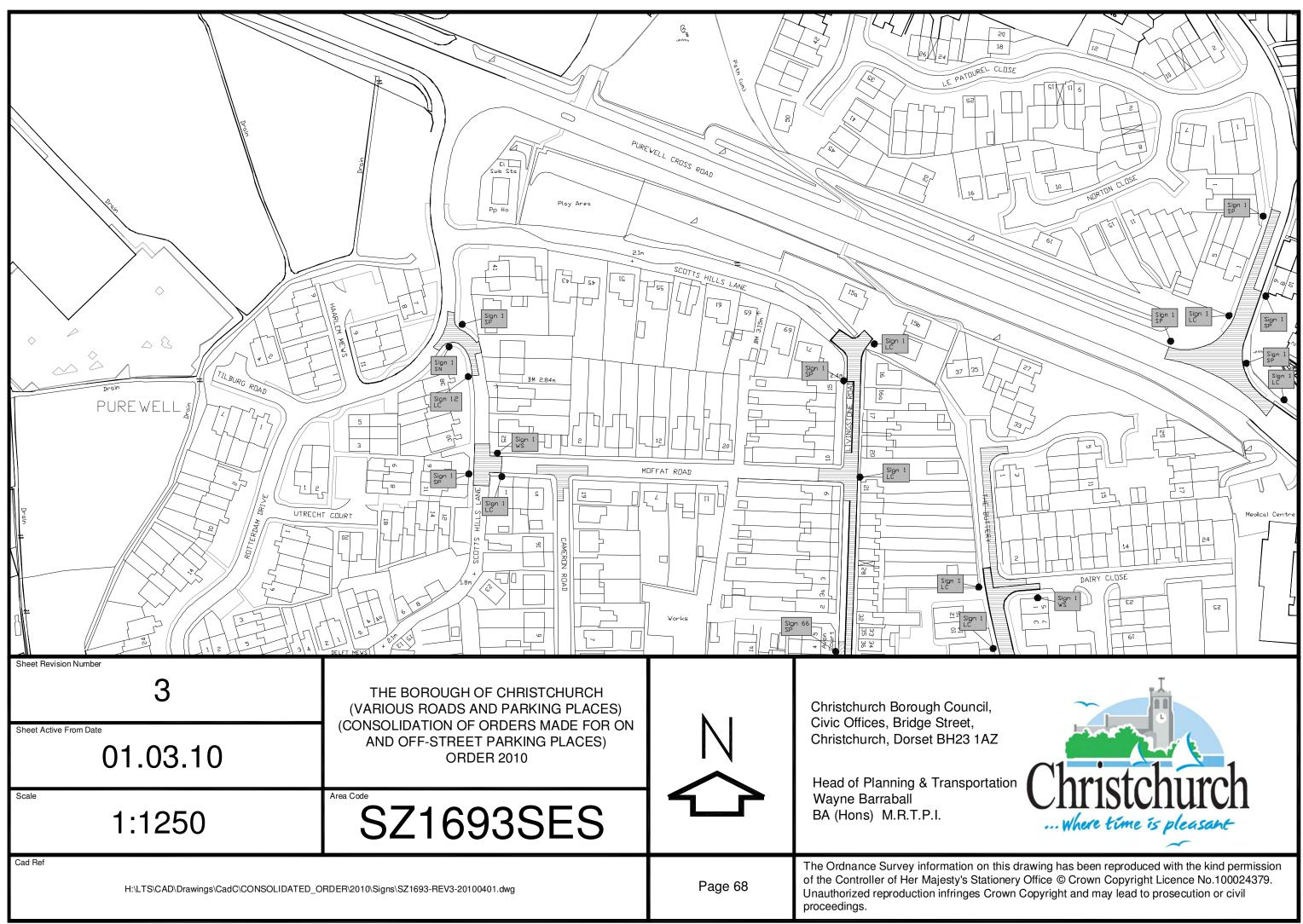
on this drawing has been reproduced with the kind permission Stationery Office © Crown Copyright Licence No.100024379. s Crown Copyright and may lead to prosecution or civil

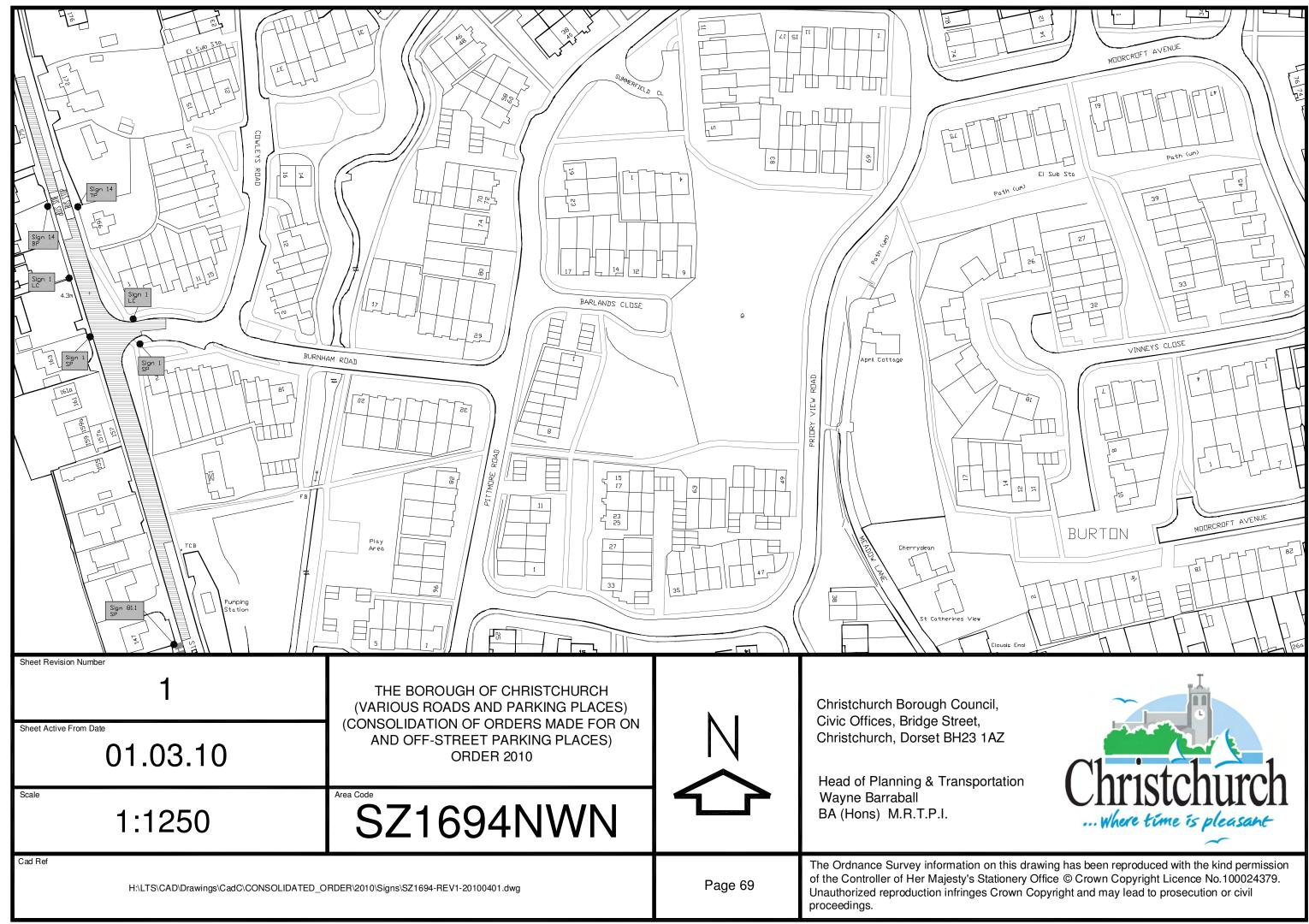


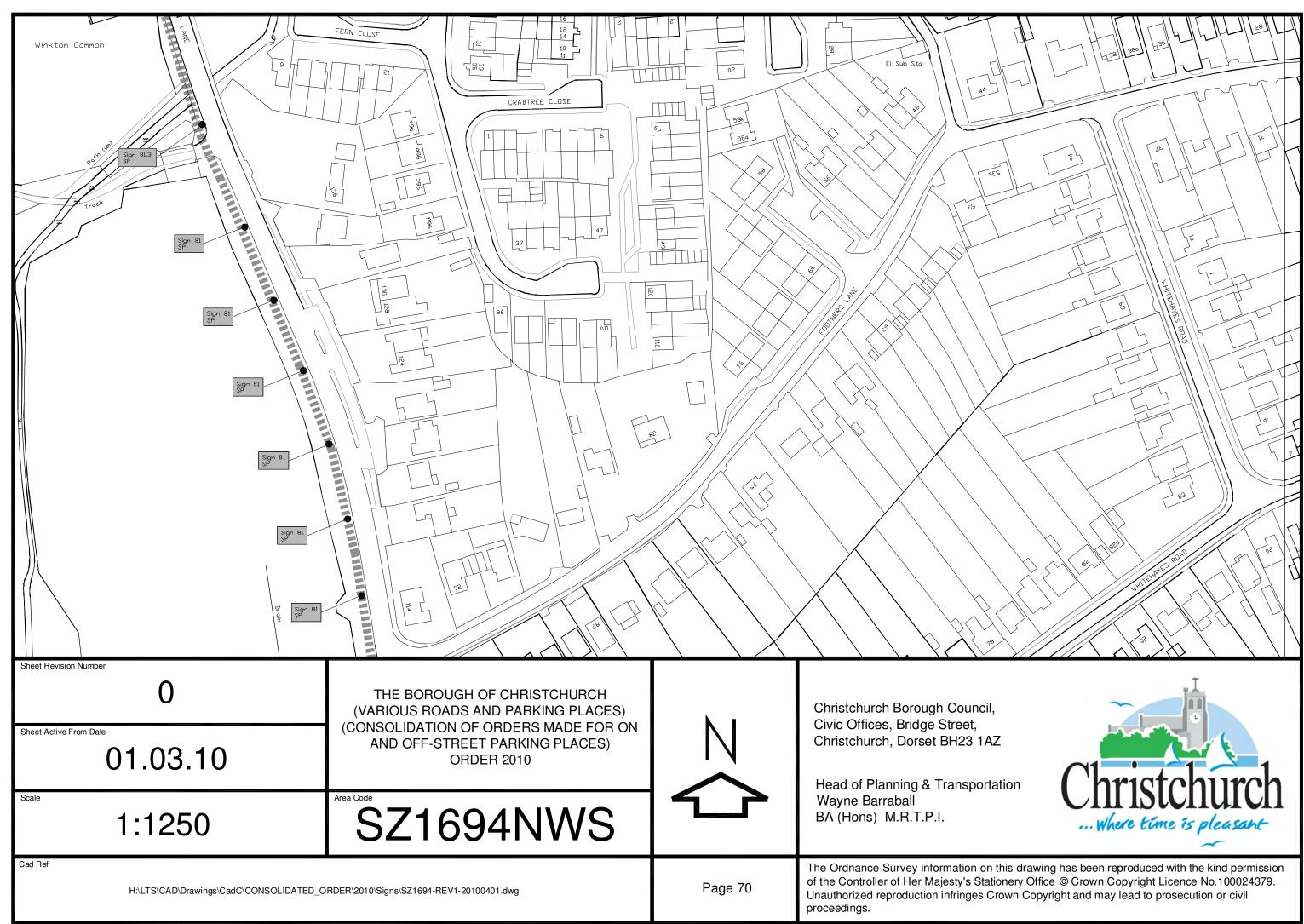


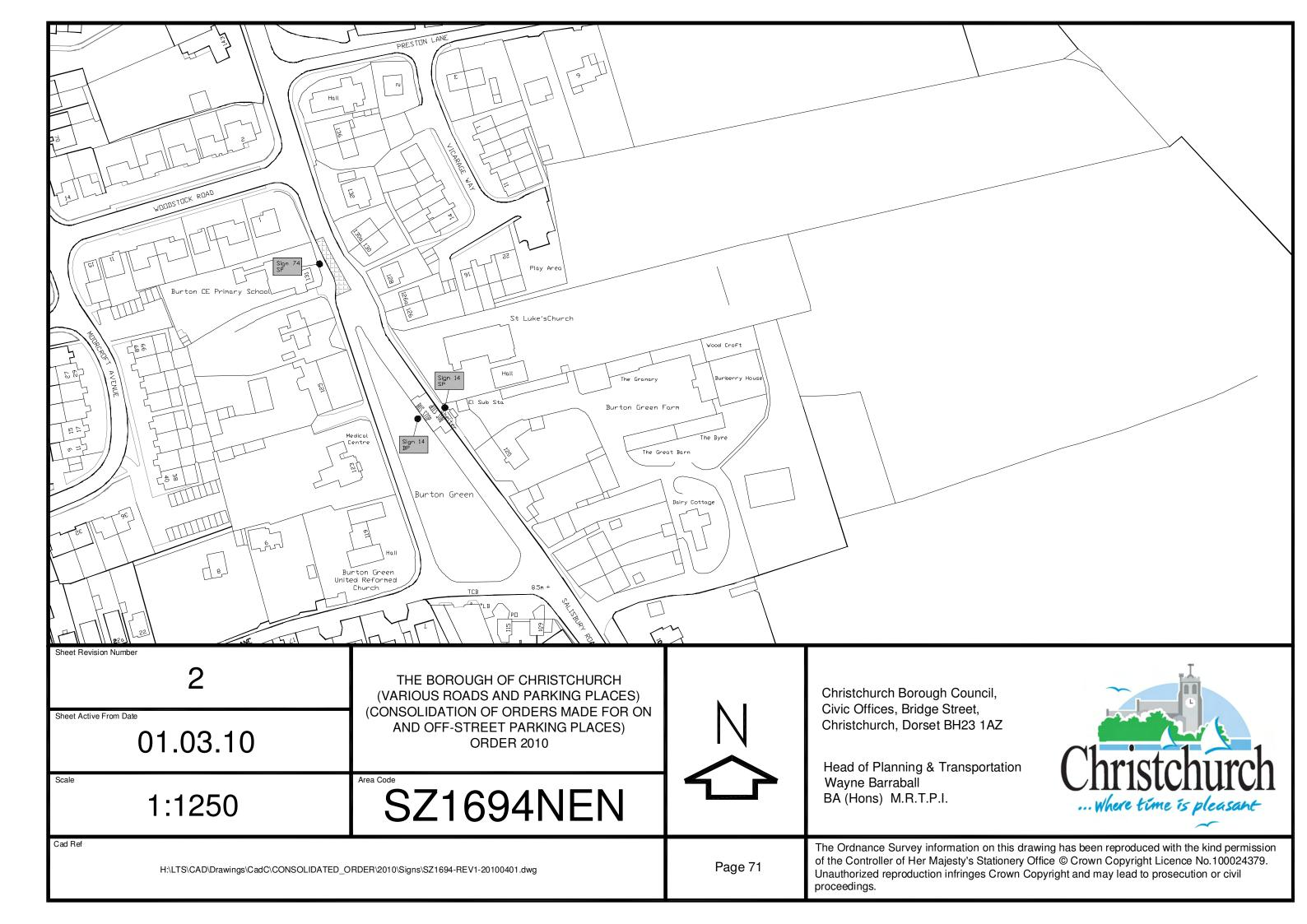


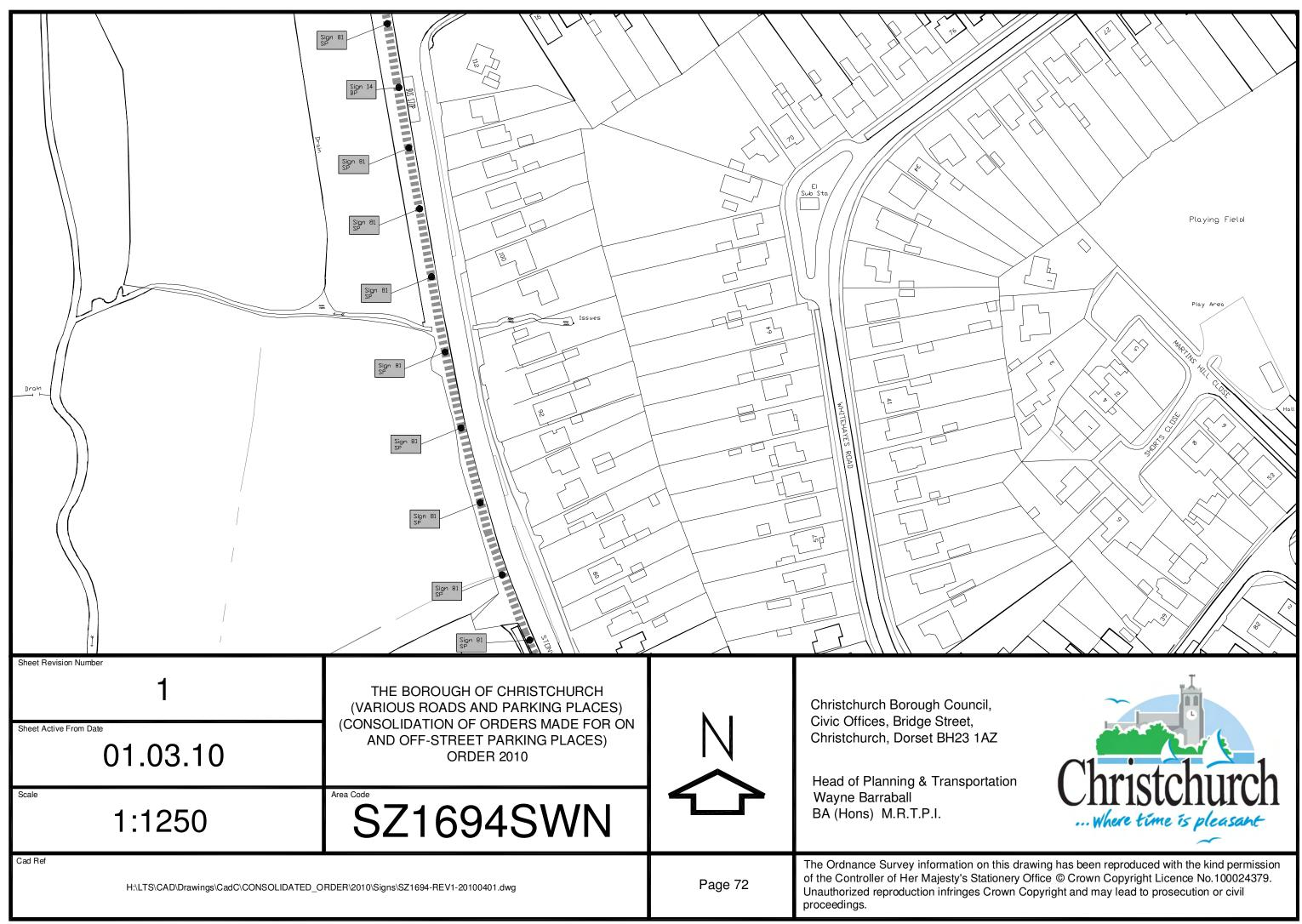


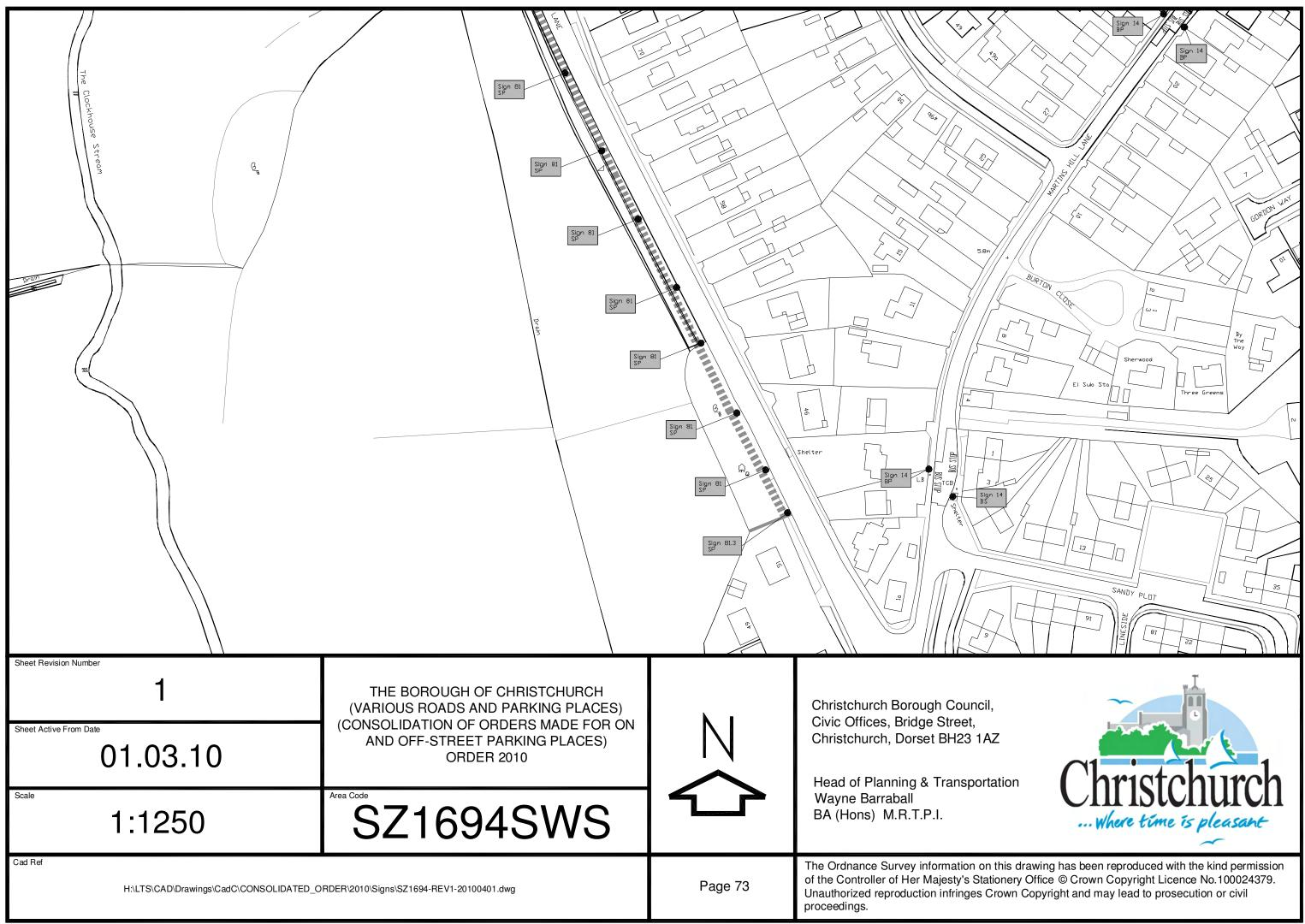


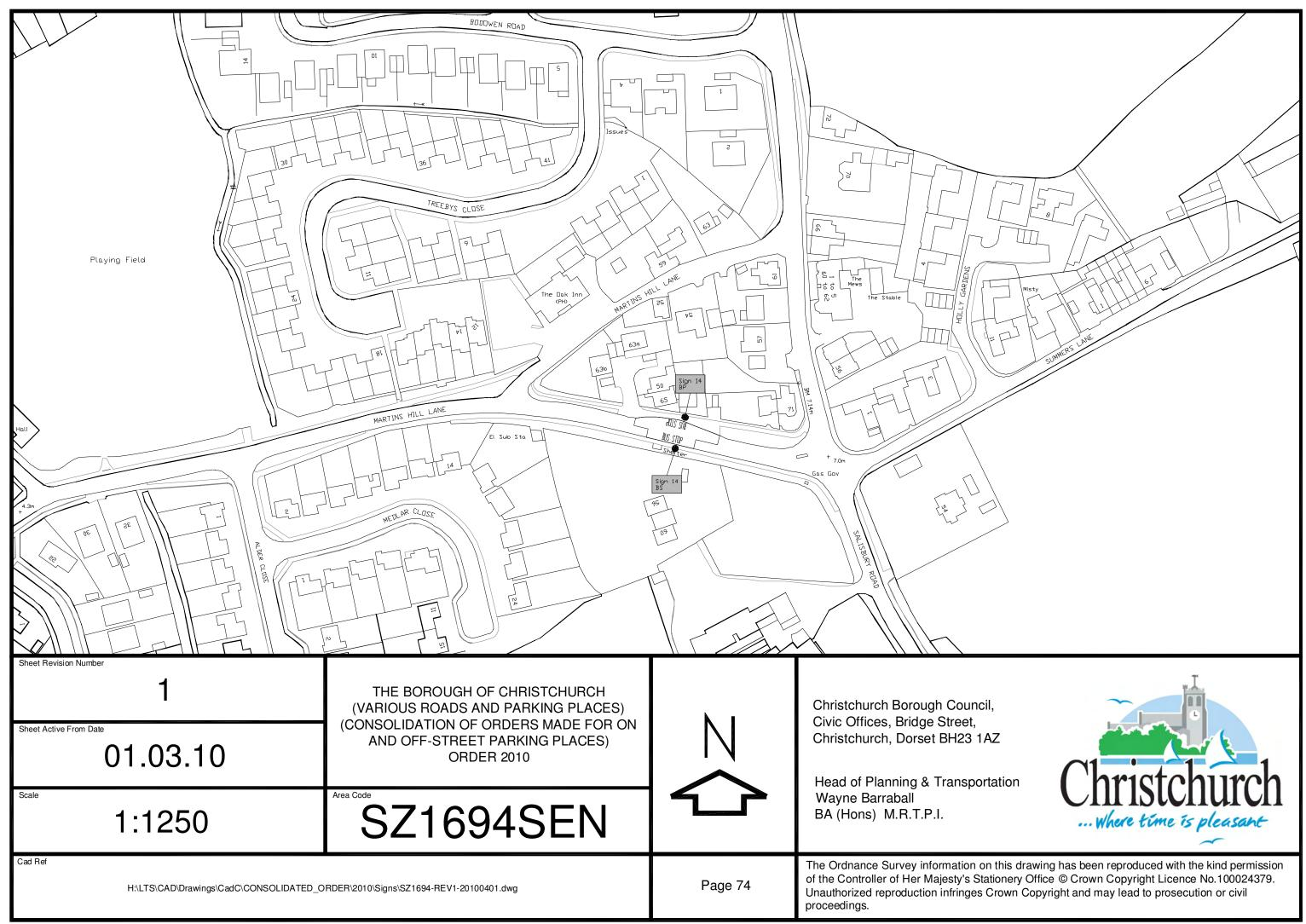


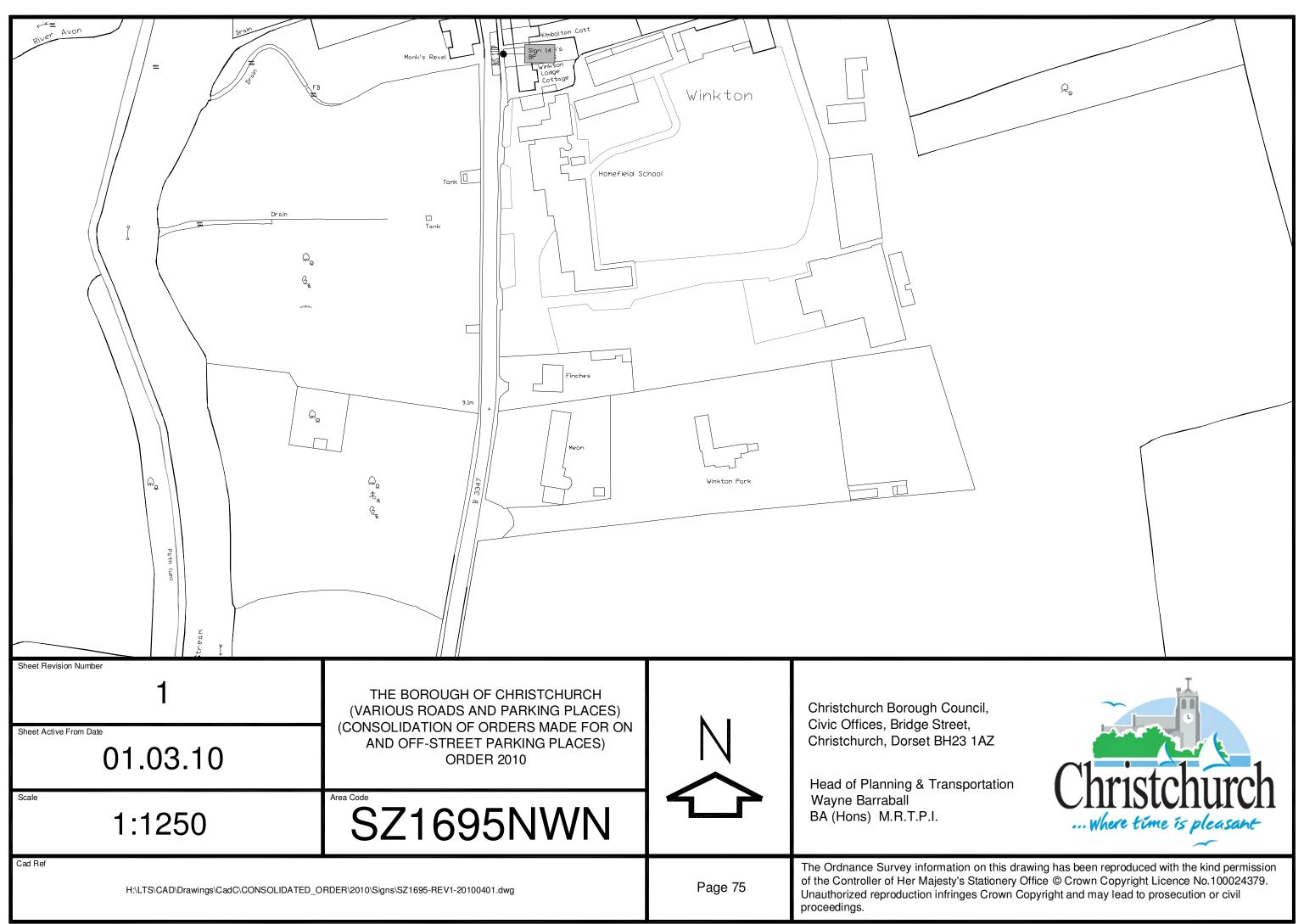


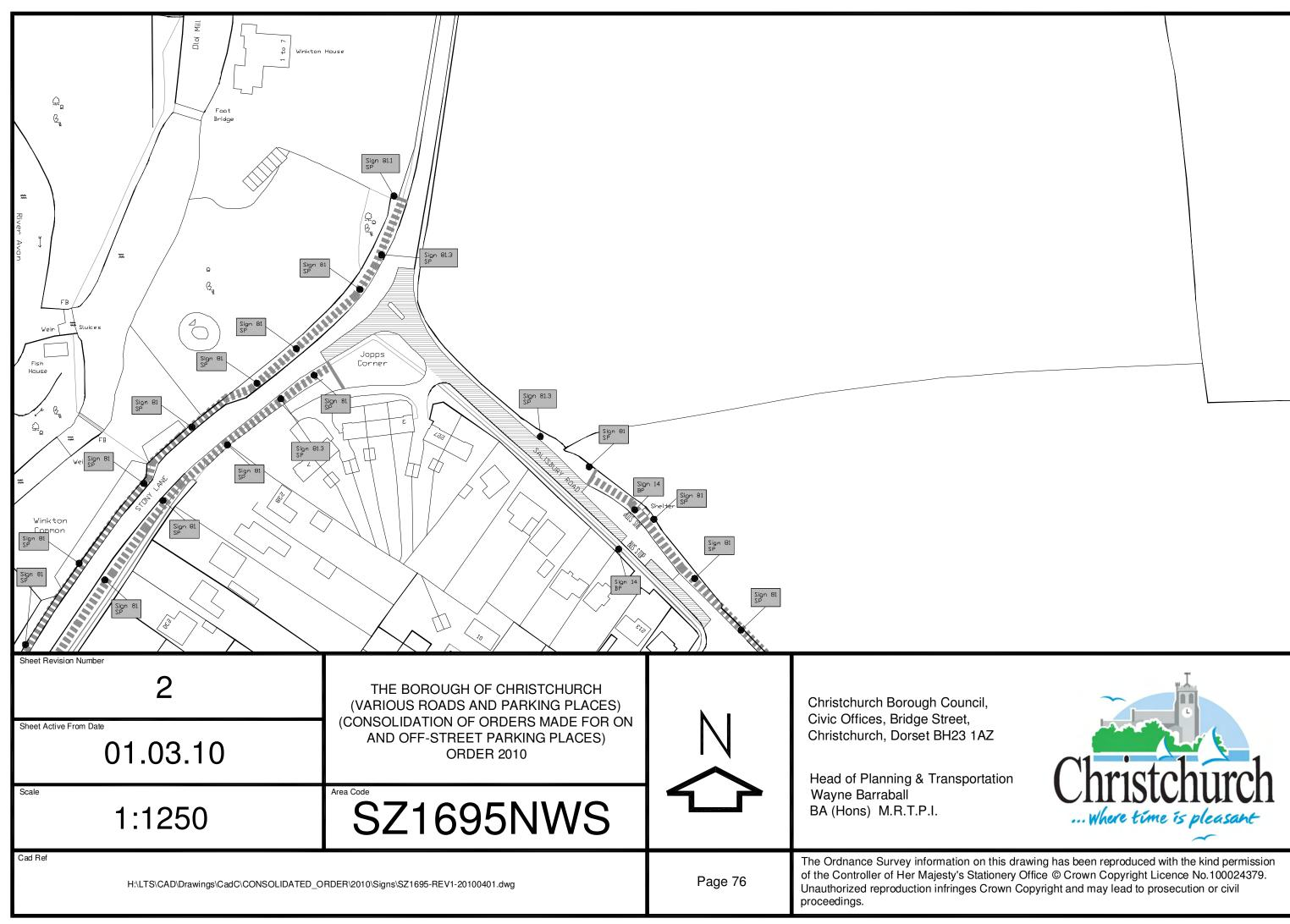


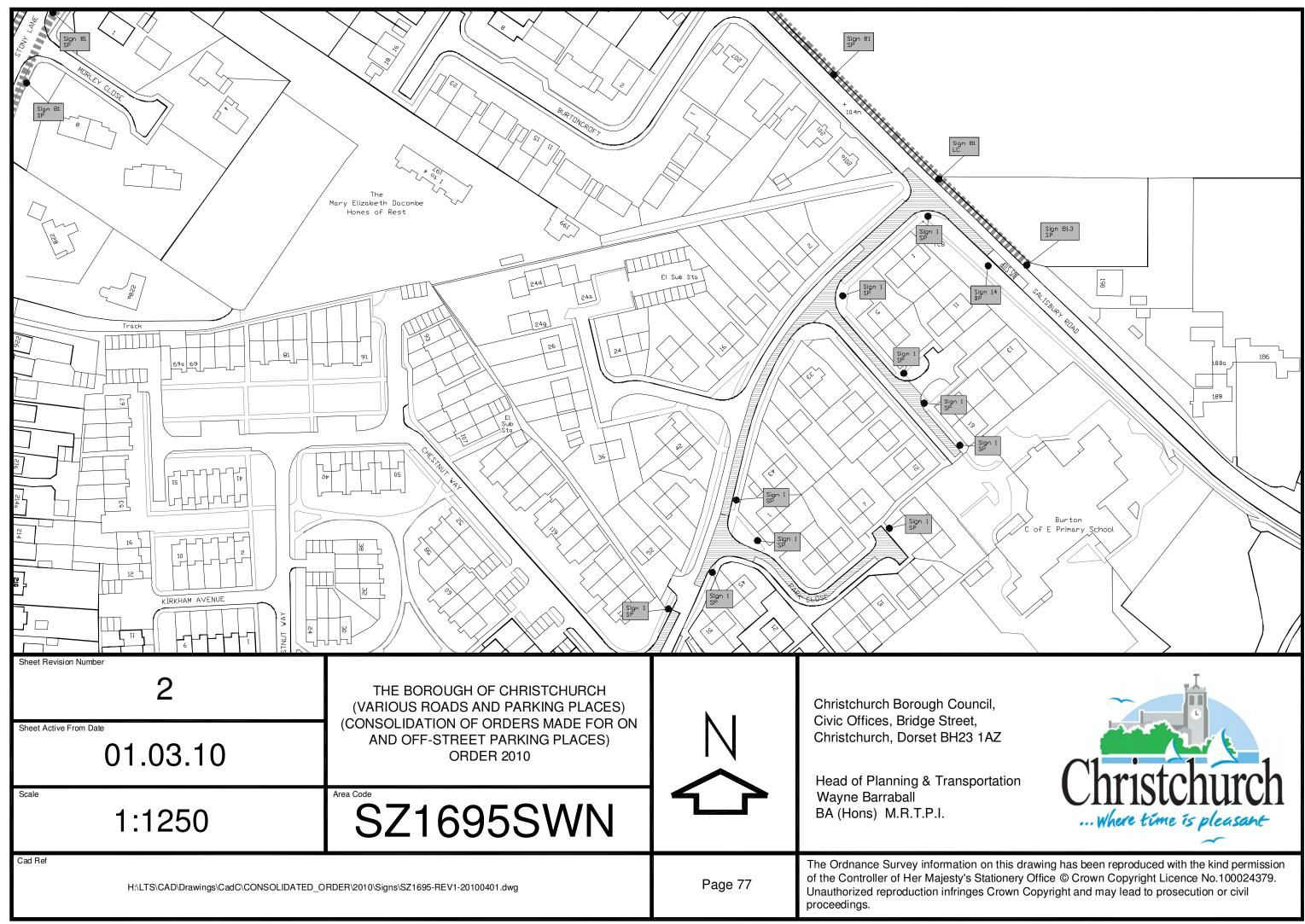


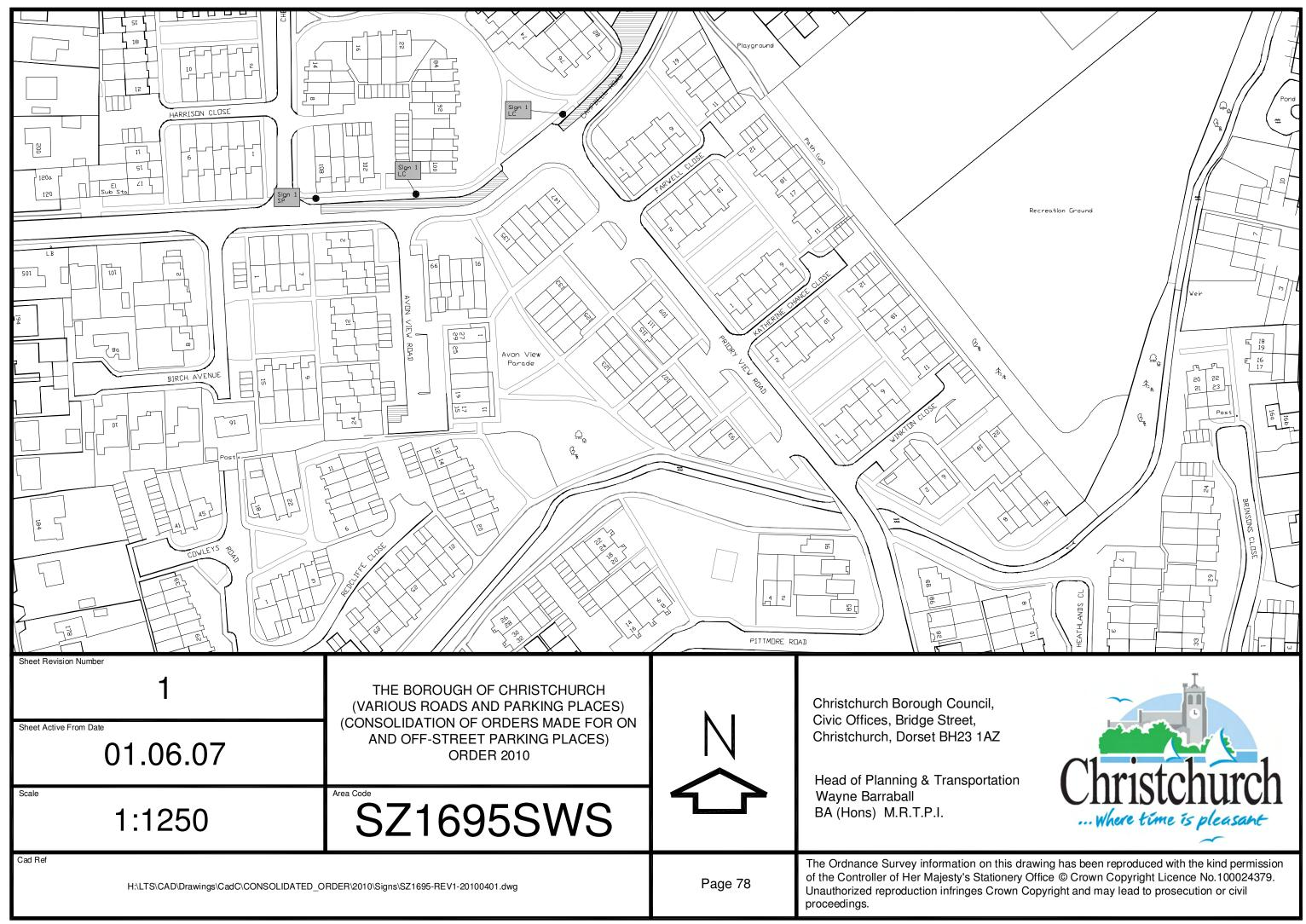


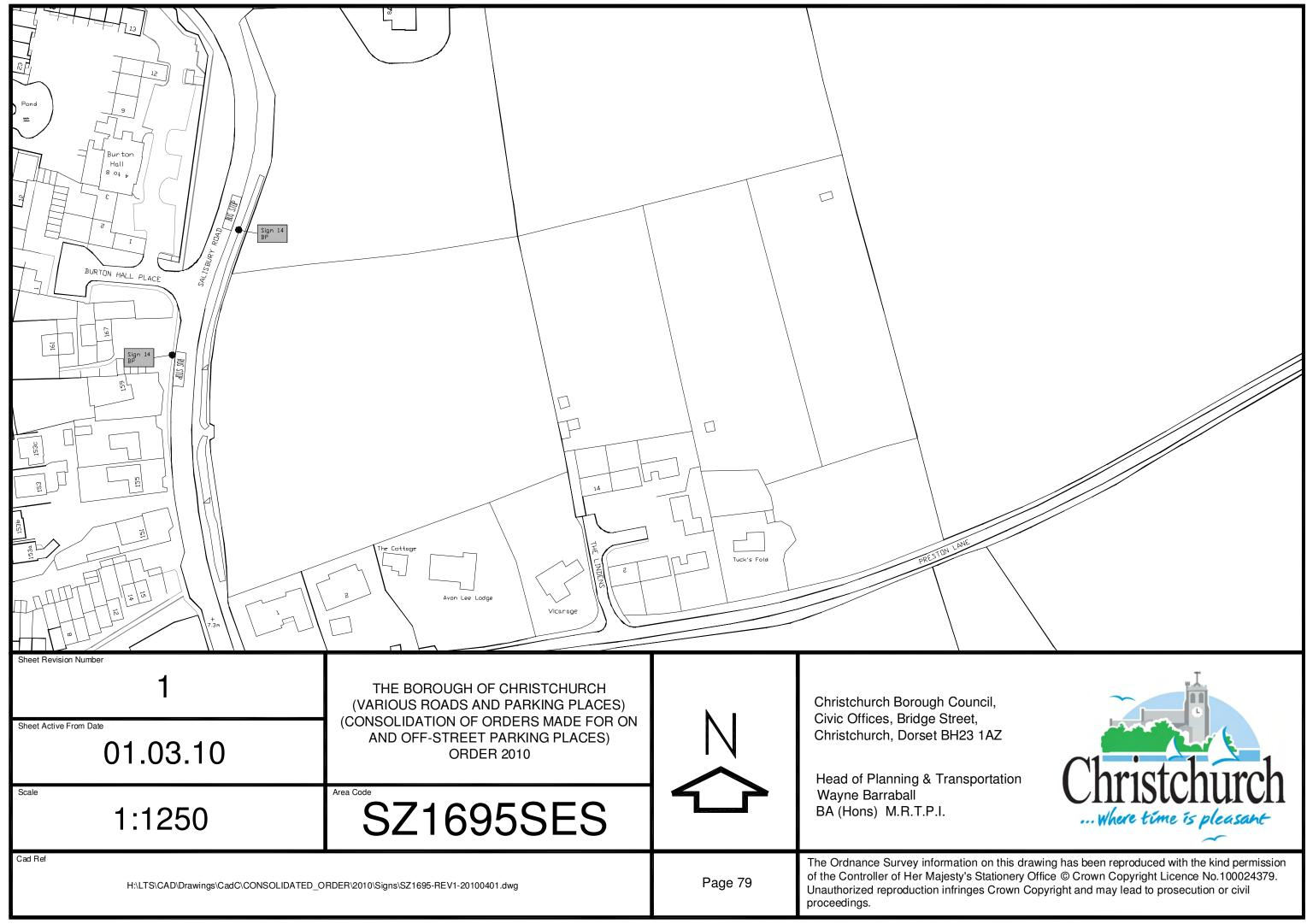


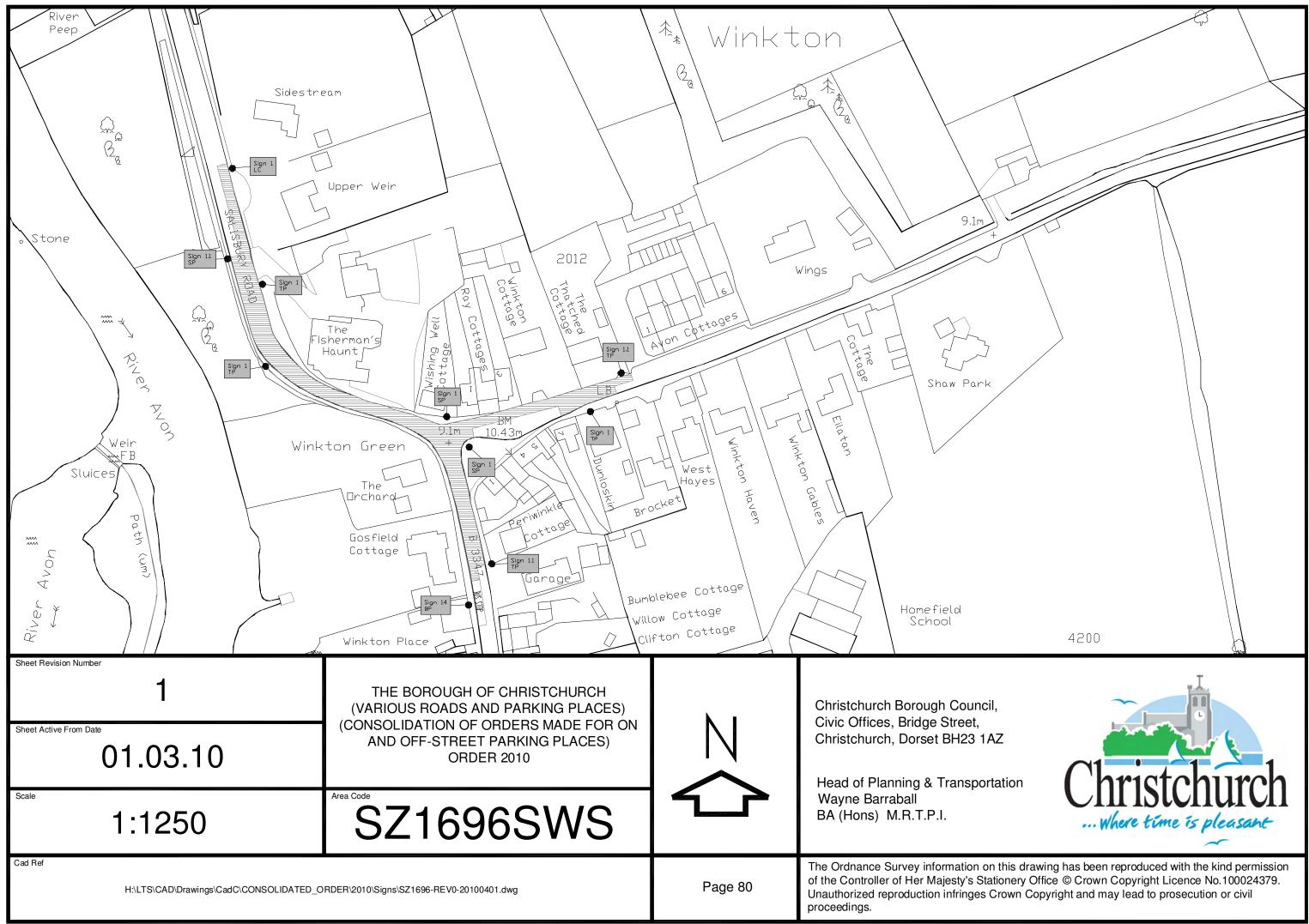


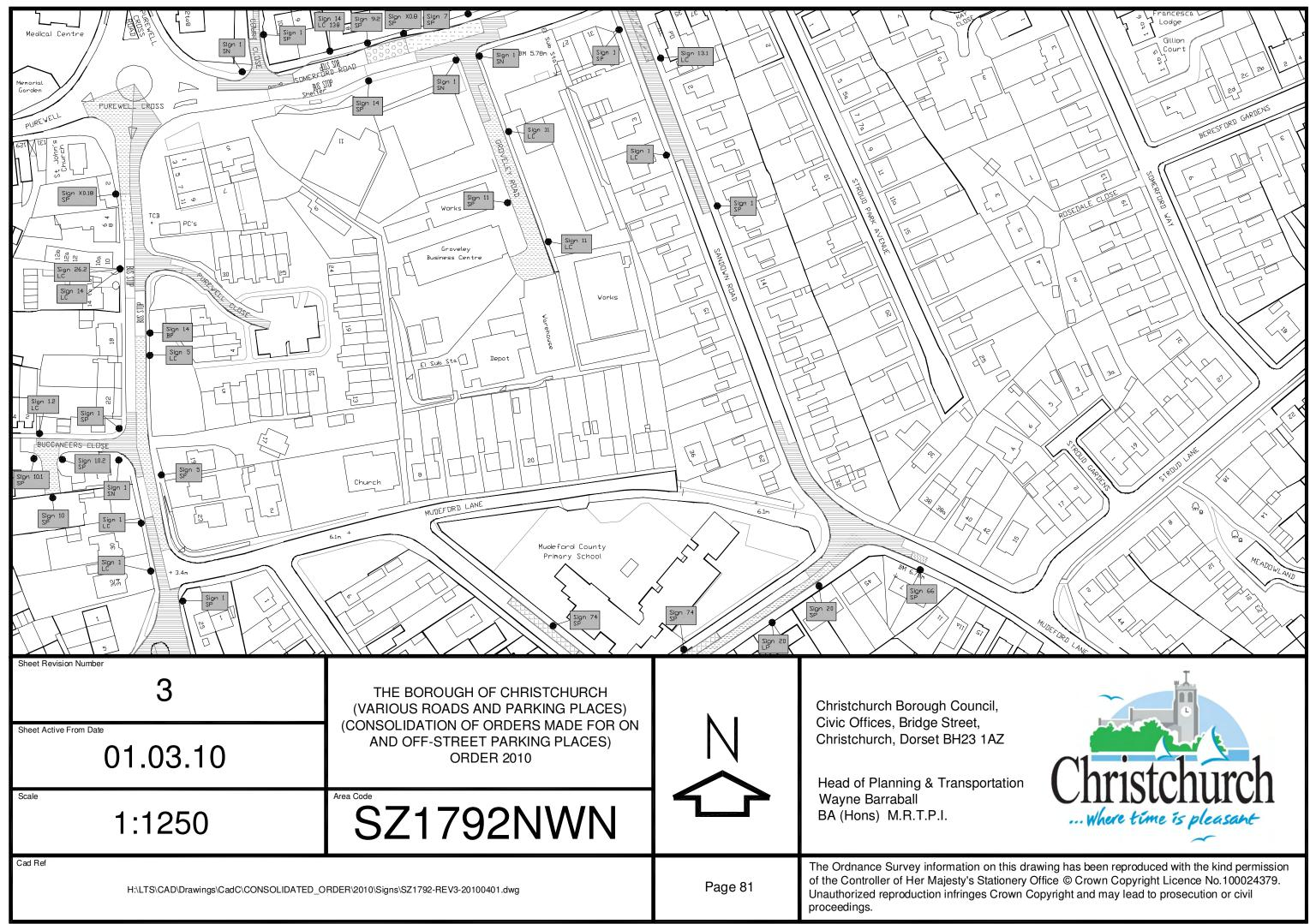


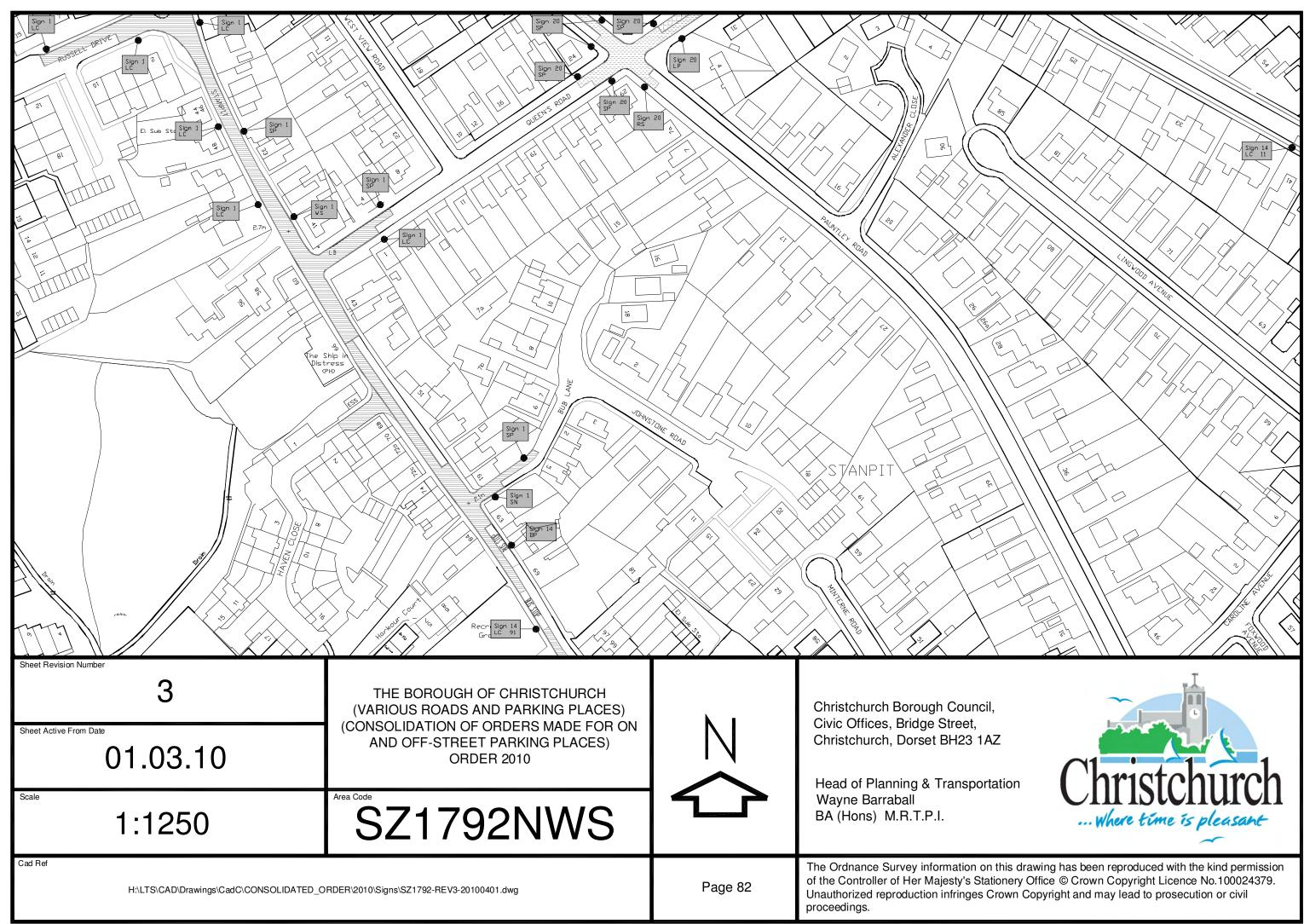




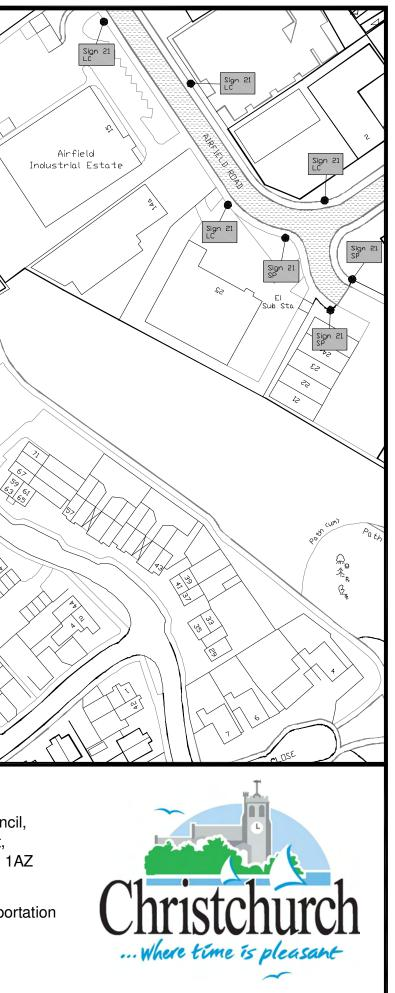




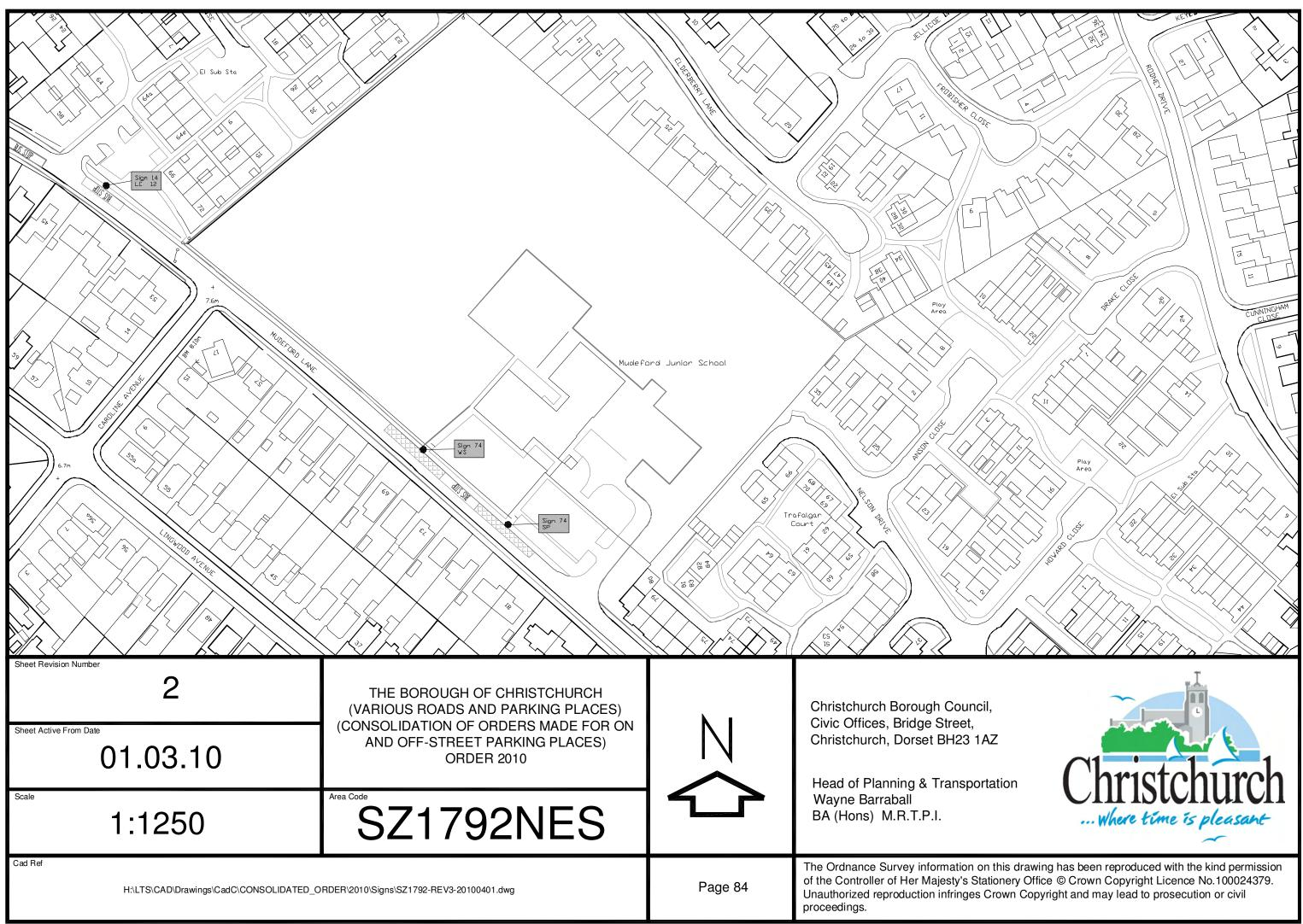


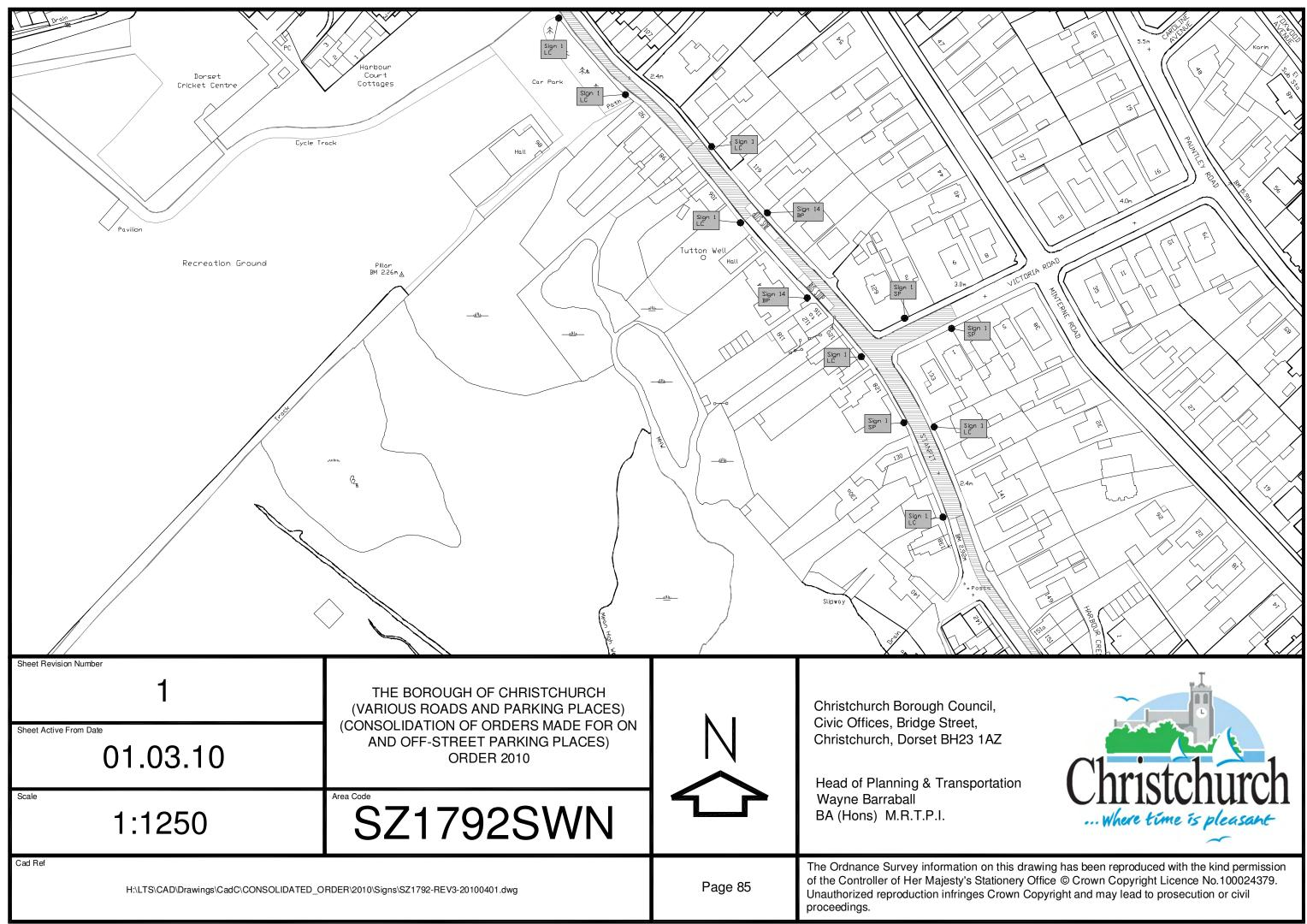


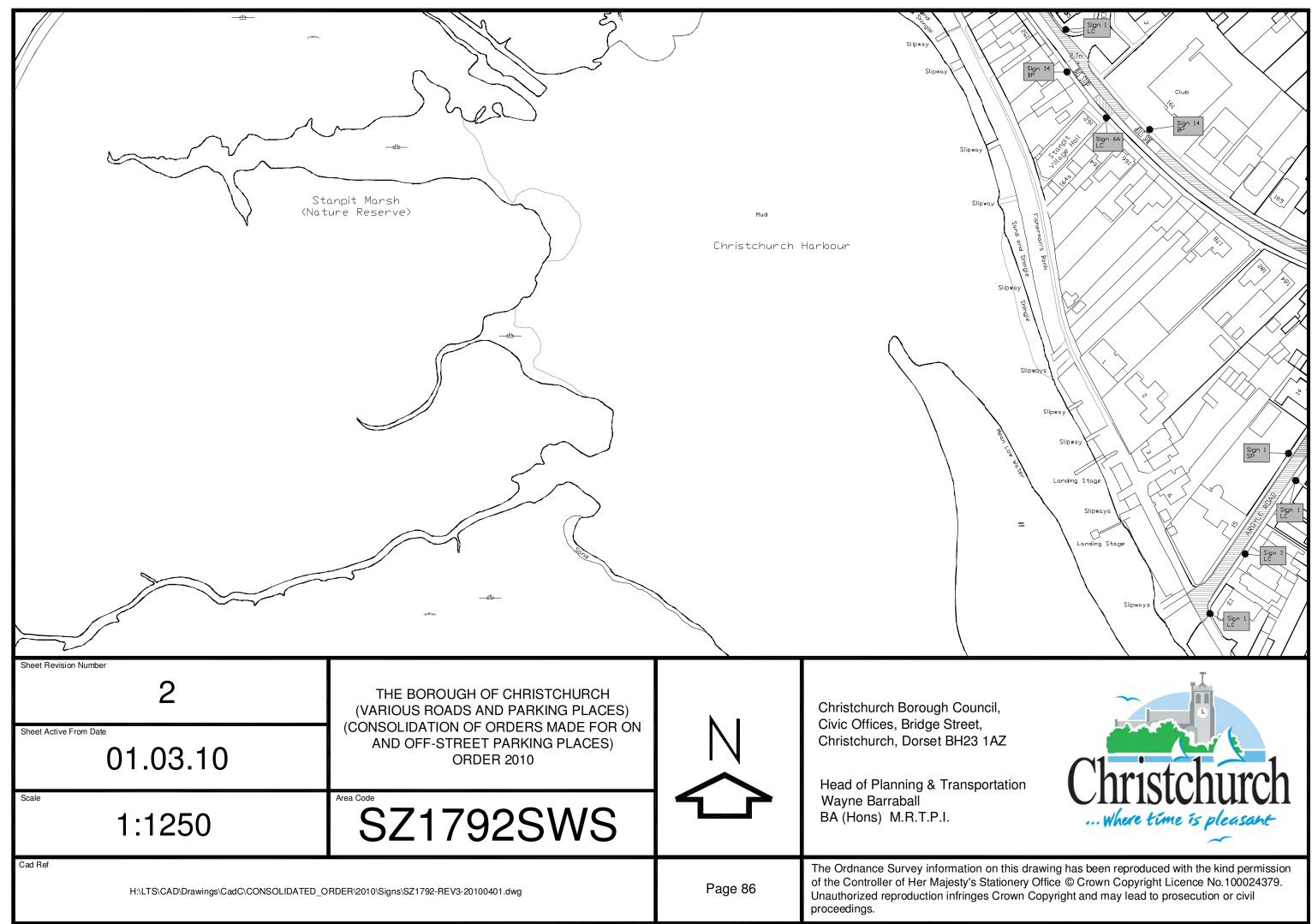
| BERESFORD CARDENS | | | ports of the second sec |
|--|--|--|--|
| THE STROUG LAVE | | | |
| | | | |
| | | | |
| | | | |
| | | 350 0 + + + + + + + + + + + + + + + + + + | |
| | El Sub Sta | | |
| | | | |
| | | | |
| HELPS C. | Sign 66 | | |
| Sheet Revision Number | THE BOROUGH OF CHRISTCHURCH (VARIOUS ROADS AND PARKING PLACES) | | Christchurch Borough Cour |
| Sheet Active From Date 01.03.10 | (CONSOLIDATION OF ORDERS MADE FOR ON AND OFF-STREET PARKING PLACES) ORDER 2010 | | Civic Offices, Bridge Street, Christchurch, Dorset BH23 |
| ^{Scale} 1:1250 | Area Code SZ1792NEN | <u>ح</u> ک | Head of Planning & Transp Wayne Barraball BA (Hons) M.R.T.P.I. |
| Cad Ref H:\LTS\CAD\Drawings\CadC\CONSOLIDATED_ORDER\2010\Signs\SZ1792-REV3-20100401.dwg | | Page 83 | The Ordnance Survey information of the Controller of Her Majesty's Unauthorized reproduction infringe proceedings. |



n on this drawing has been reproduced with the kind permission Stationery Office © Crown Copyright Licence No.100024379. es Crown Copyright and may lead to prosecution or civil



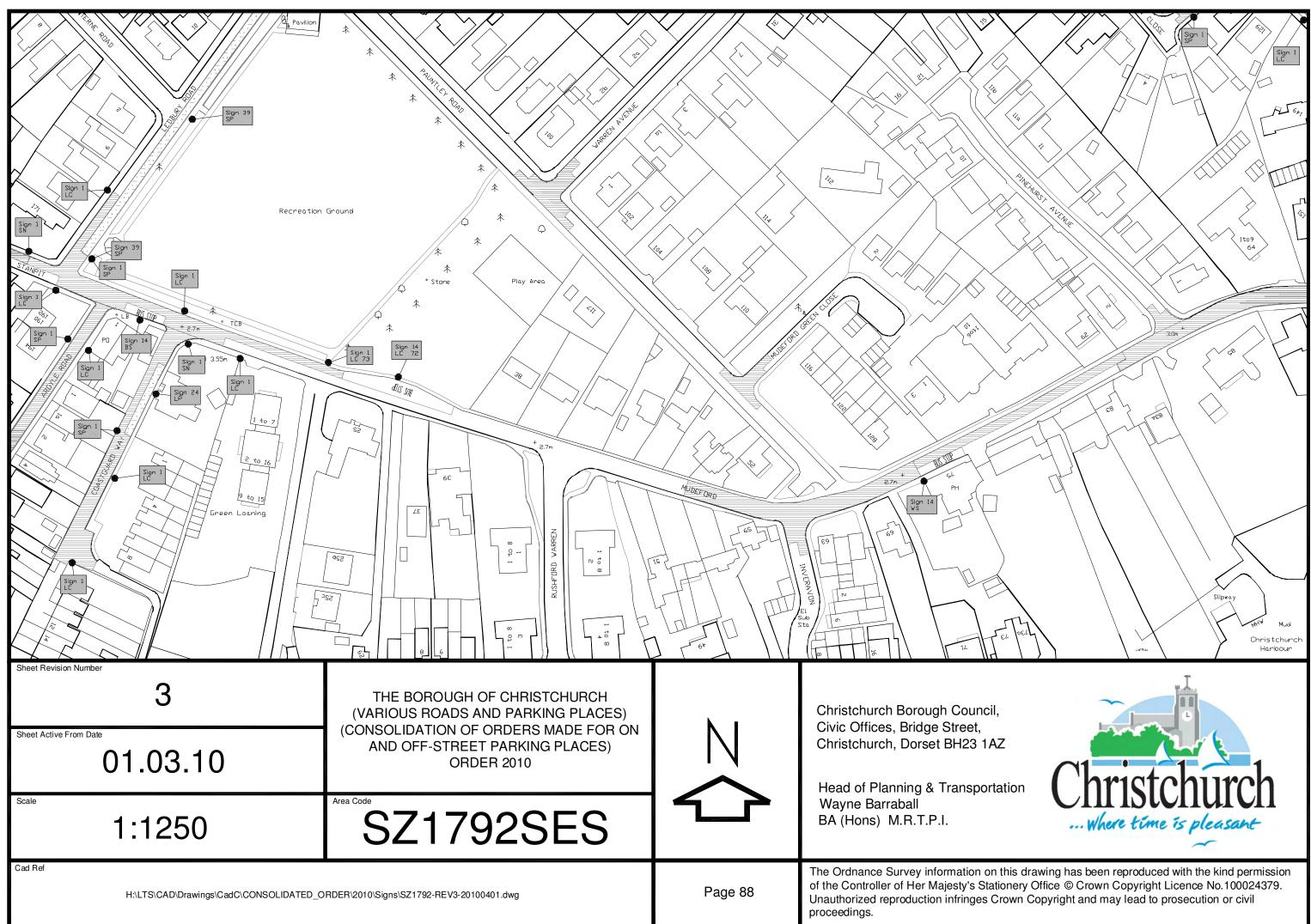


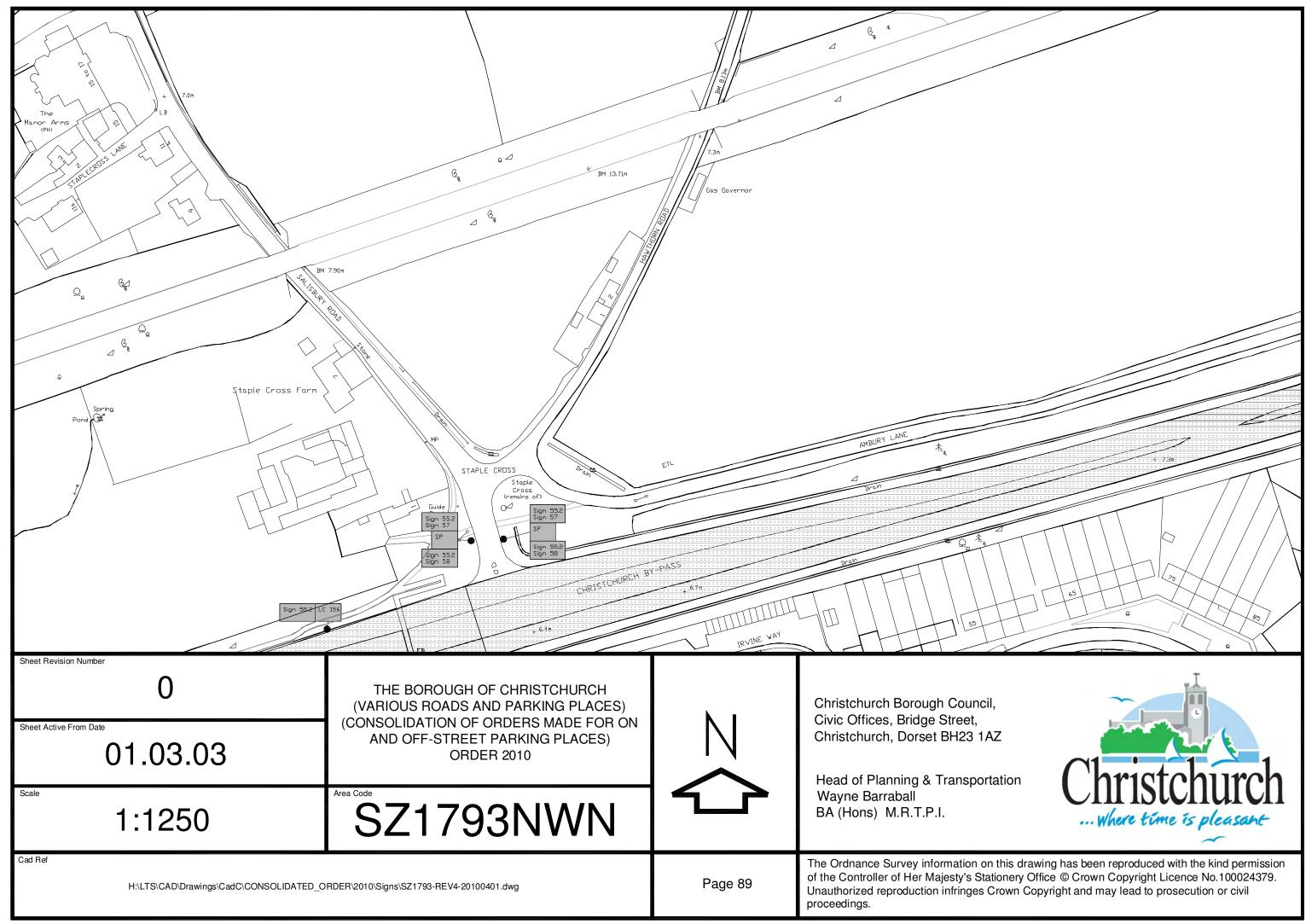


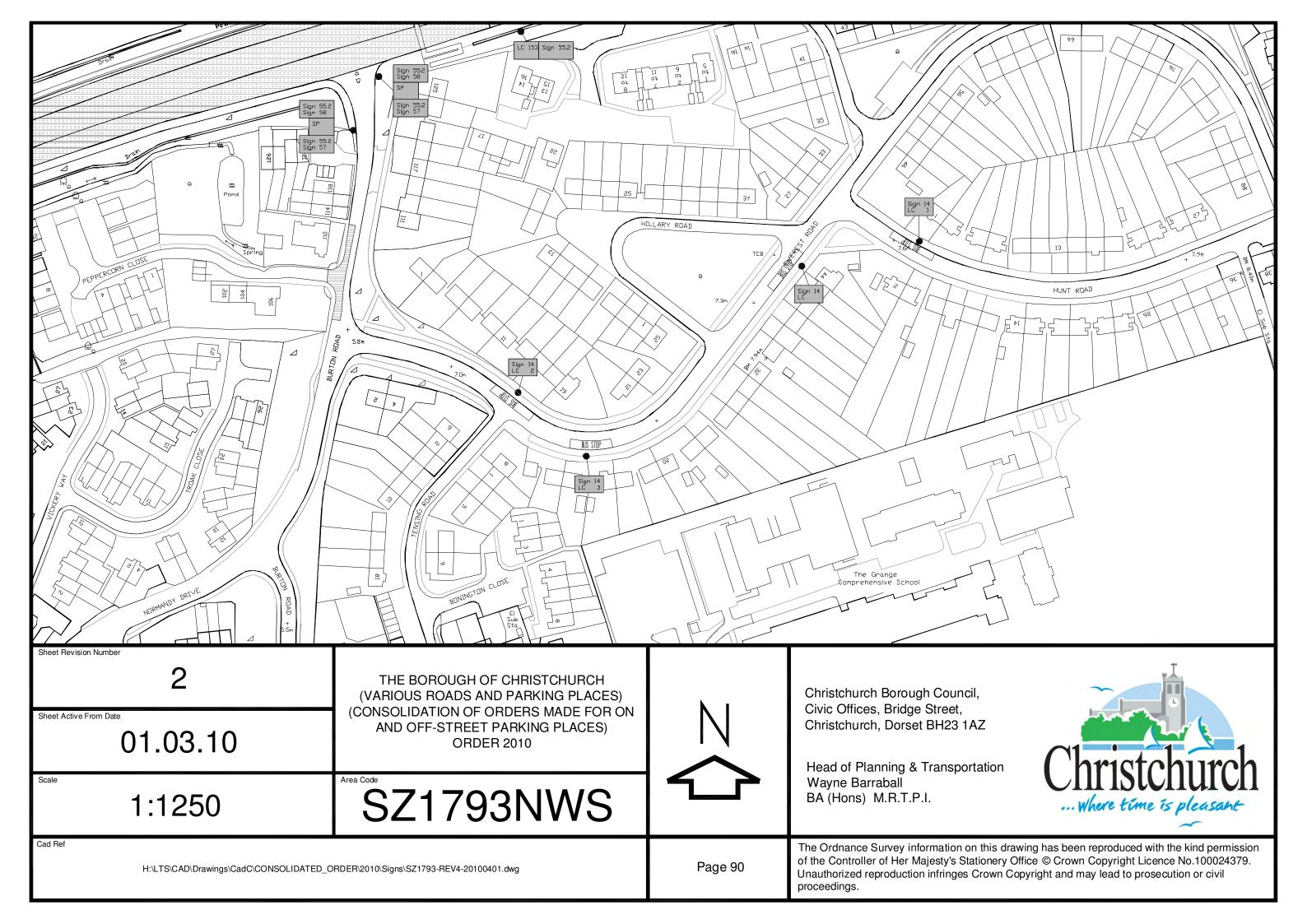
| Image: Sector | | | |
|---|---|---------|--|
| 4 Sheet Active From Date 01.03.10 | THE BOROUGH OF CHRISTCHURCH (VARIOUS ROADS AND PARKING PLACES) (CONSOLIDATION OF ORDERS MADE FOR ON AND OFF-STREET PARKING PLACES) ORDER 2010 | N | Christchurch Borough Counci Civic Offices, Bridge Street, Christchurch, Dorset BH23 14 |
| Scale 1:1250 | Area Code SZ1792SEN | <u></u> | Head of Planning & Transpor Wayne Barraball BA (Hons) M.R.T.P.I. |
| Cad Ref H:\LTS\CAD\Drawings\CadC\CONSOLIDATED_ORDER\2010\Signs\SZ1792-REV3-20100401.dwg | | Page 87 | The Ordnance Survey information or of the Controller of Her Majesty's Sta Unauthorized reproduction infringes of proceedings. |

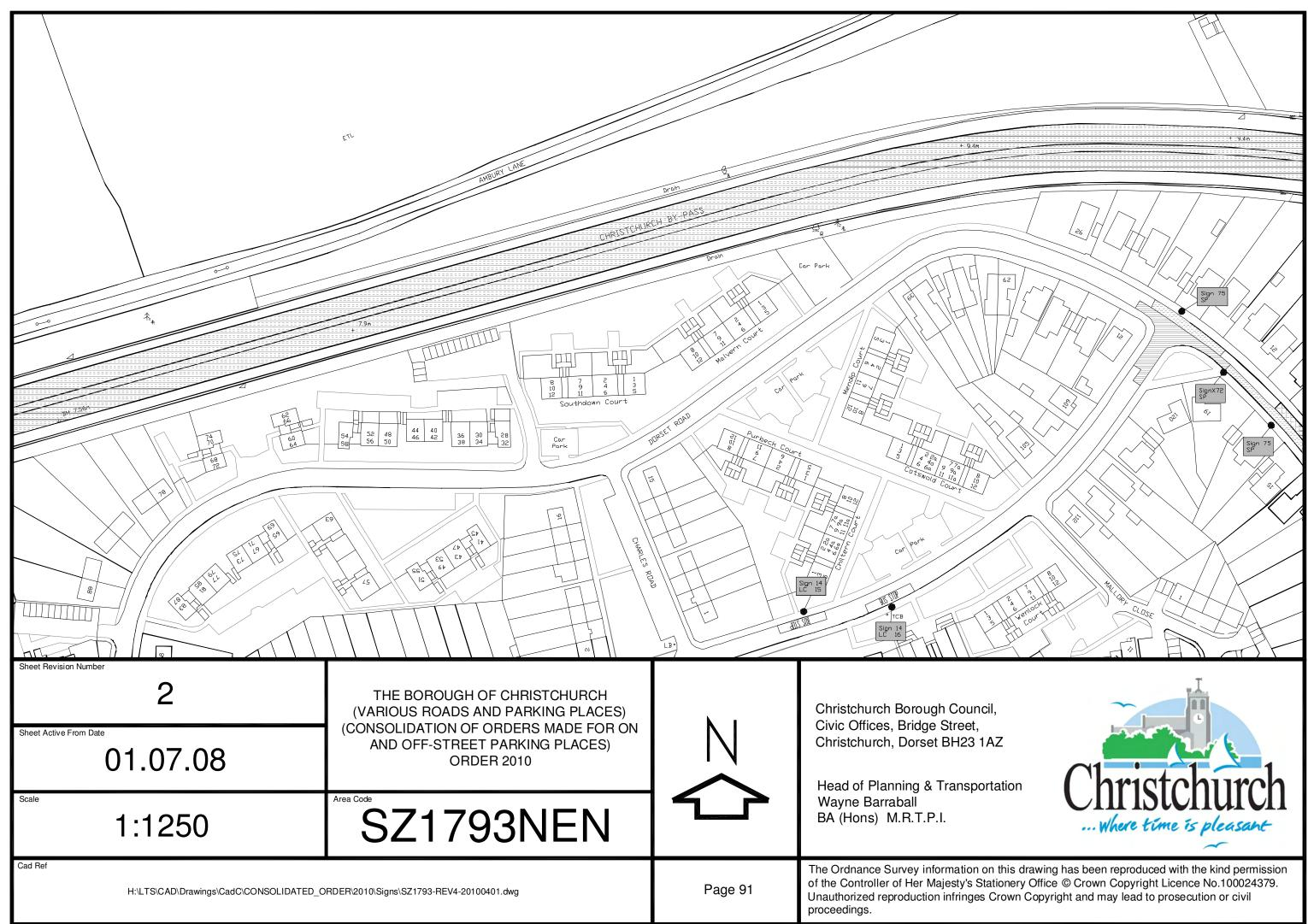


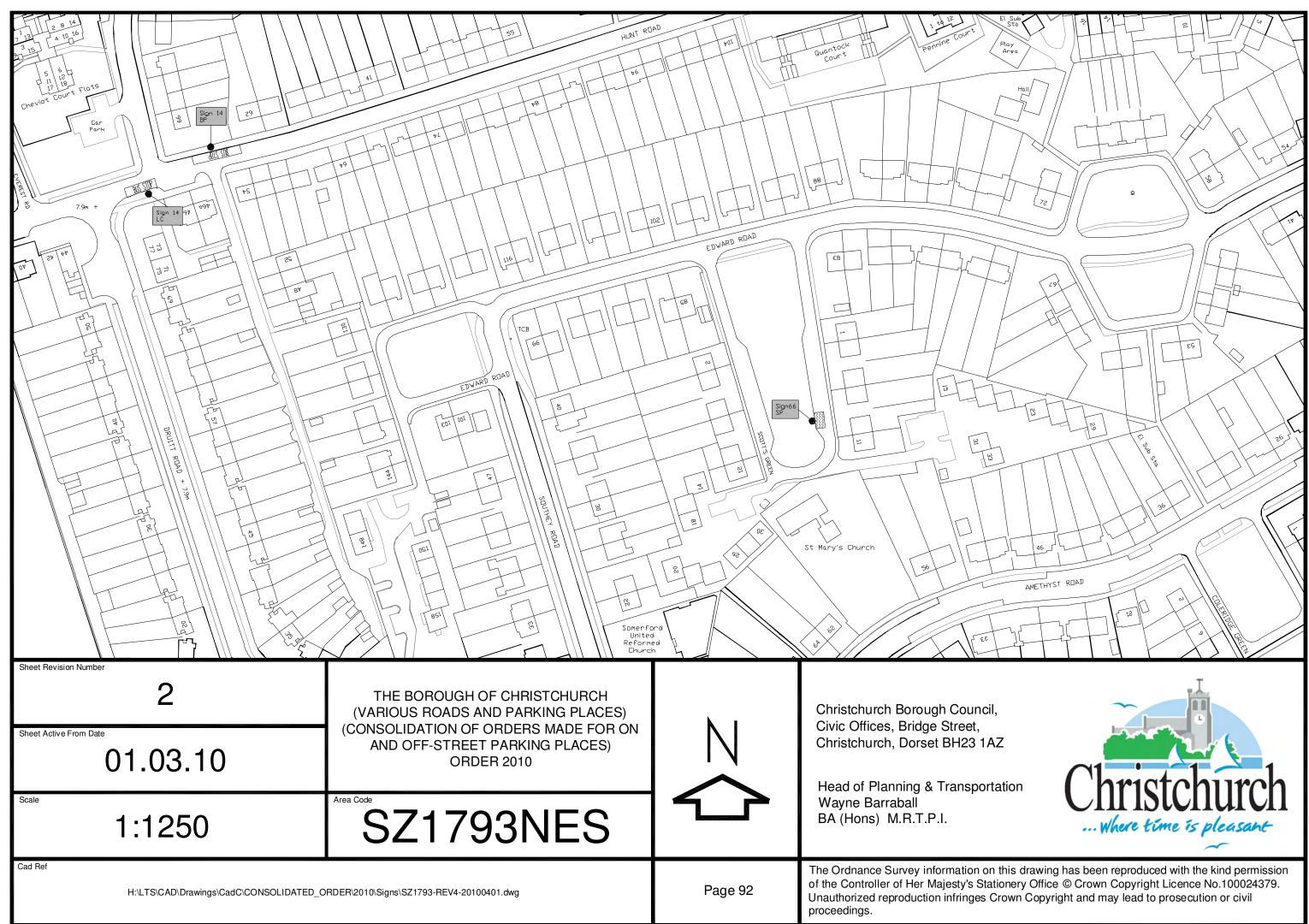
on this drawing has been reproduced with the kind permission Stationery Office © Crown Copyright Licence No.100024379. s Crown Copyright and may lead to prosecution or civil

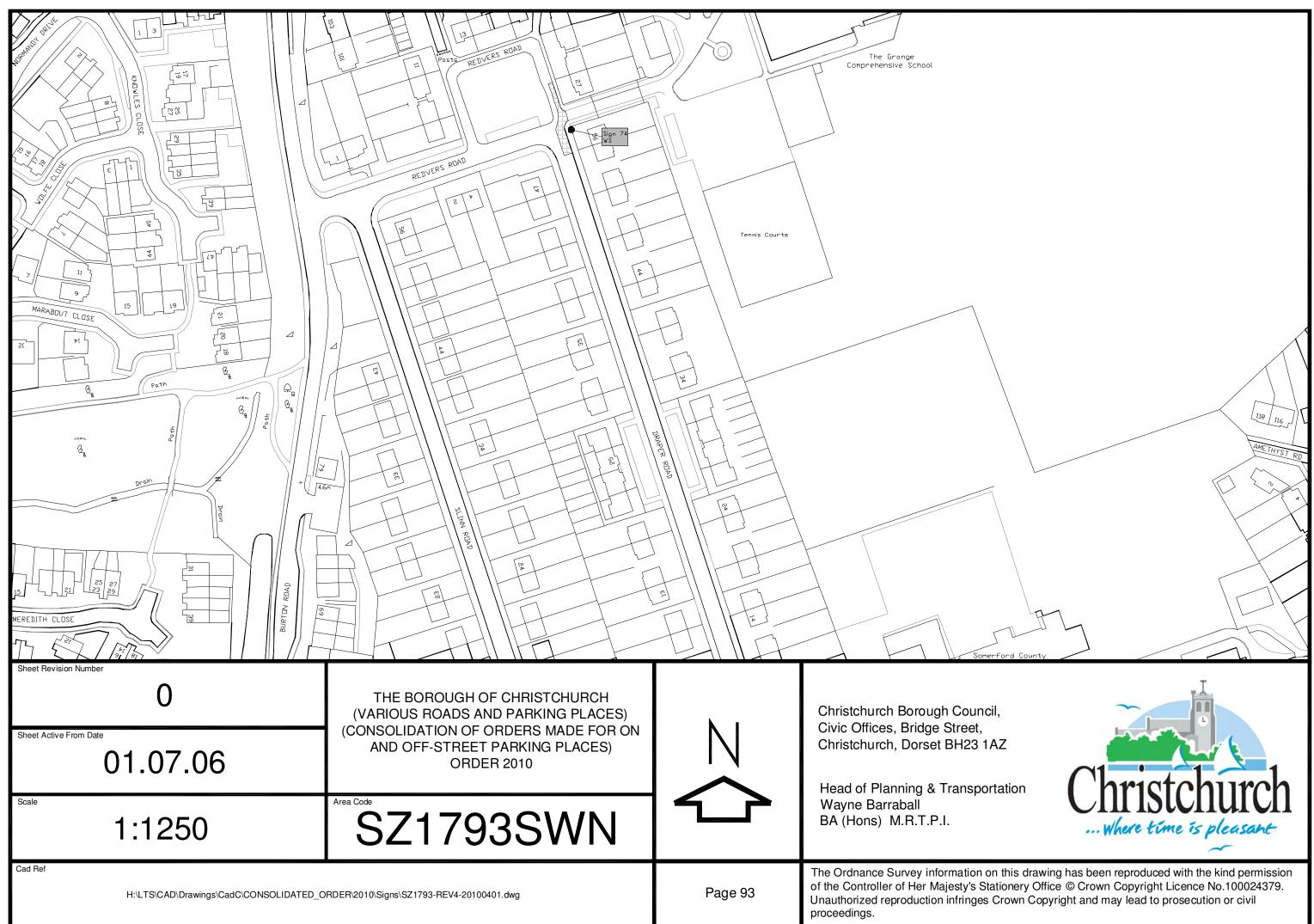


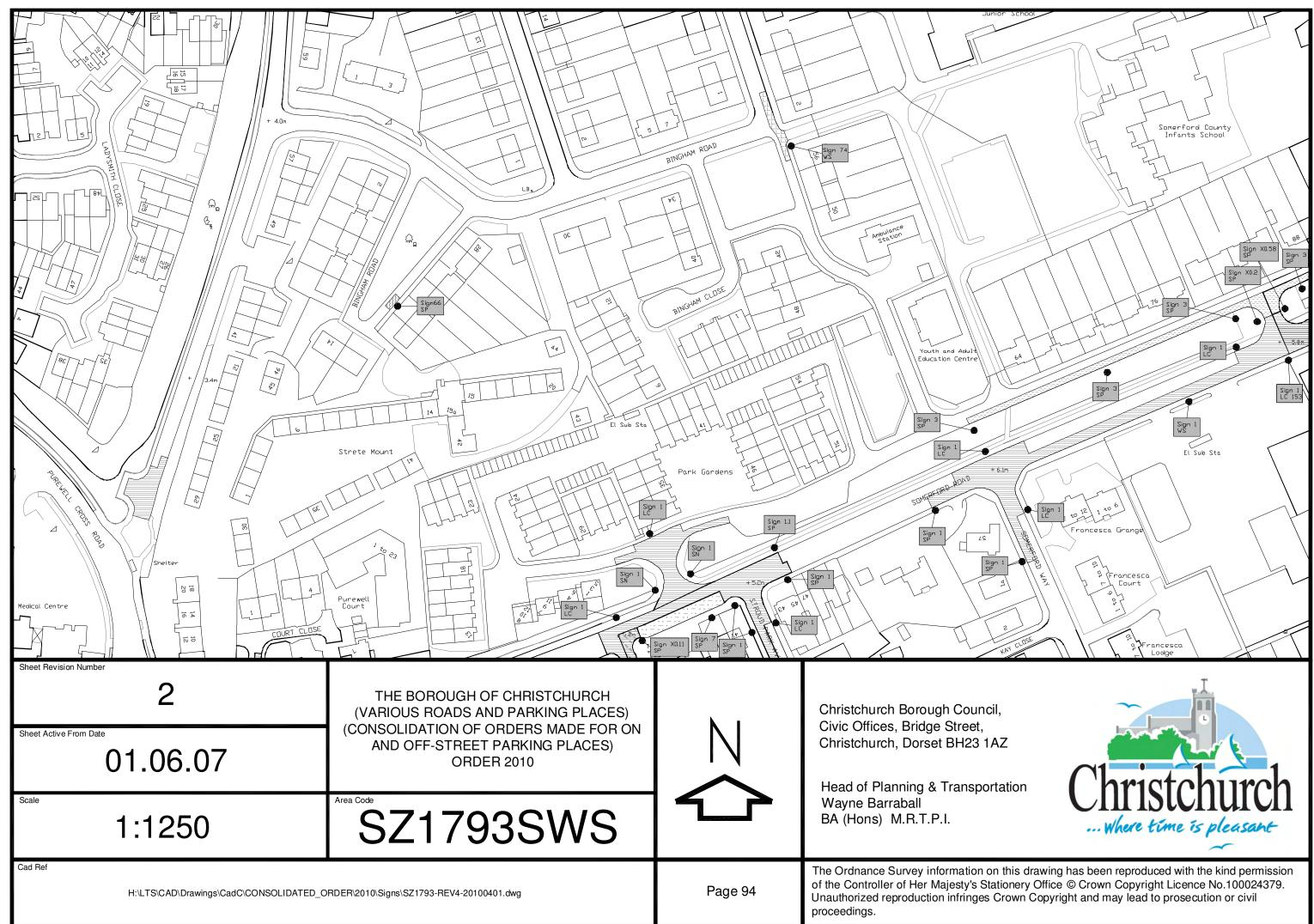


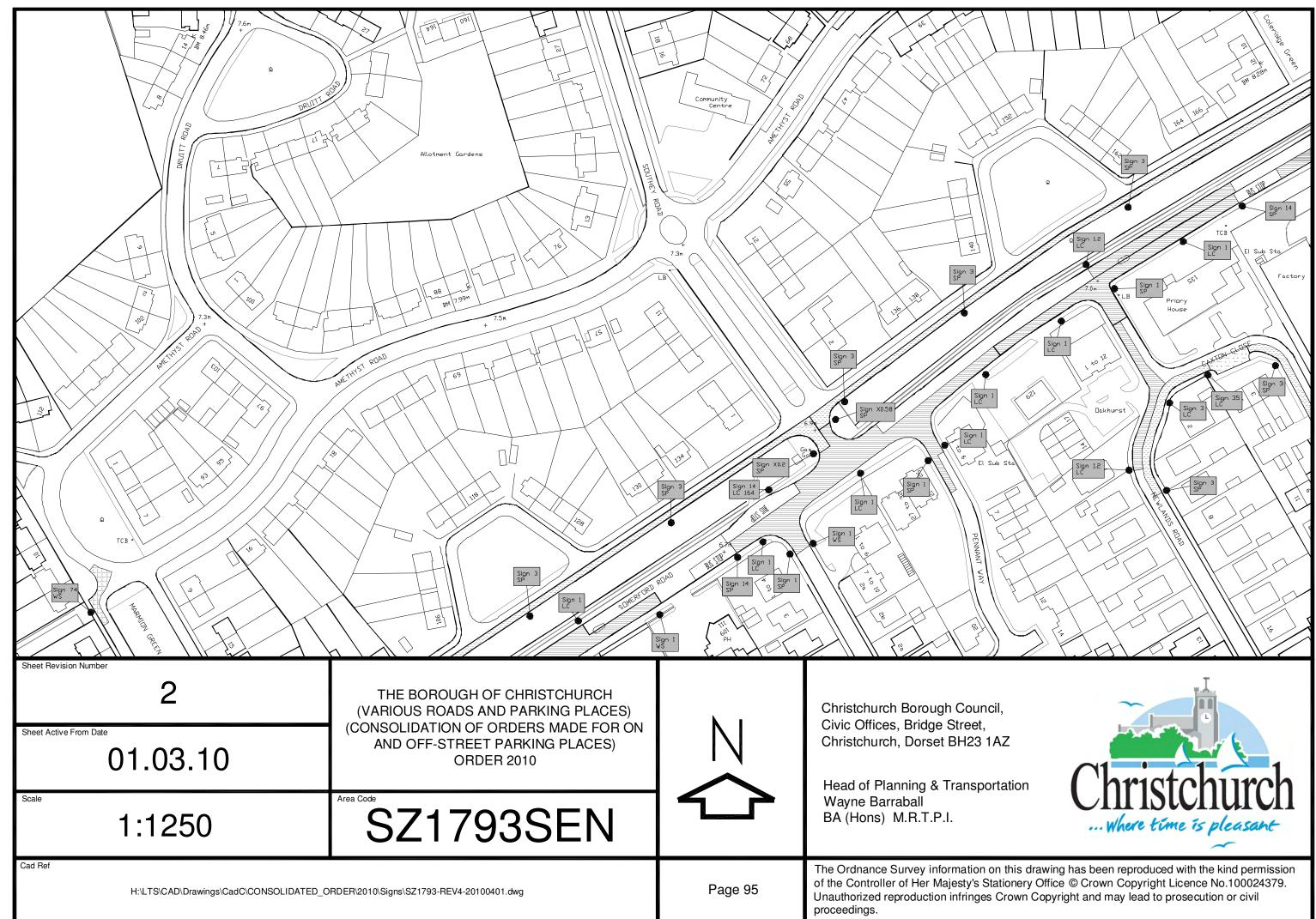


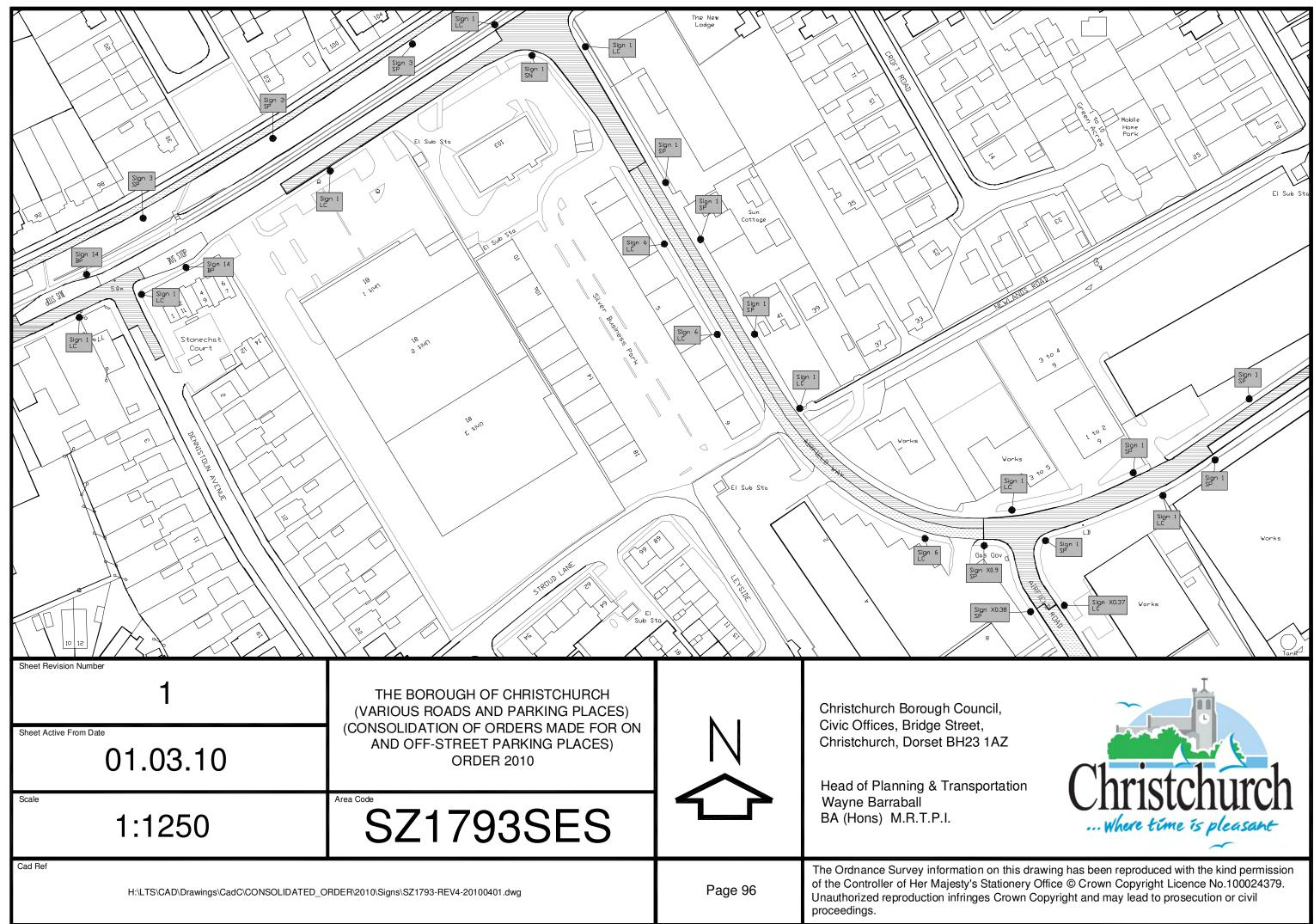


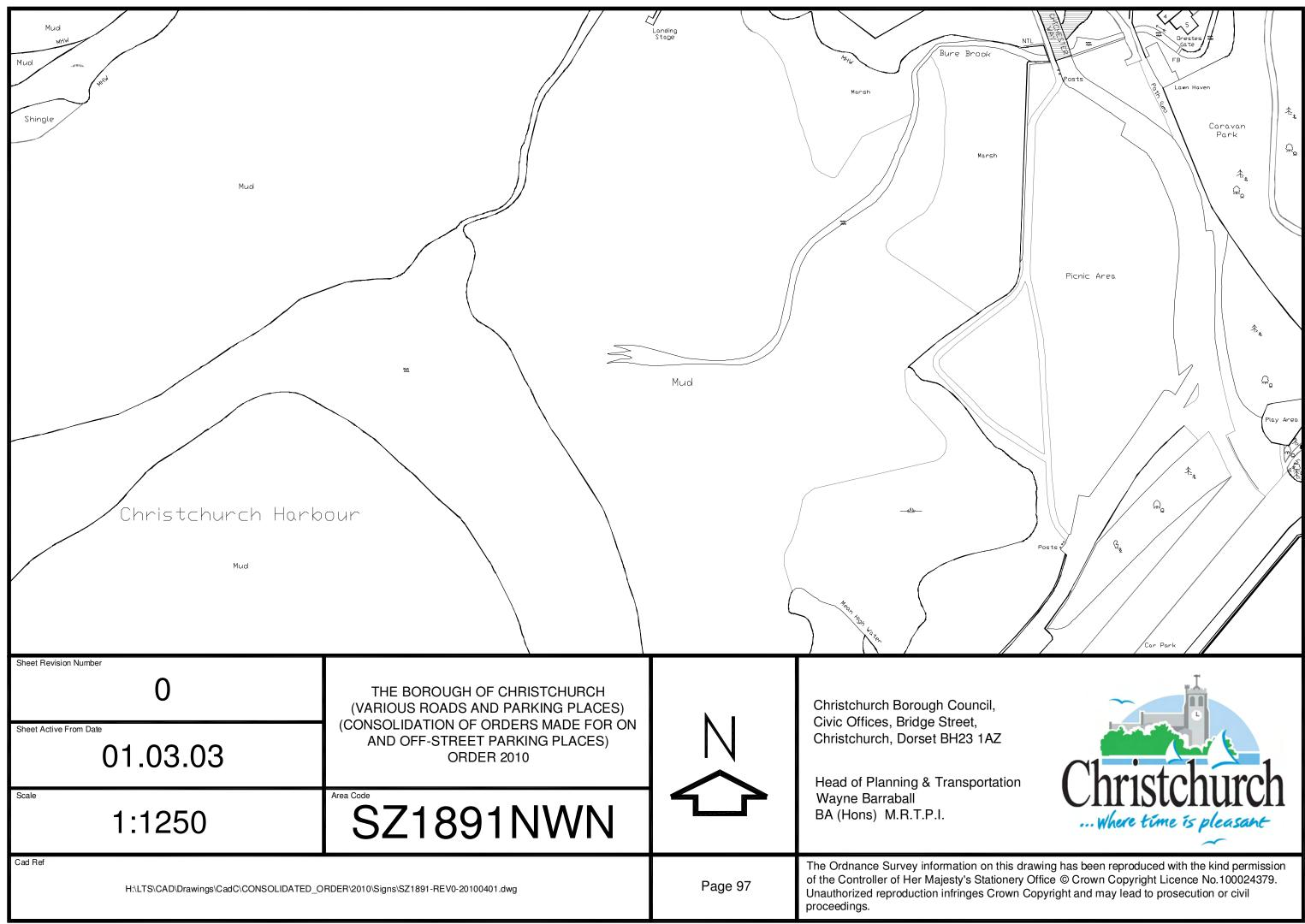


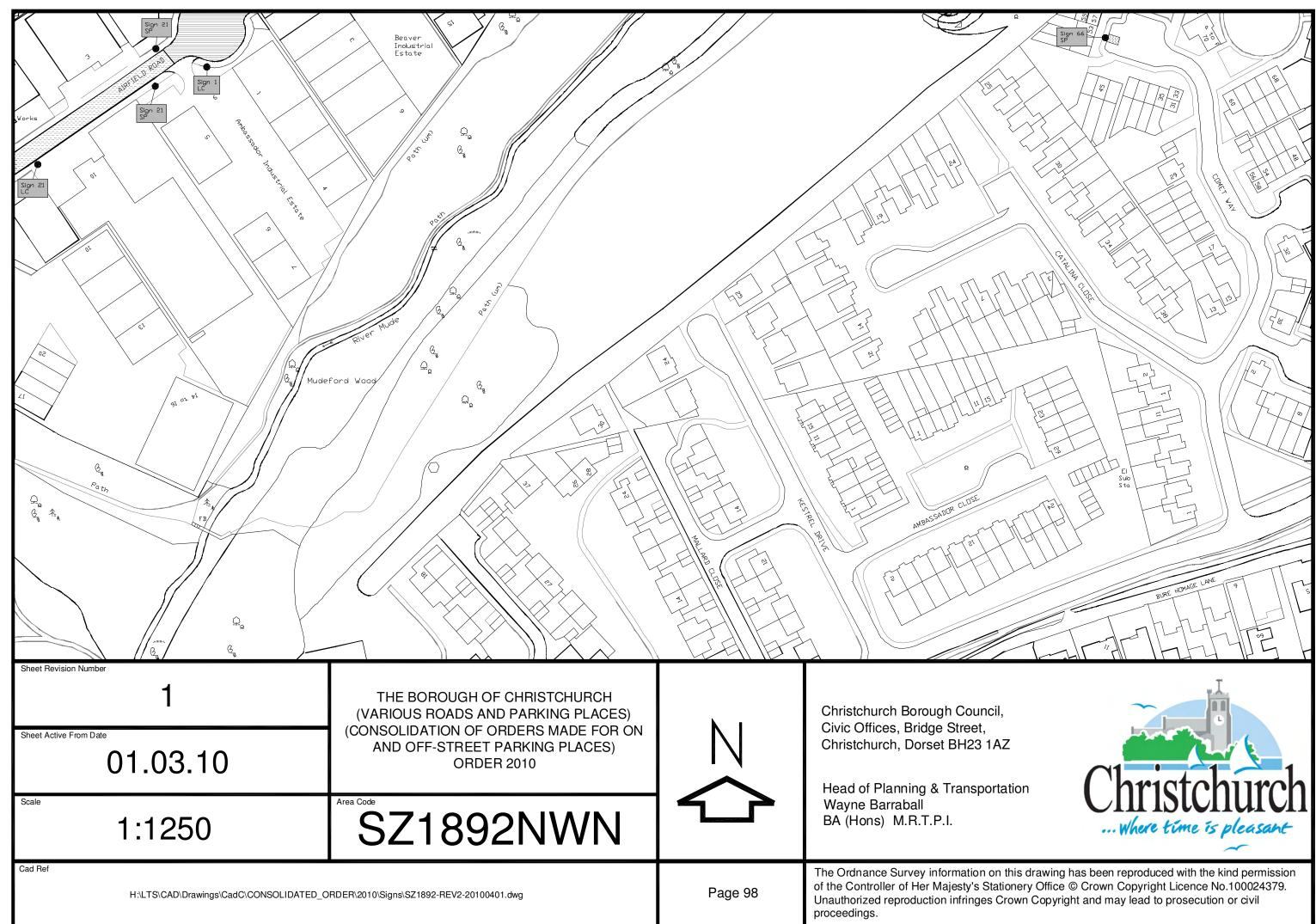


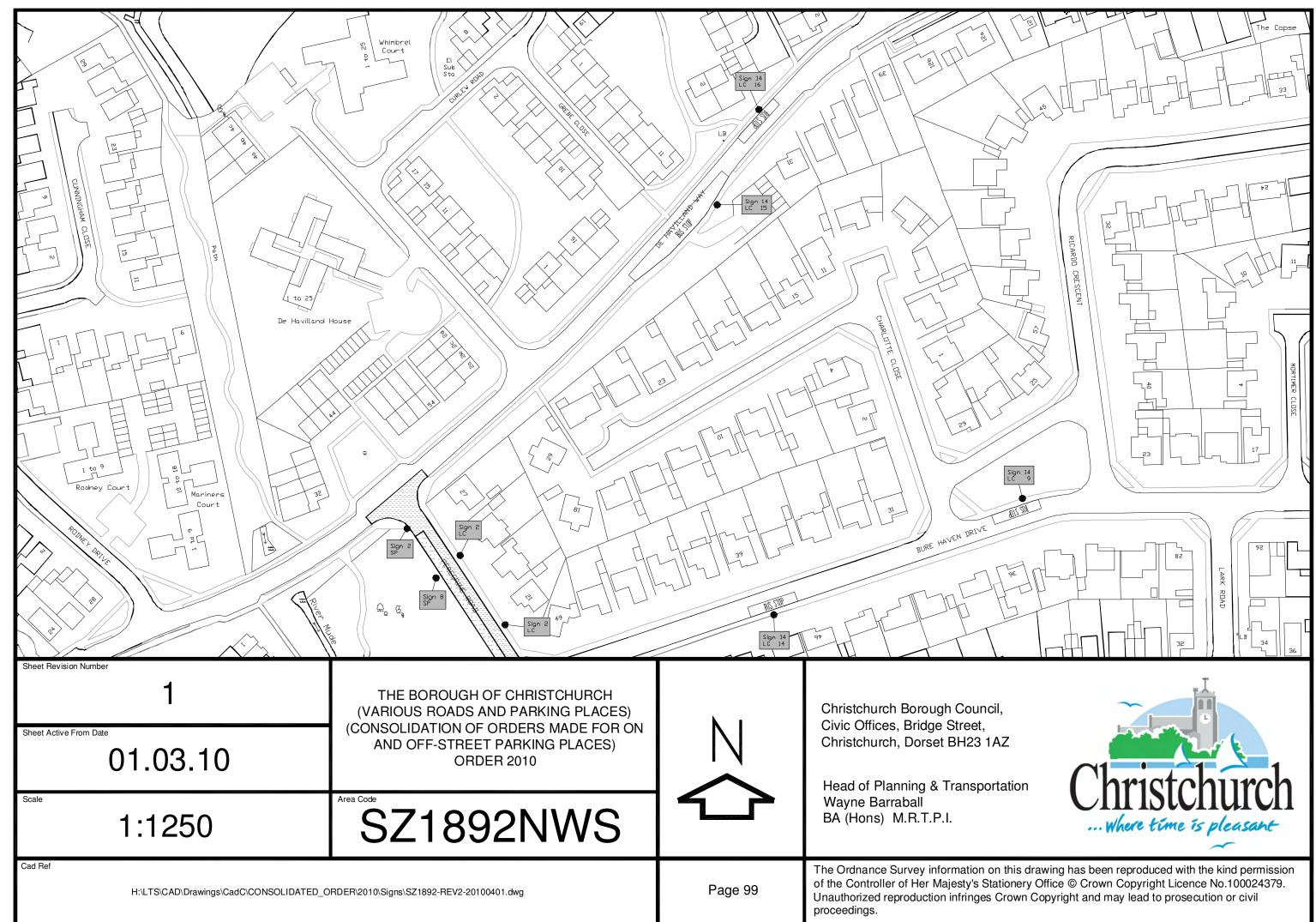


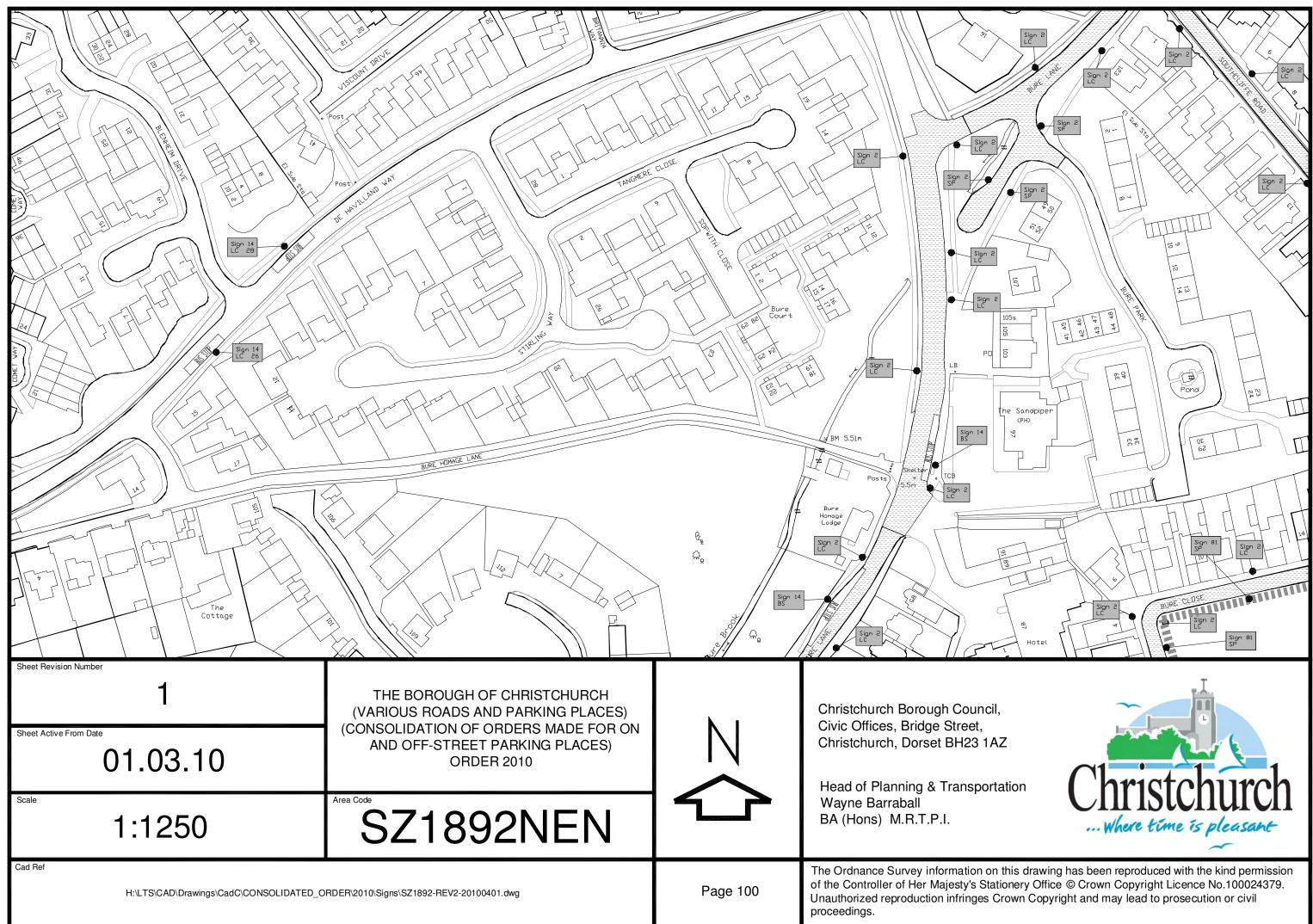


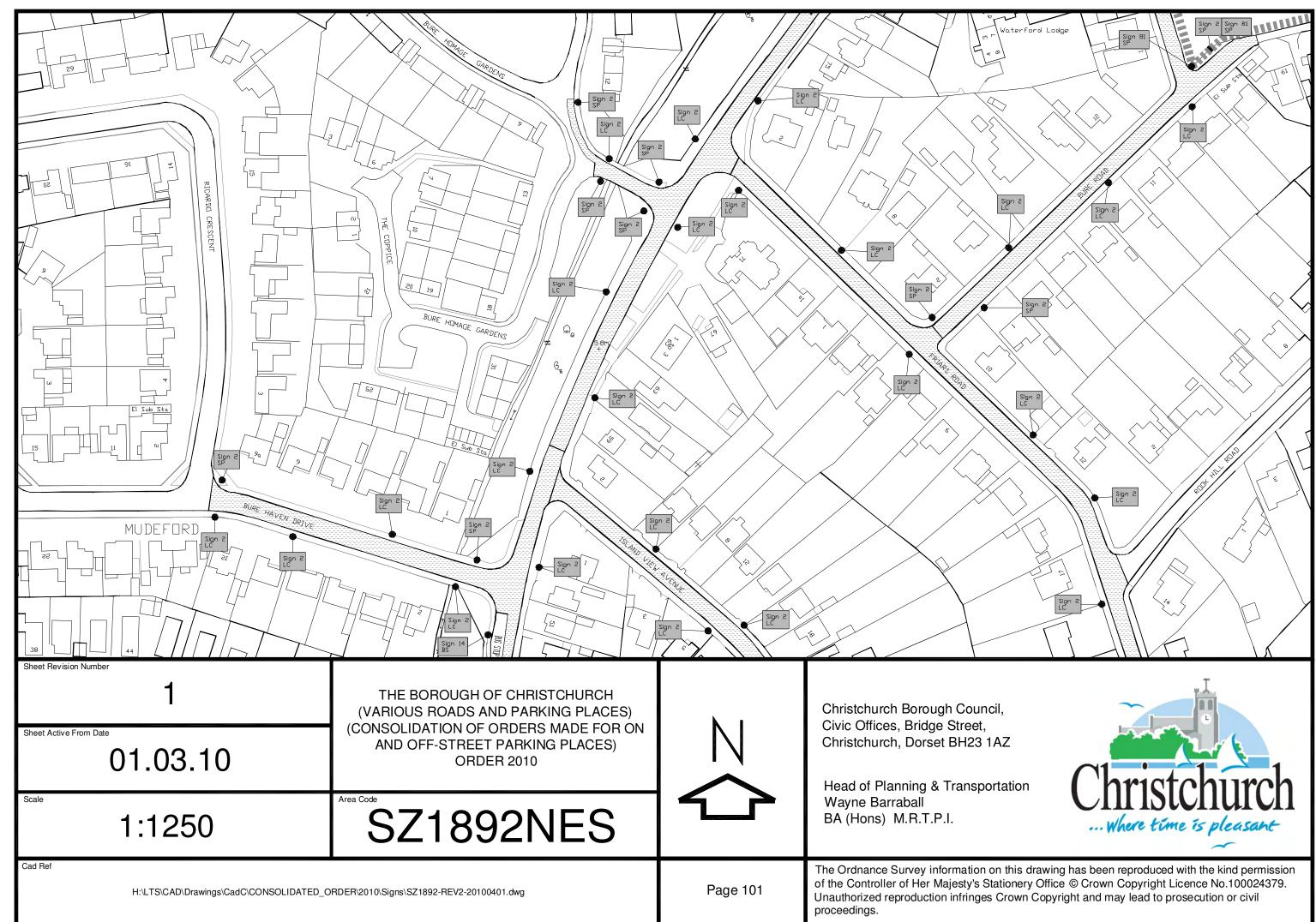


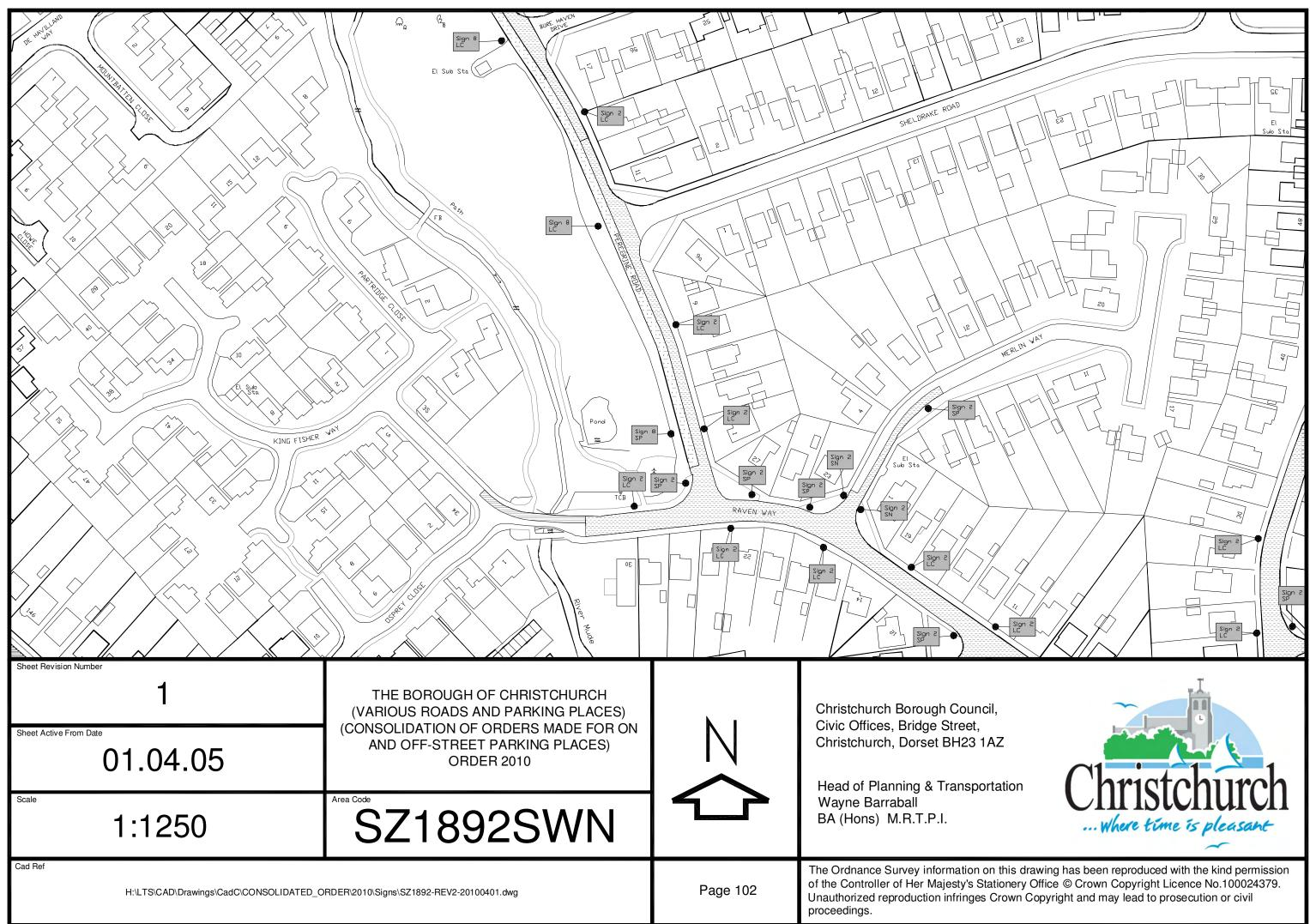


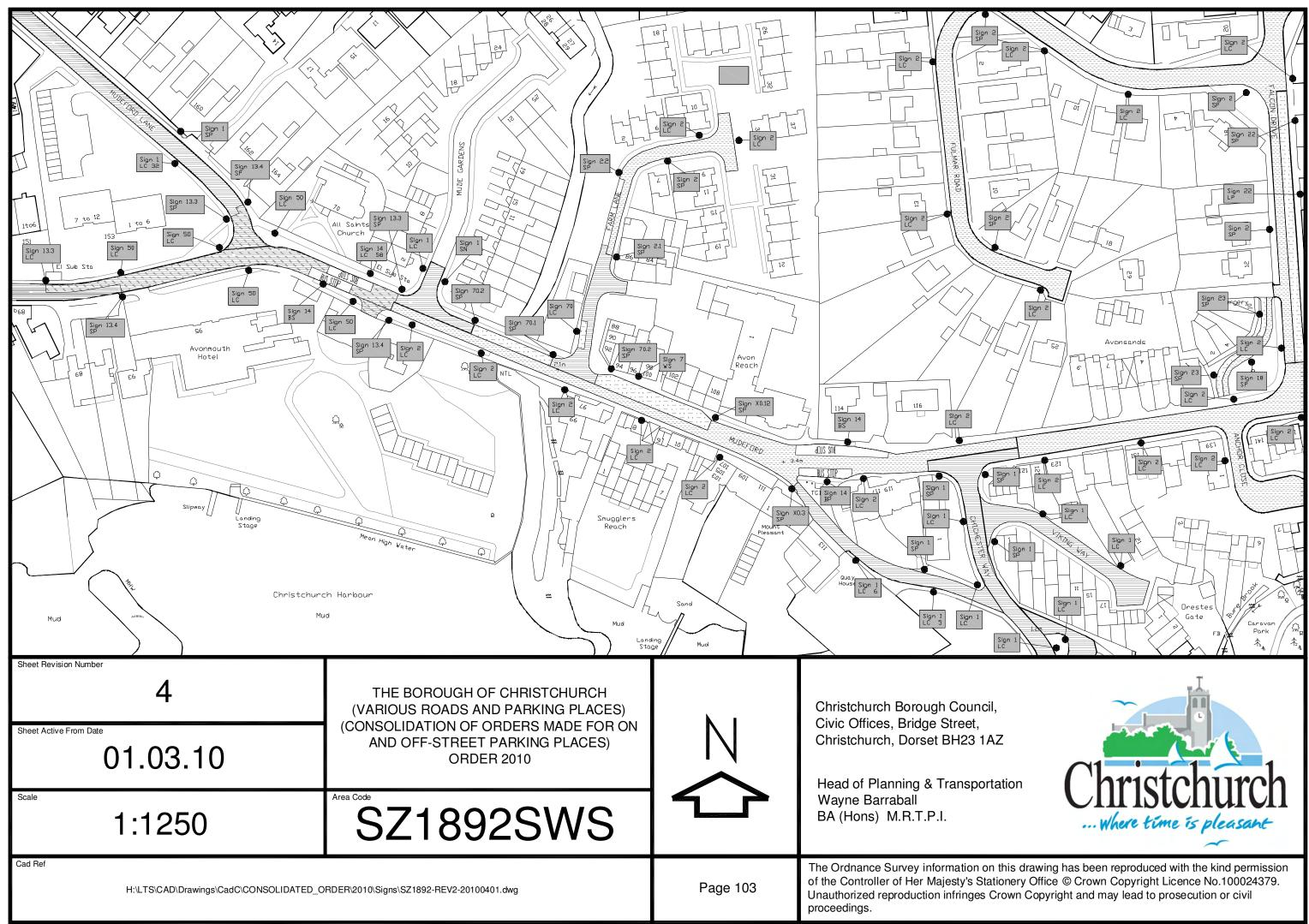


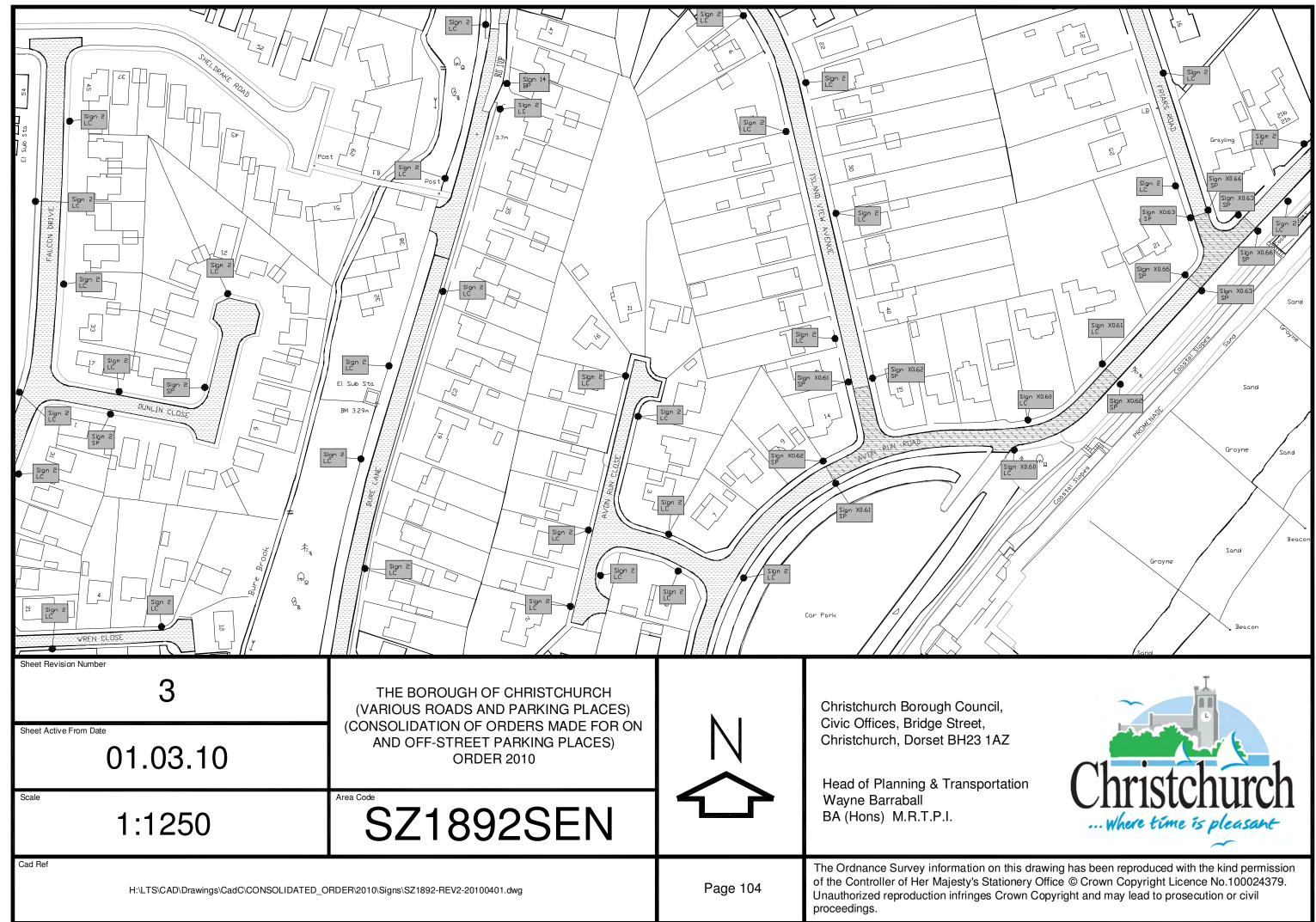


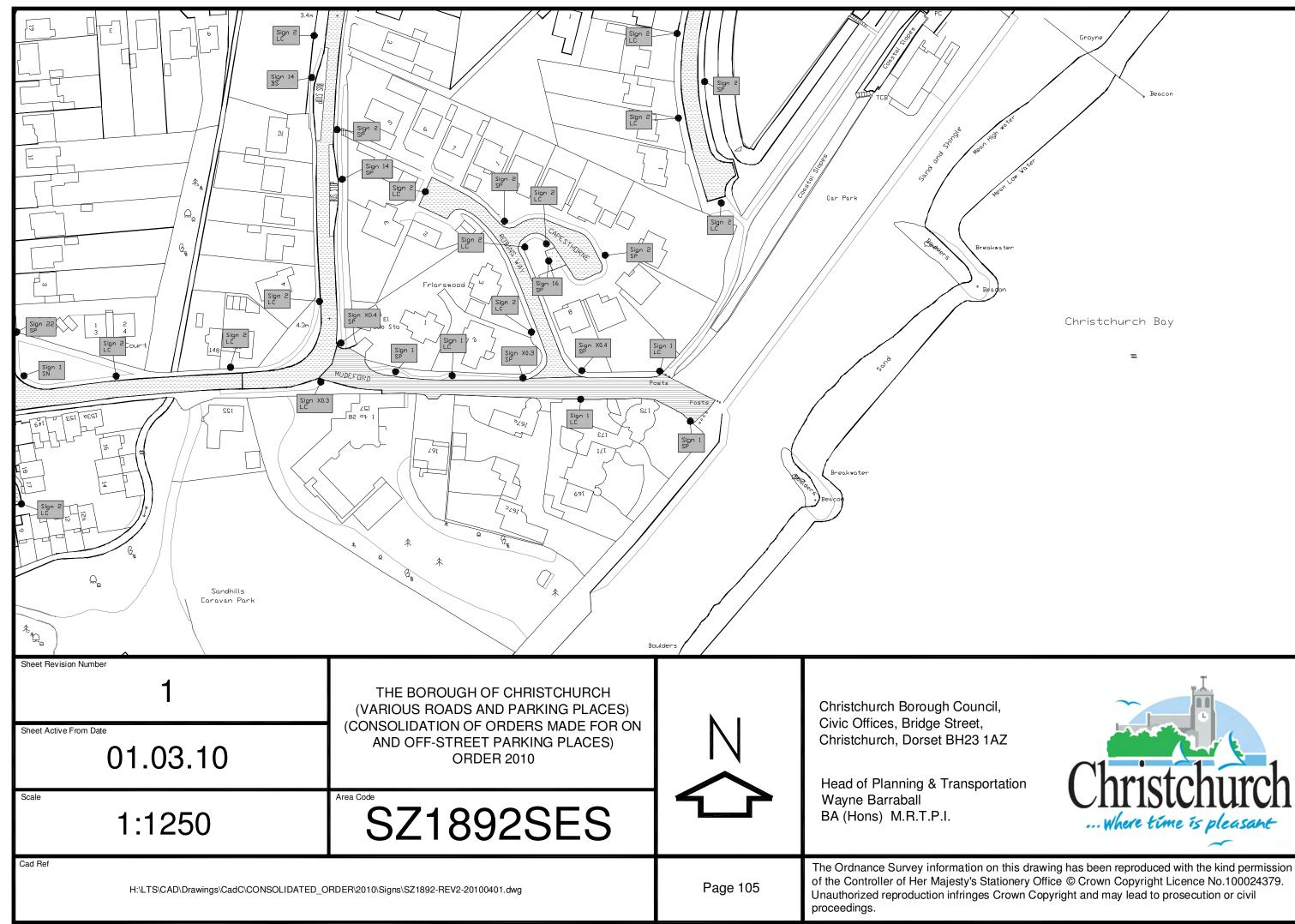




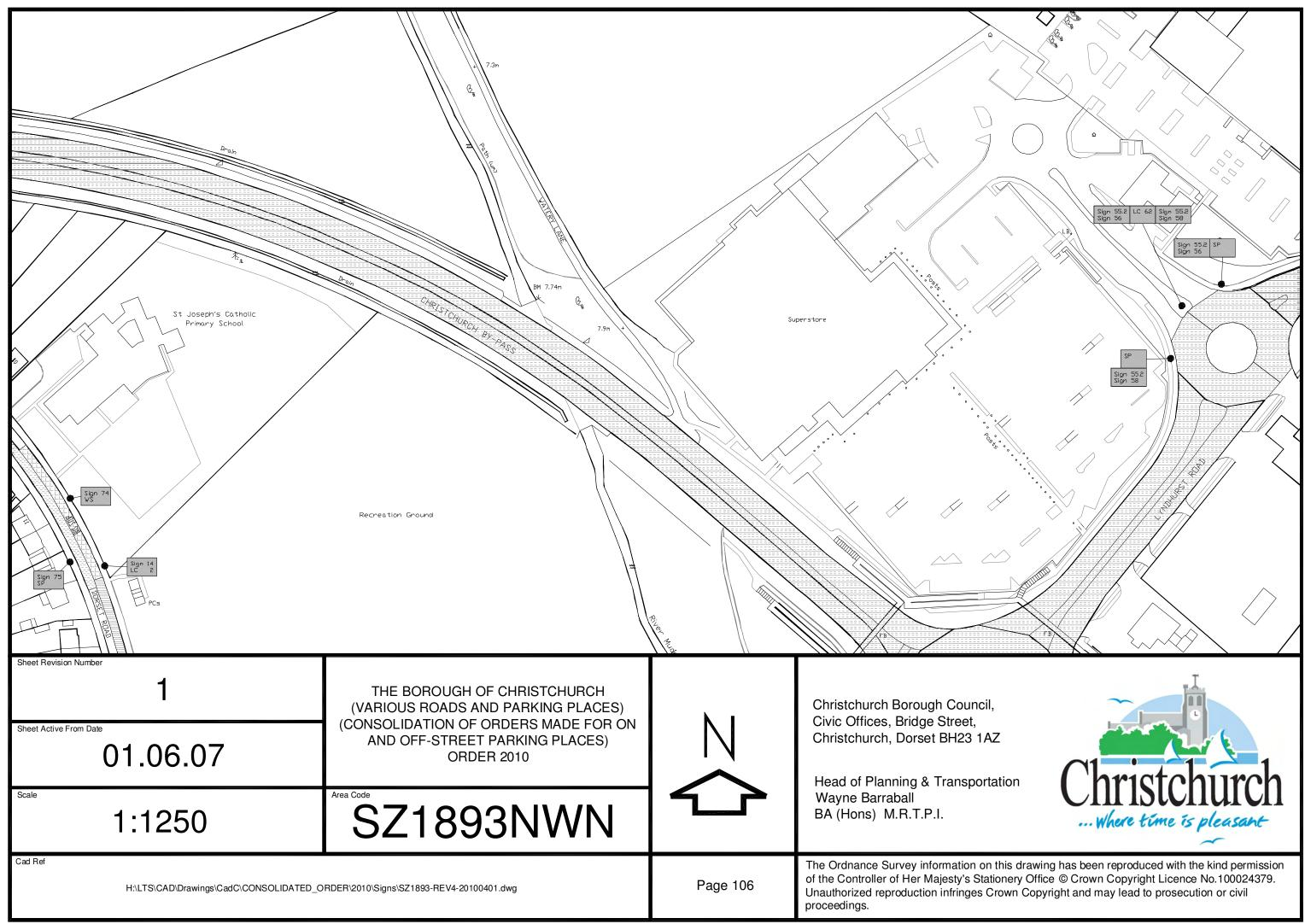


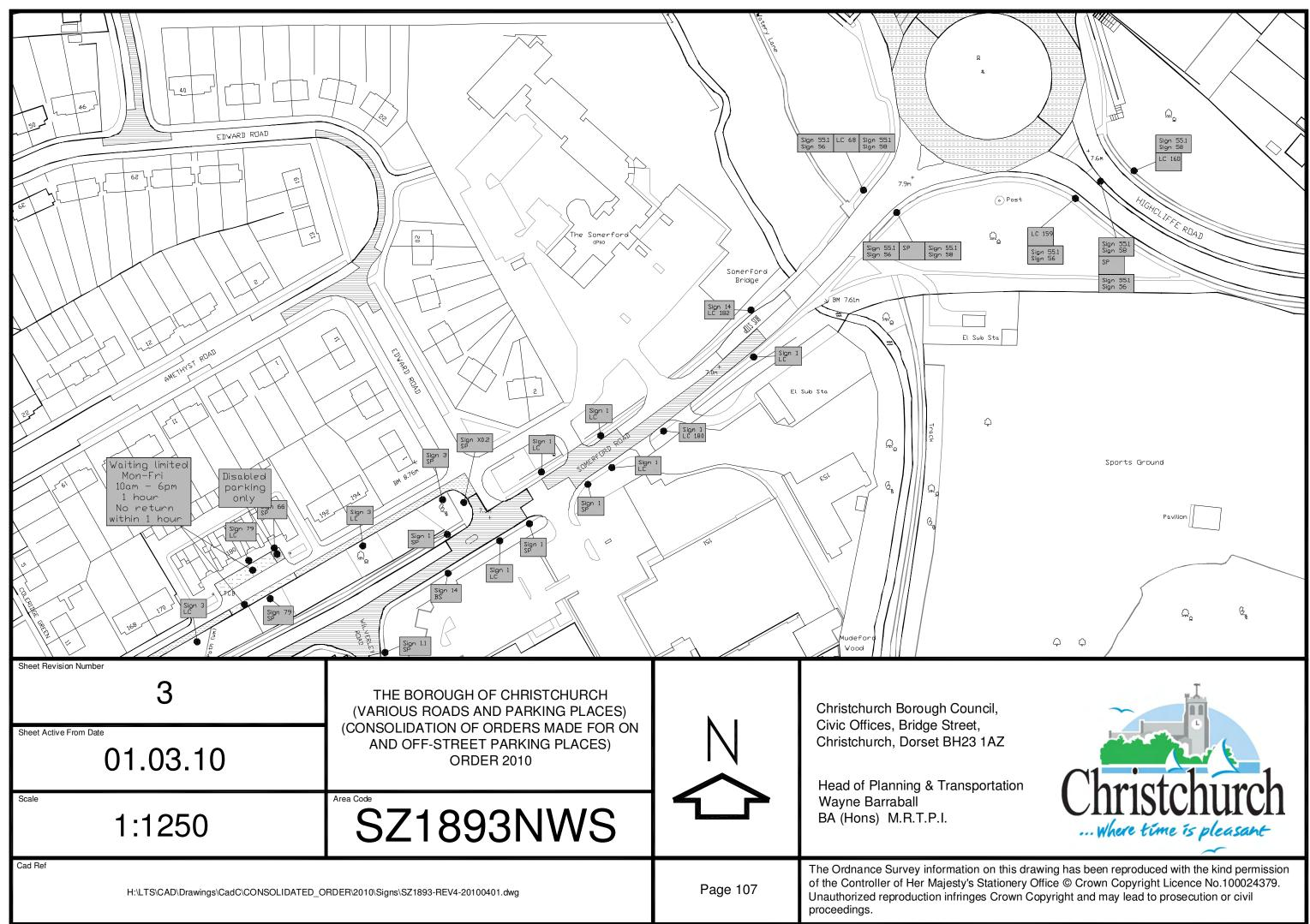


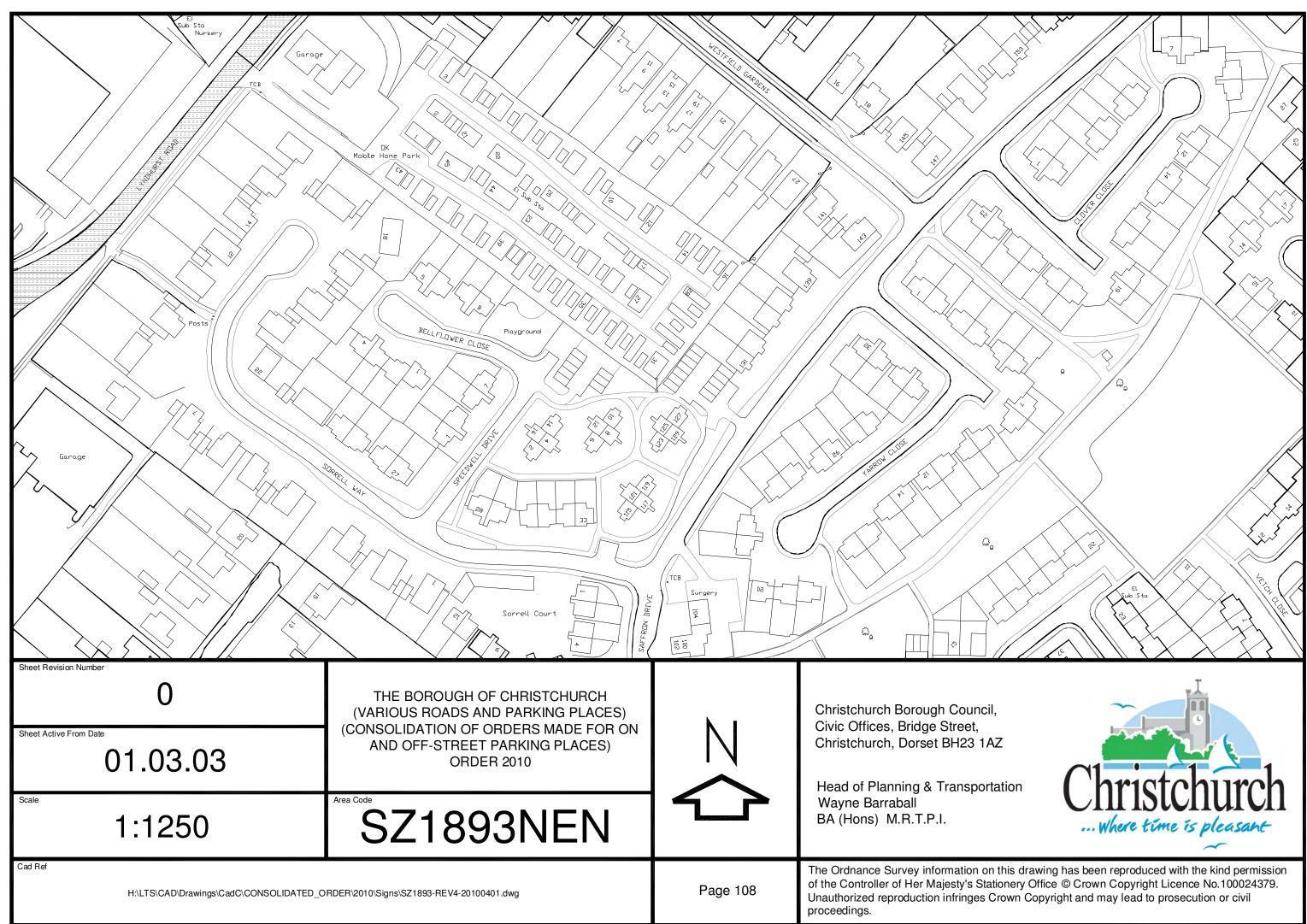


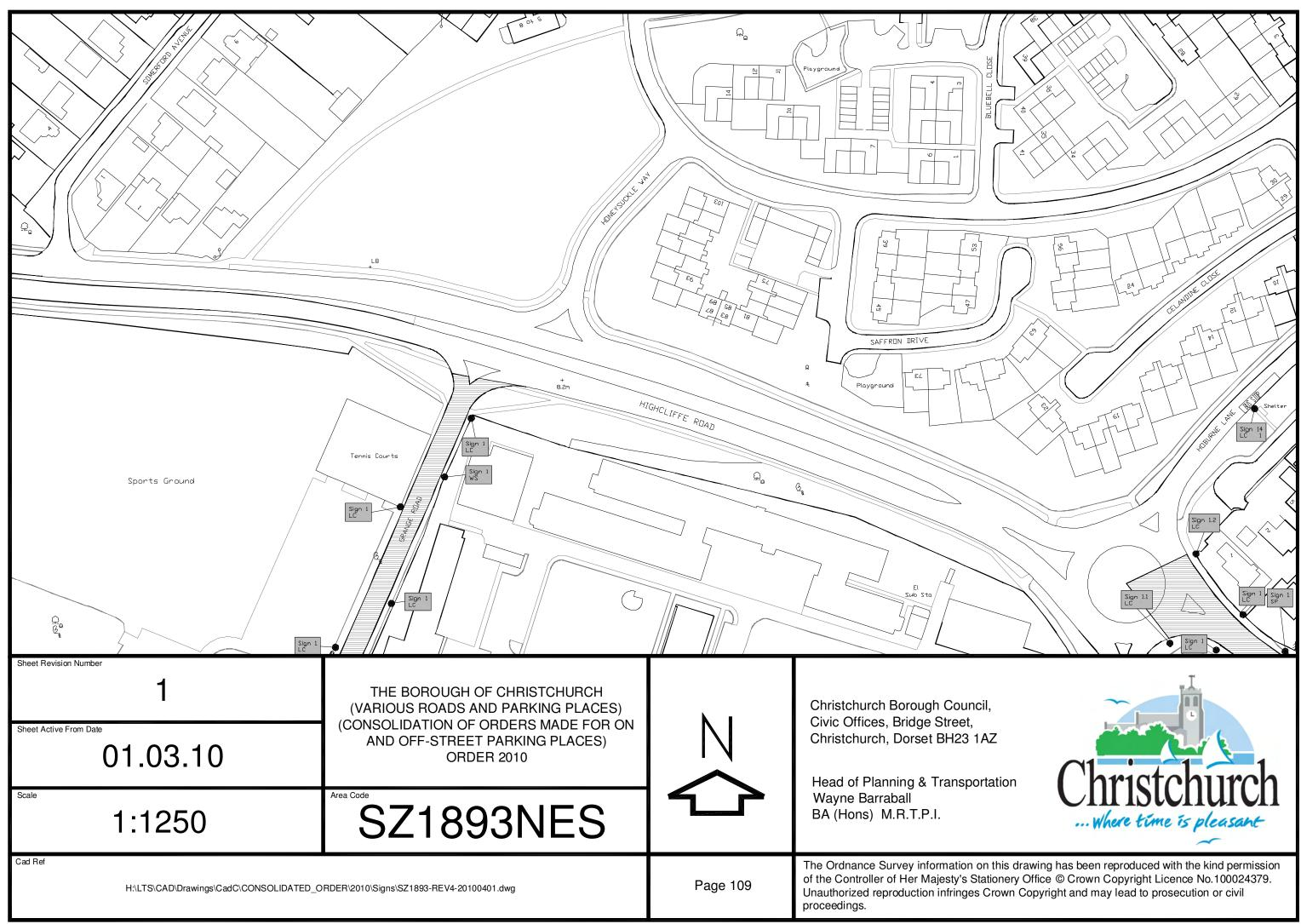


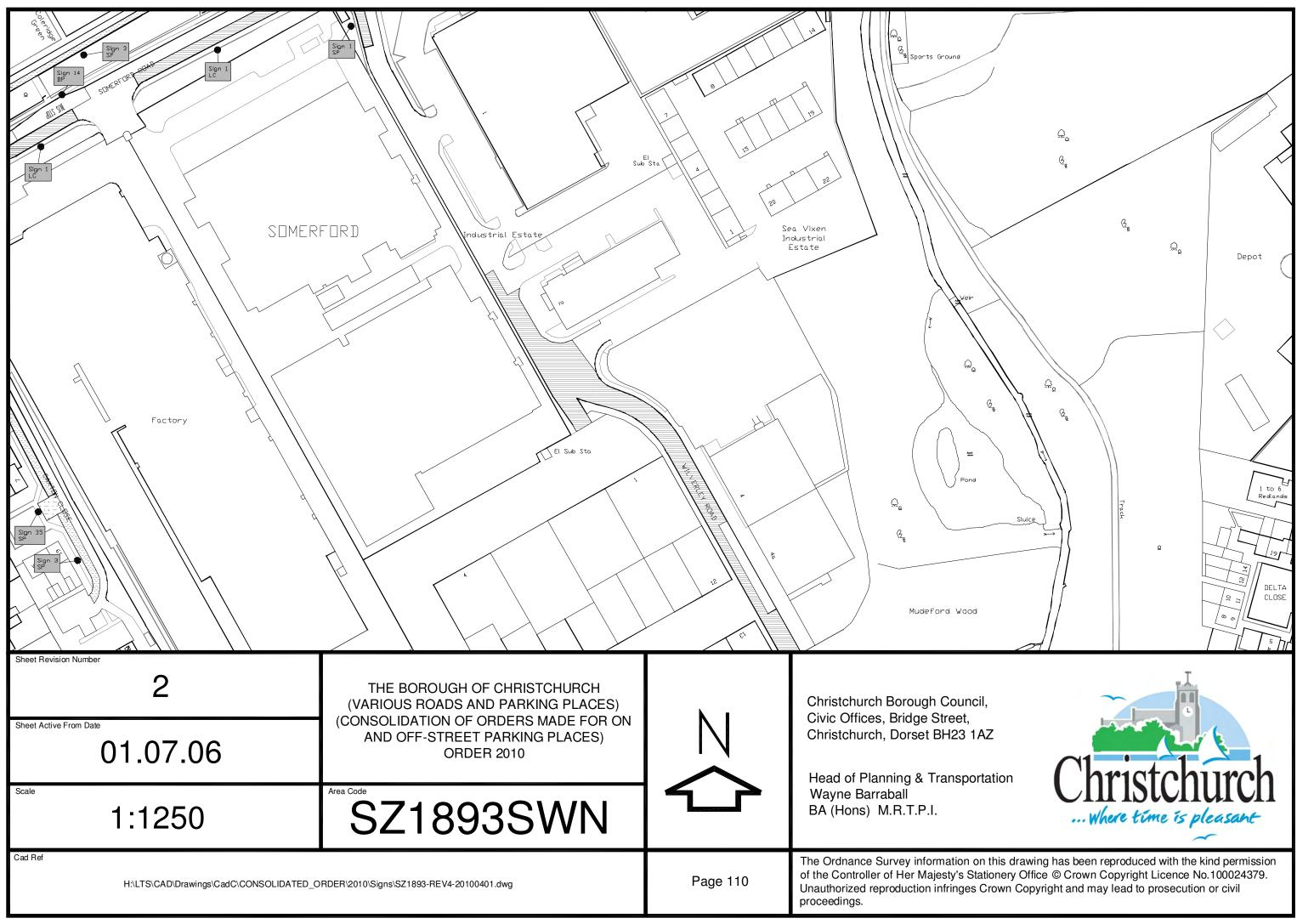
... Where time is pleasant

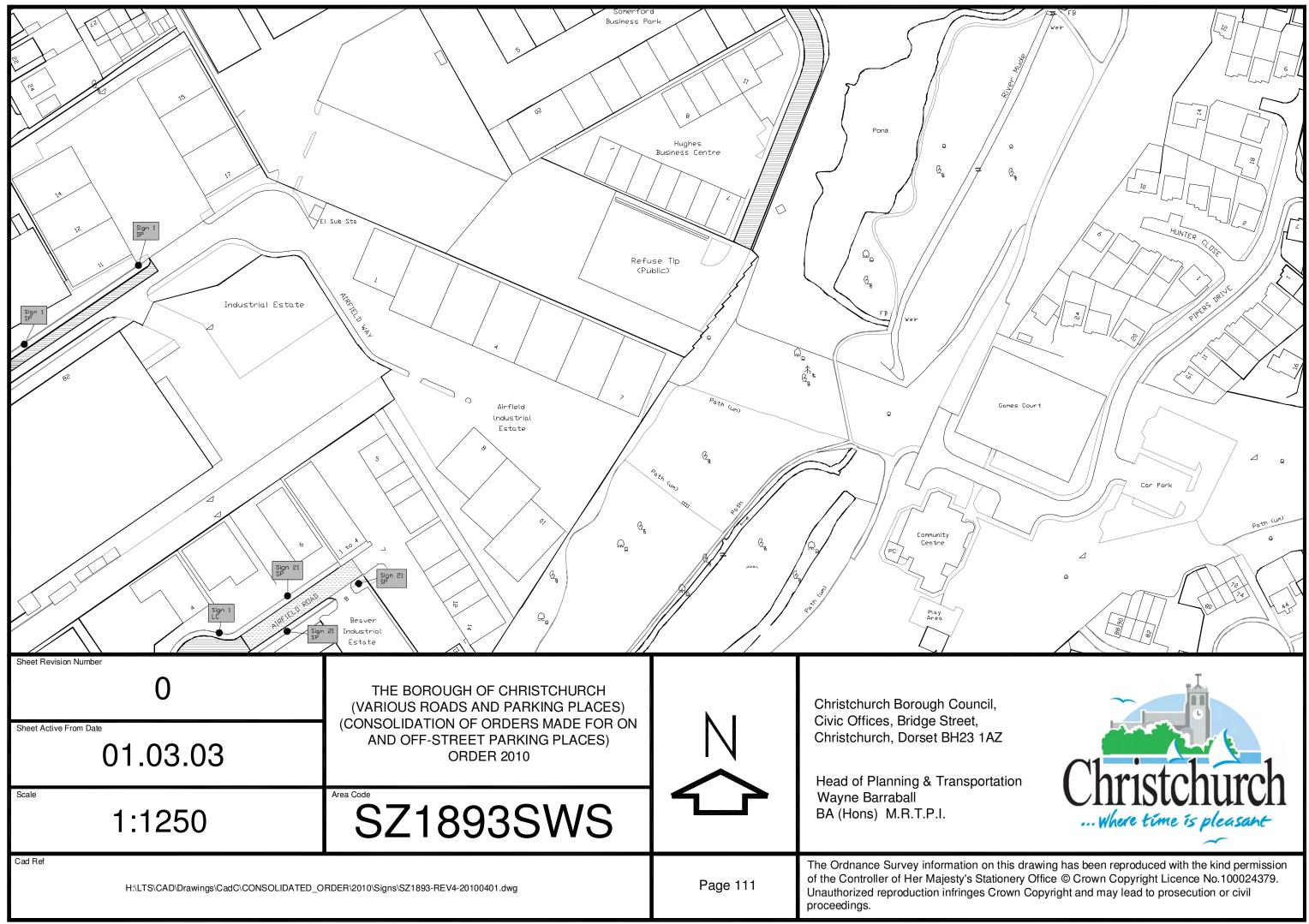


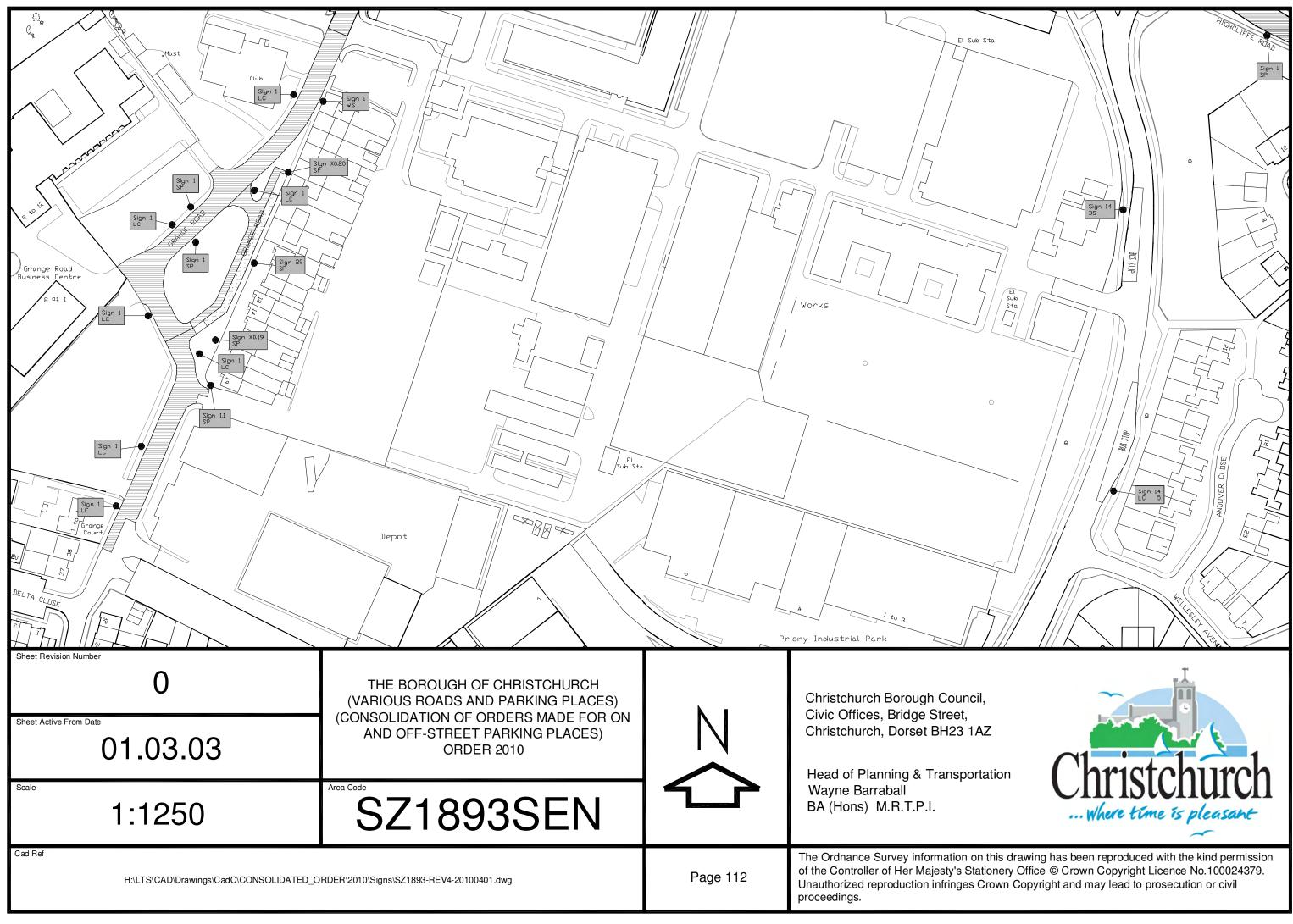


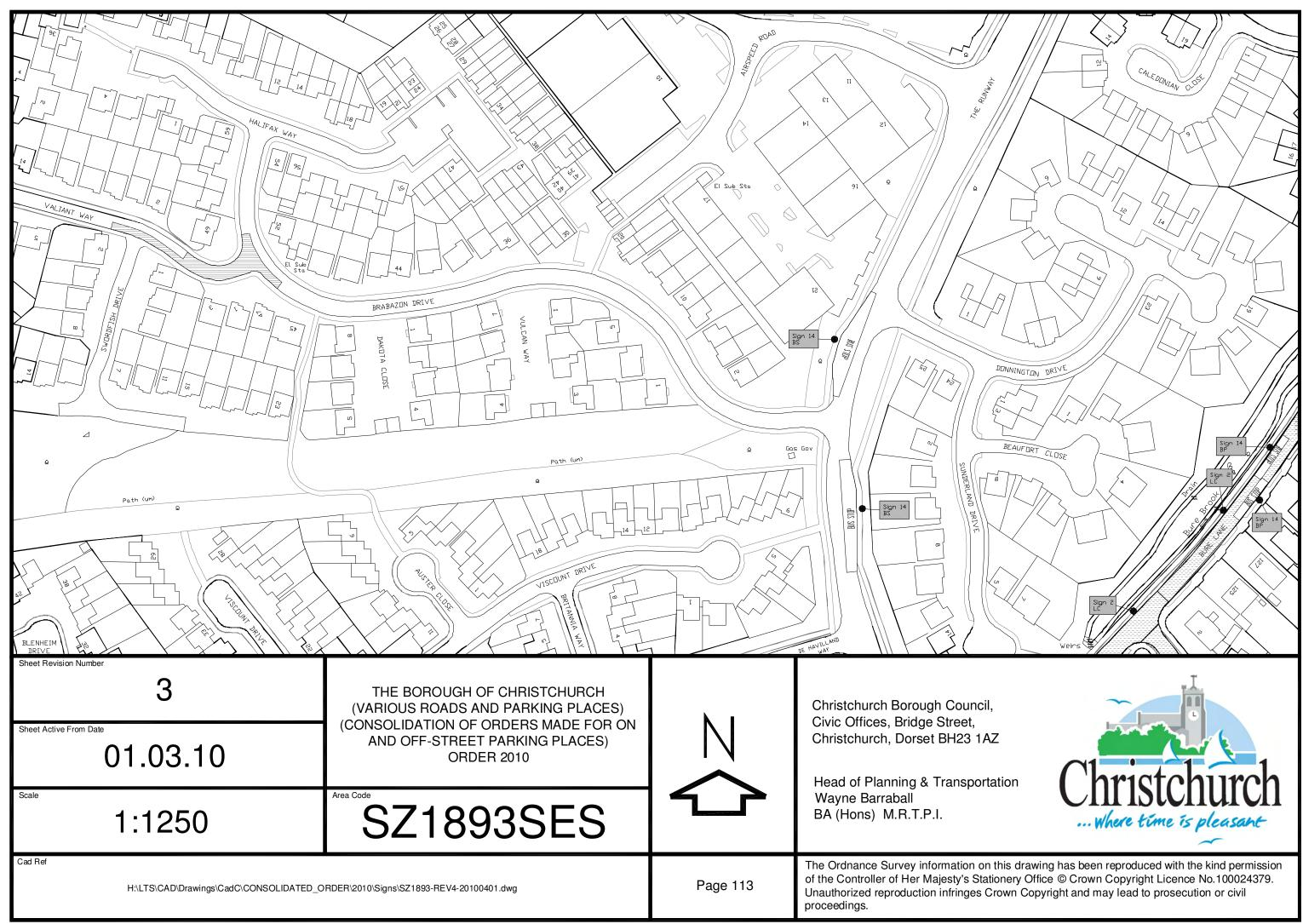




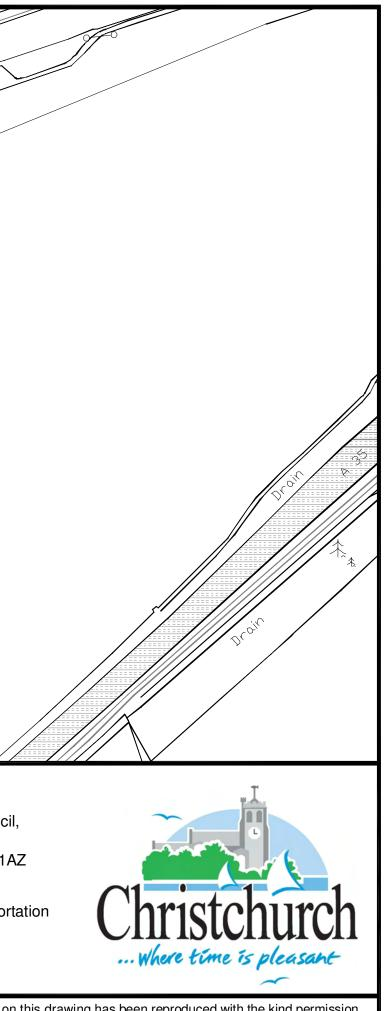




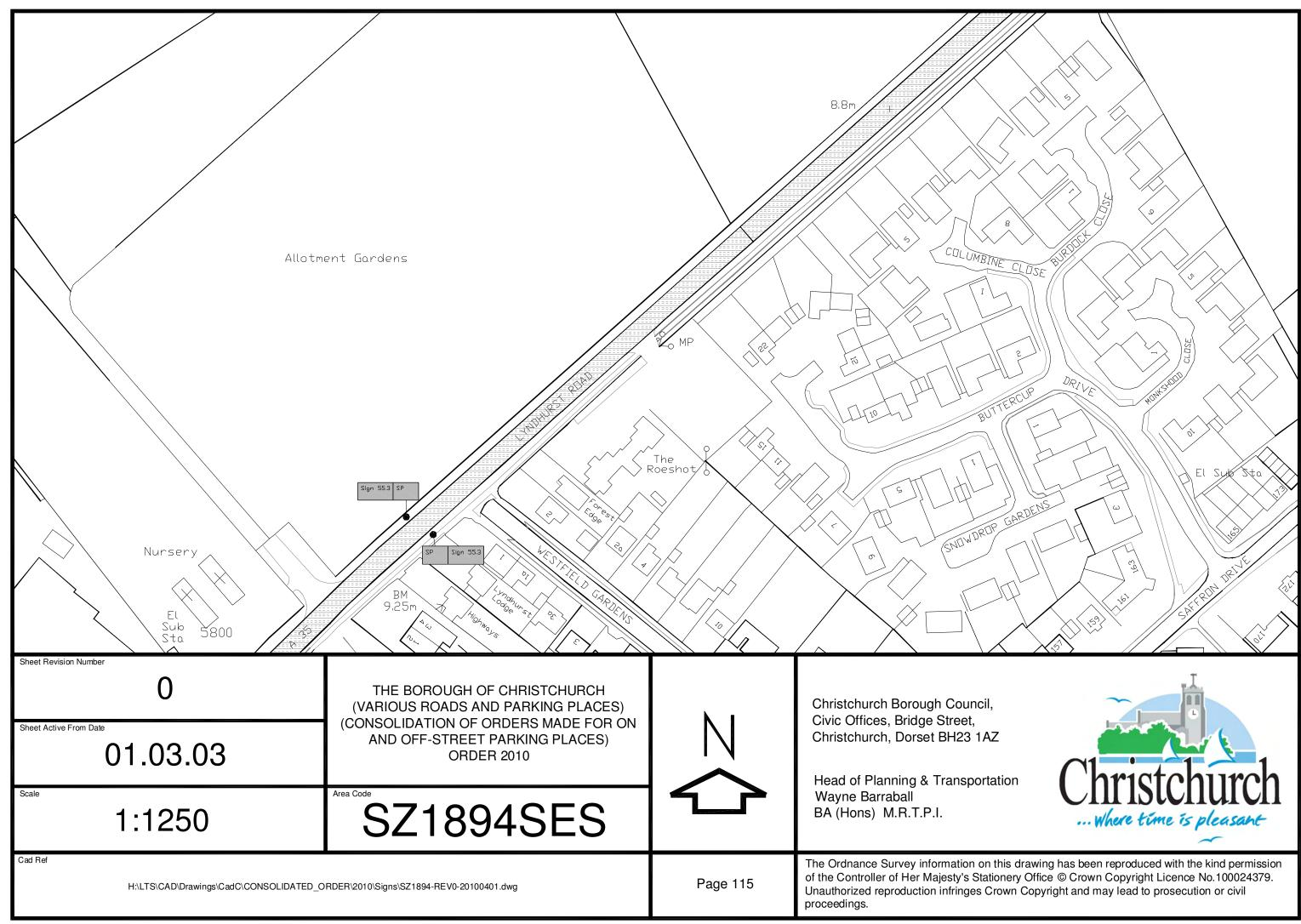


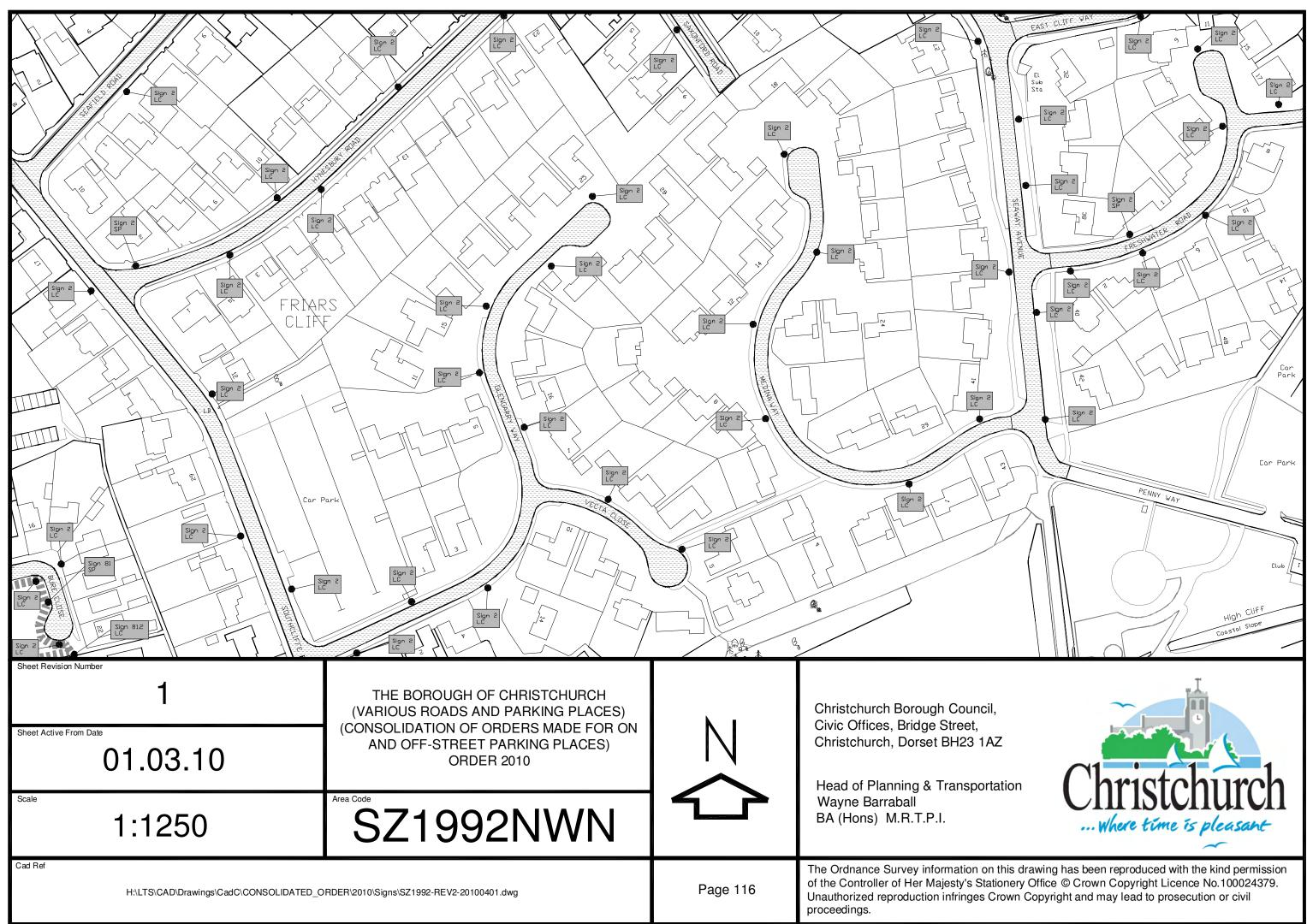


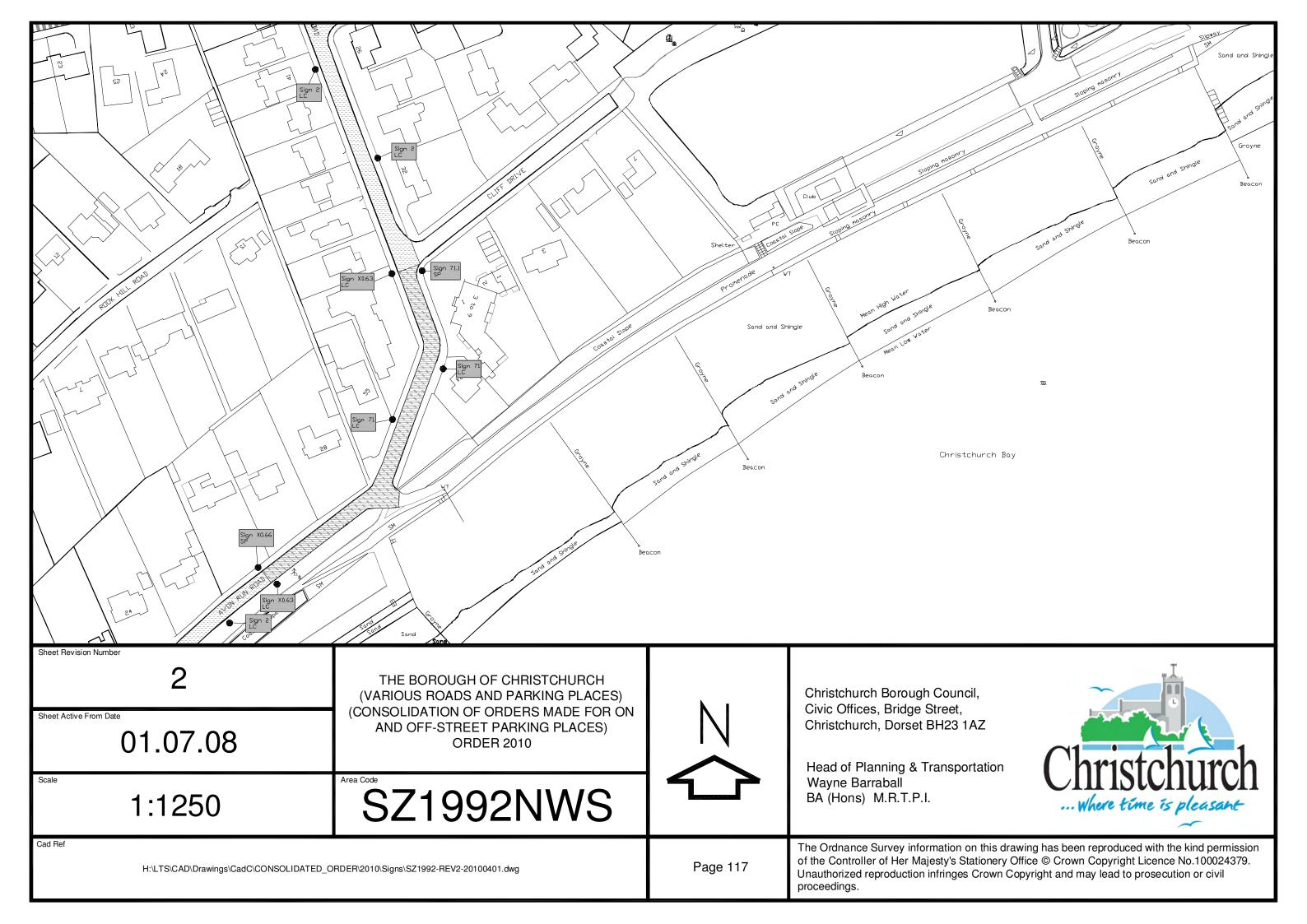
| | EL SUD STO | | MP 102 0 0 |
|--|---|----------|--|
| Sheet Revision Number | THE BOROUGH OF CHRISTCHURCH (VARIOUS ROADS AND PARKING PLACES) (CONSOLIDATION OF ORDERS MADE FOR ON | K I | Christchurch Borough Counc Civic Offices, Bridge Street, |
| Sheet Active From Date 01.03.03 | AND OFF-STREET PARKING PLACES) ORDER 2010 | | Christchurch, Dorset BH23 1 Head of Planning & Transpo |
| Scale 1:1250 | Area Code SZ1894SEN | | Wayne Barraball BA (Hons) M.R.T.P.I. |
| Cad Ref H:\LTS\CAD\Drawings\CadC\CONSOLIDATED_C | PRDER\2010\Signs\SZ1894-REV0-20100401.dwg | Page 114 | The Ordnance Survey information of of the Controller of Her Majesty's Si Unauthorized reproduction infringes proceedings. |

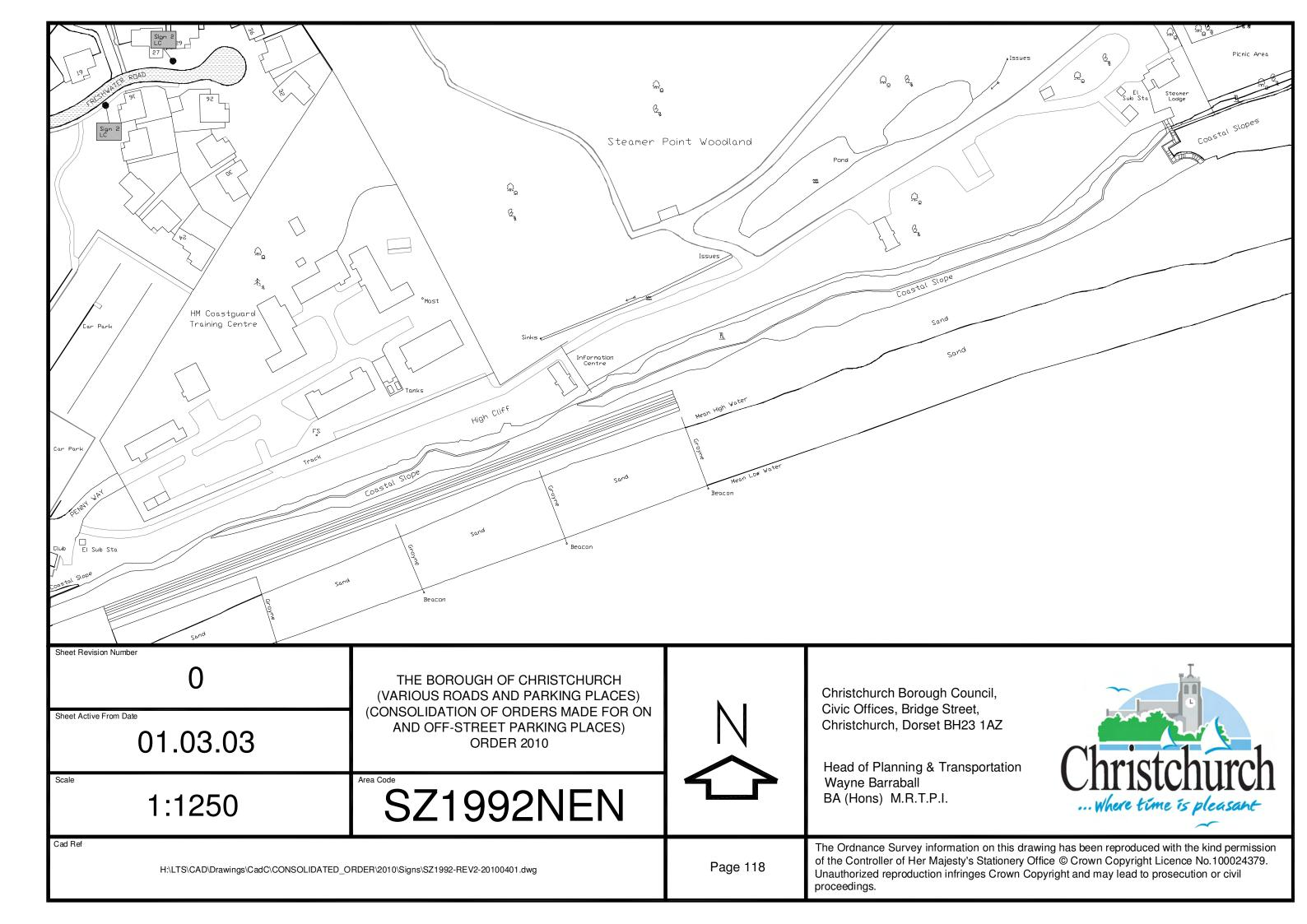


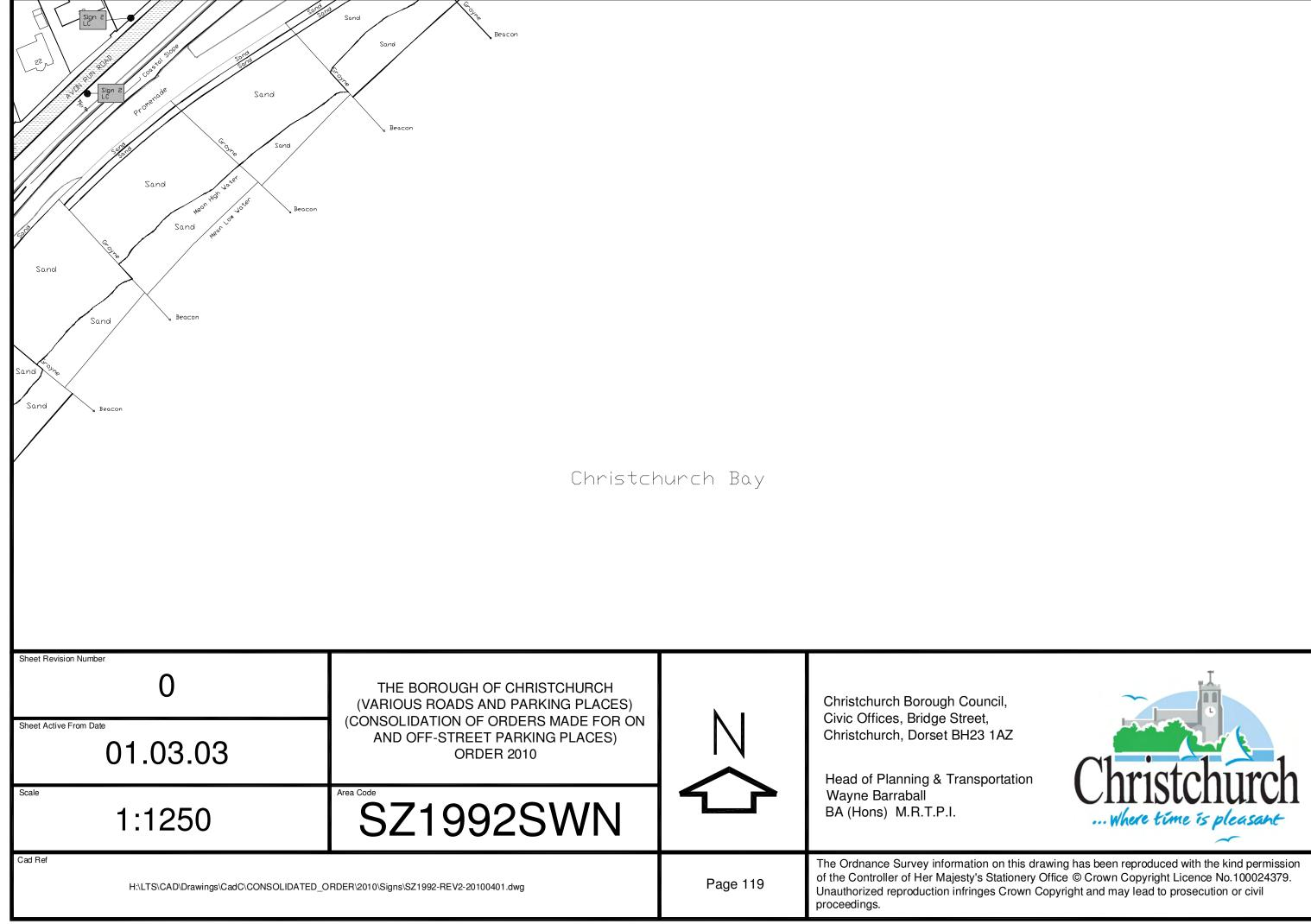
on this drawing has been reproduced with the kind permission Stationery Office © Crown Copyright Licence No.100024379. s Crown Copyright and may lead to prosecution or civil



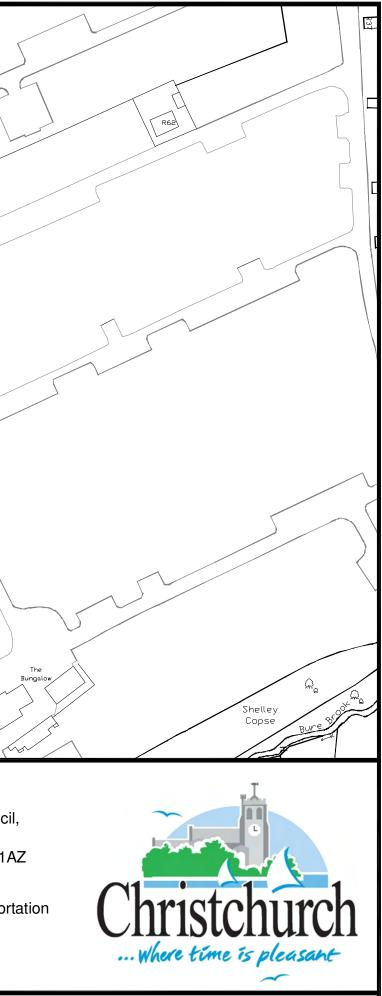




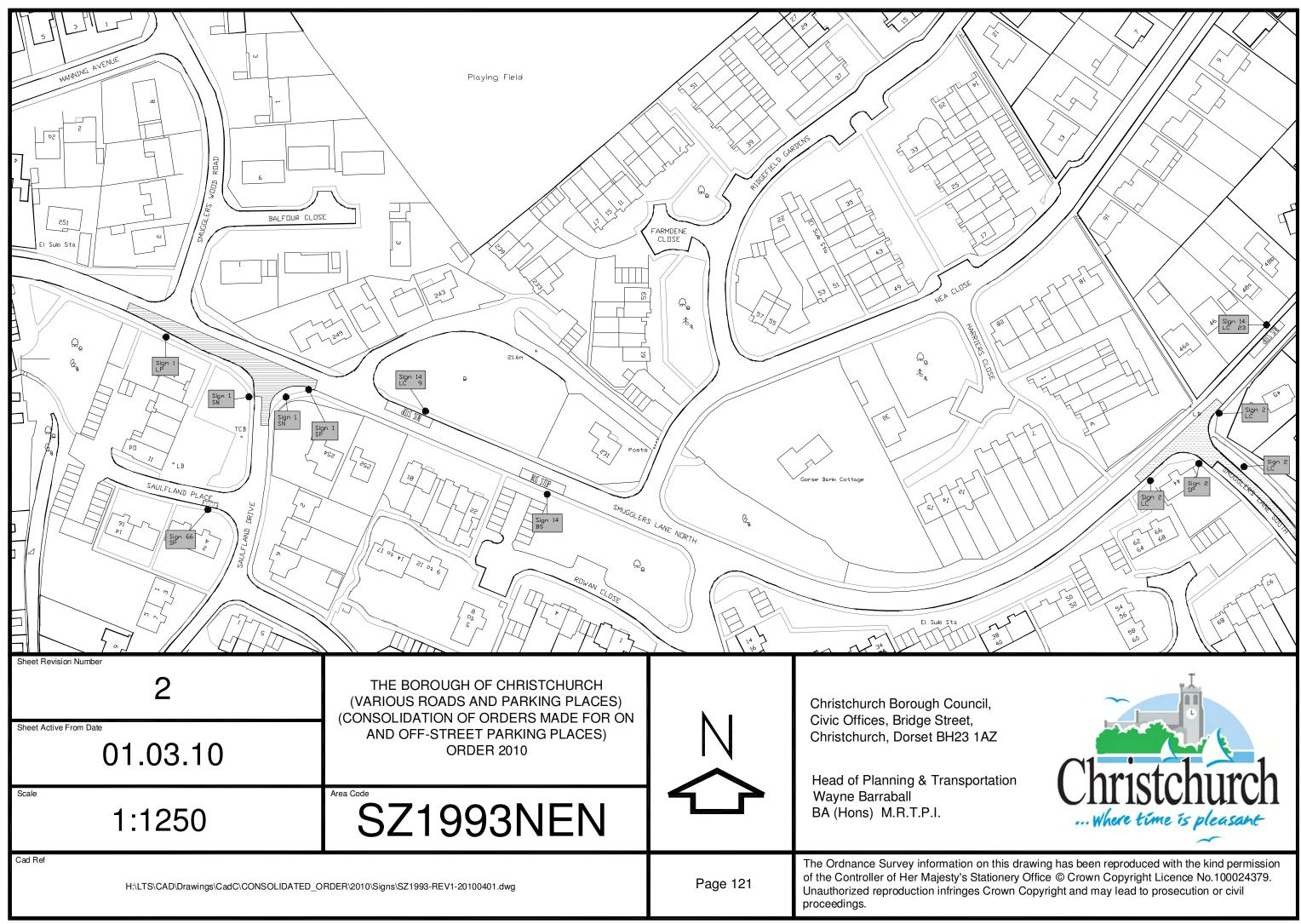


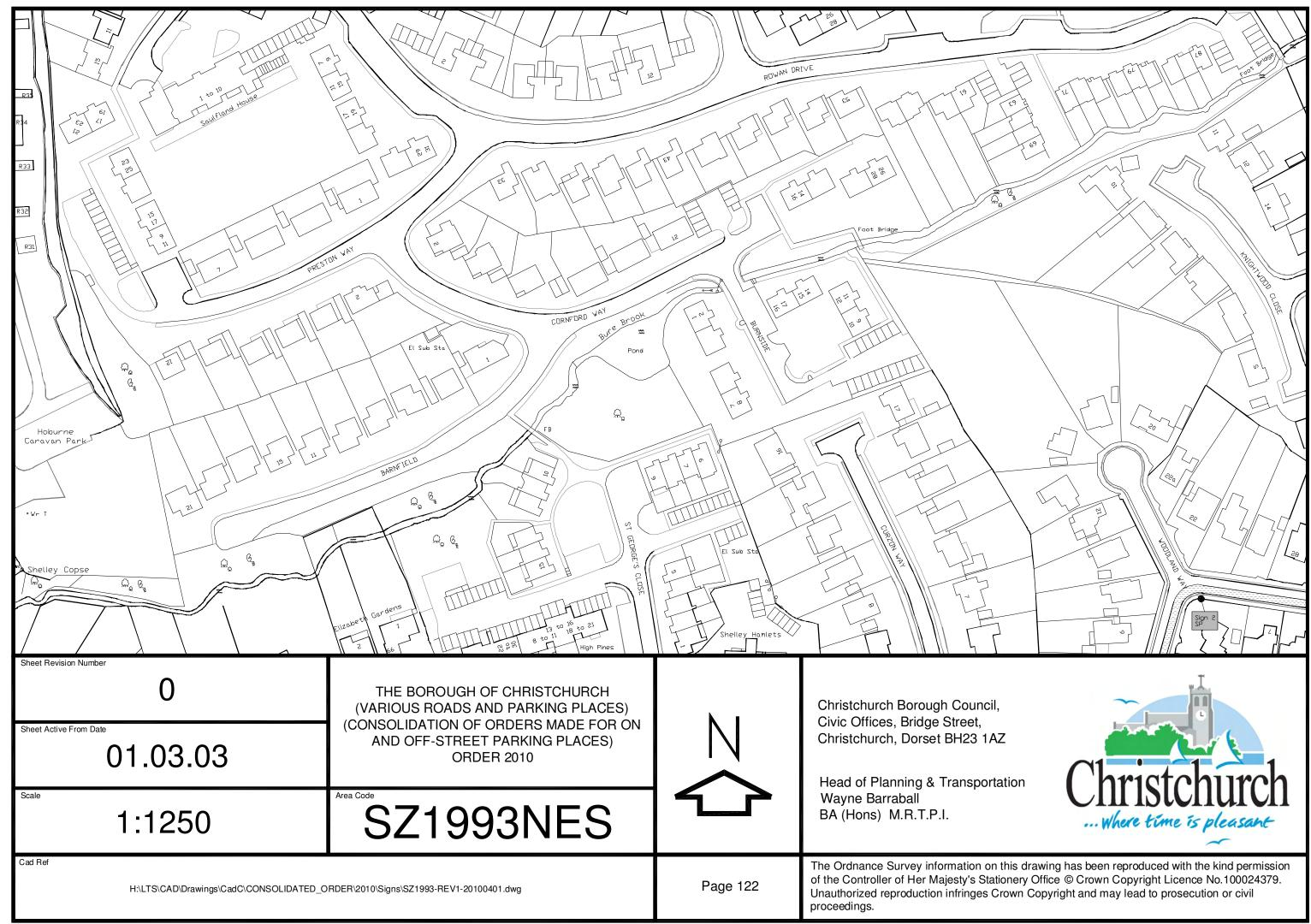


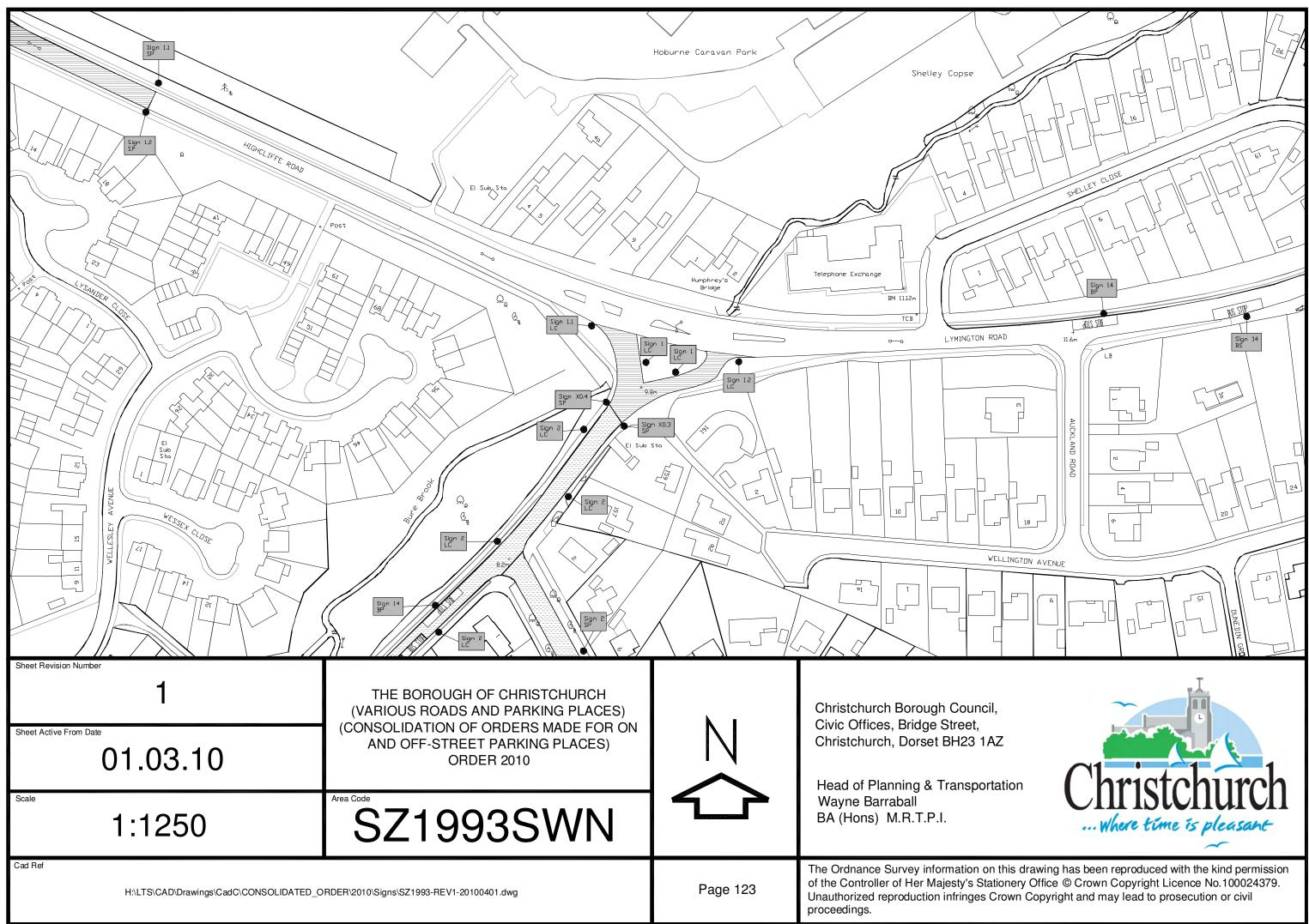
| Play Gas 1.3 Area Sov 1.3 Bp 14 | | Hoburne Caravan Park | |
|--|---|----------------------------|--|
| | | | El Sub Sta |
| Sheet Revision Number 1 Sheet Active From Date 01.03.10 | THE BOROUGH OF CHRISTCHURCH (VARIOUS ROADS AND PARKING PLACES) (CONSOLIDATION OF ORDERS MADE FOR ON AND OFF-STREET PARKING PLACES) ORDER 2010 | N | Christchurch Borough Cound Civic Offices, Bridge Street, Christchurch, Dorset BH23 1 |
| ^{Scale} 1:1250 | Area Code SZ1993NWS | | Head of Planning & Transpo Wayne Barraball BA (Hons) M.R.T.P.I. |
| Cad Ref H:\LTS\CAD\Drawings\CadC\CONSOLIDATED_C | - DRDER\2010\Signs\SZ1993-REV1-20100401.dwg | Page 120 | The Ordnance Survey information of of the Controller of Her Majesty's Si Unauthorized reproduction infringes proceedings. |

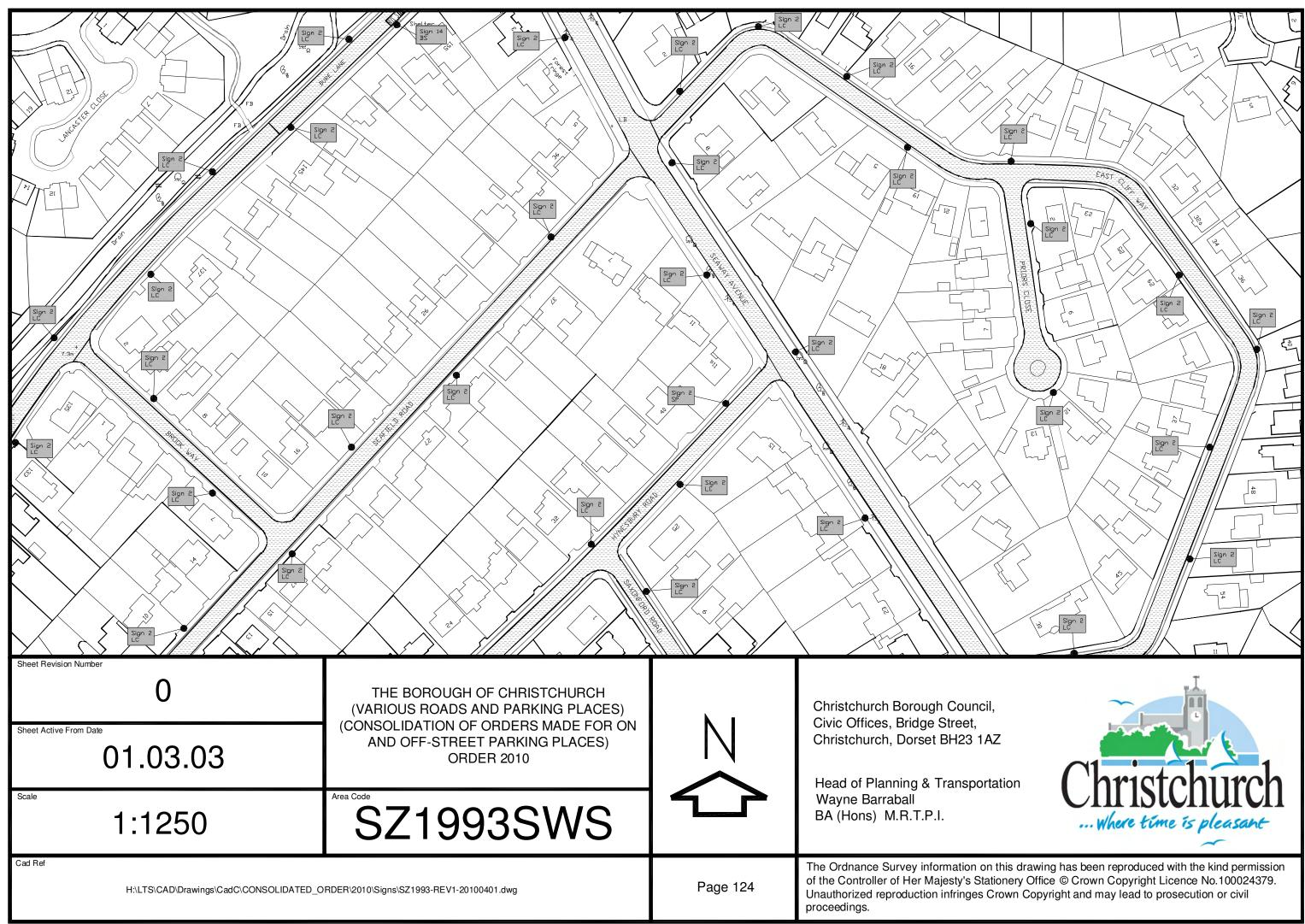


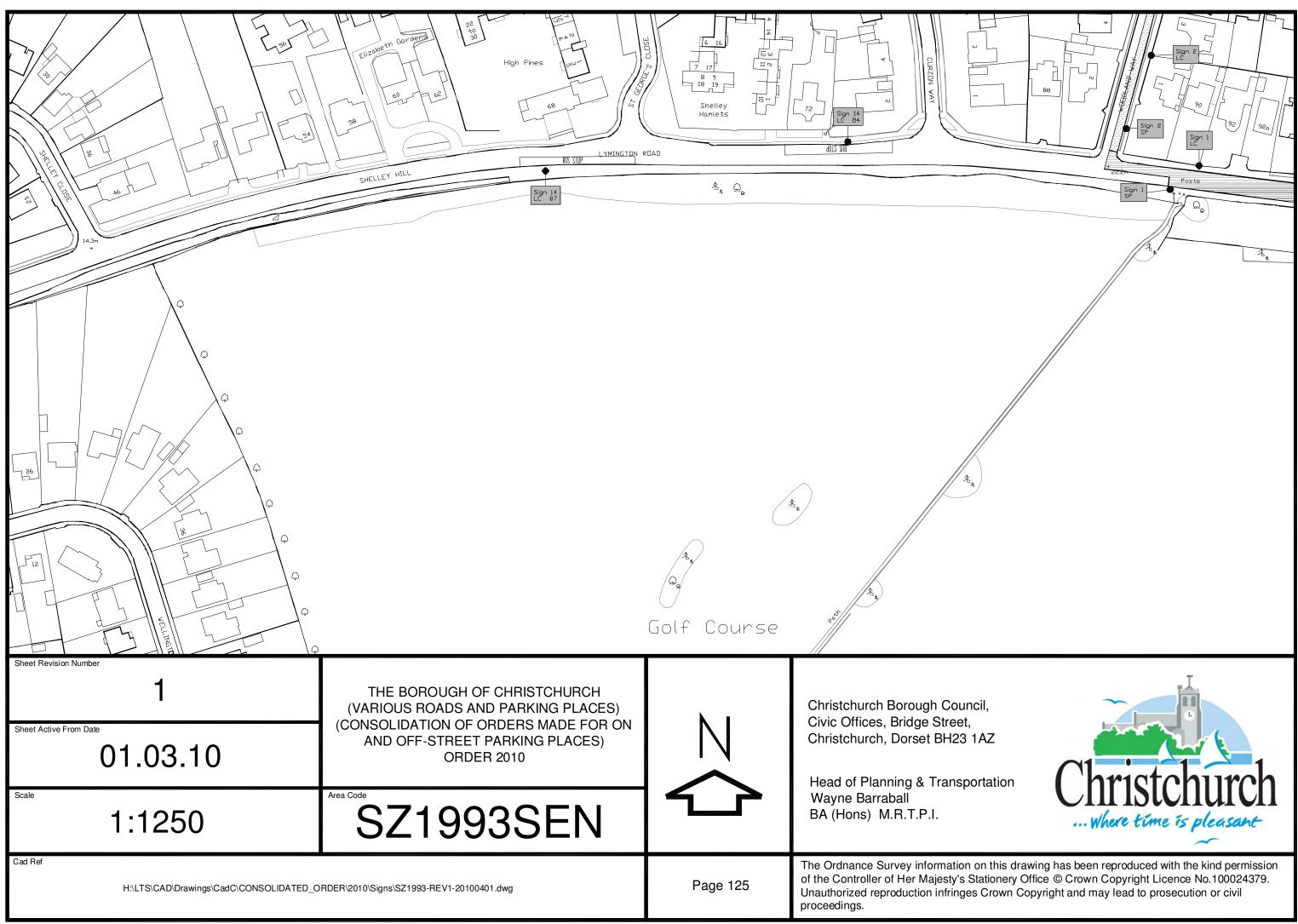
on this drawing has been reproduced with the kind permission Stationery Office © Crown Copyright Licence No.100024379. s Crown Copyright and may lead to prosecution or civil

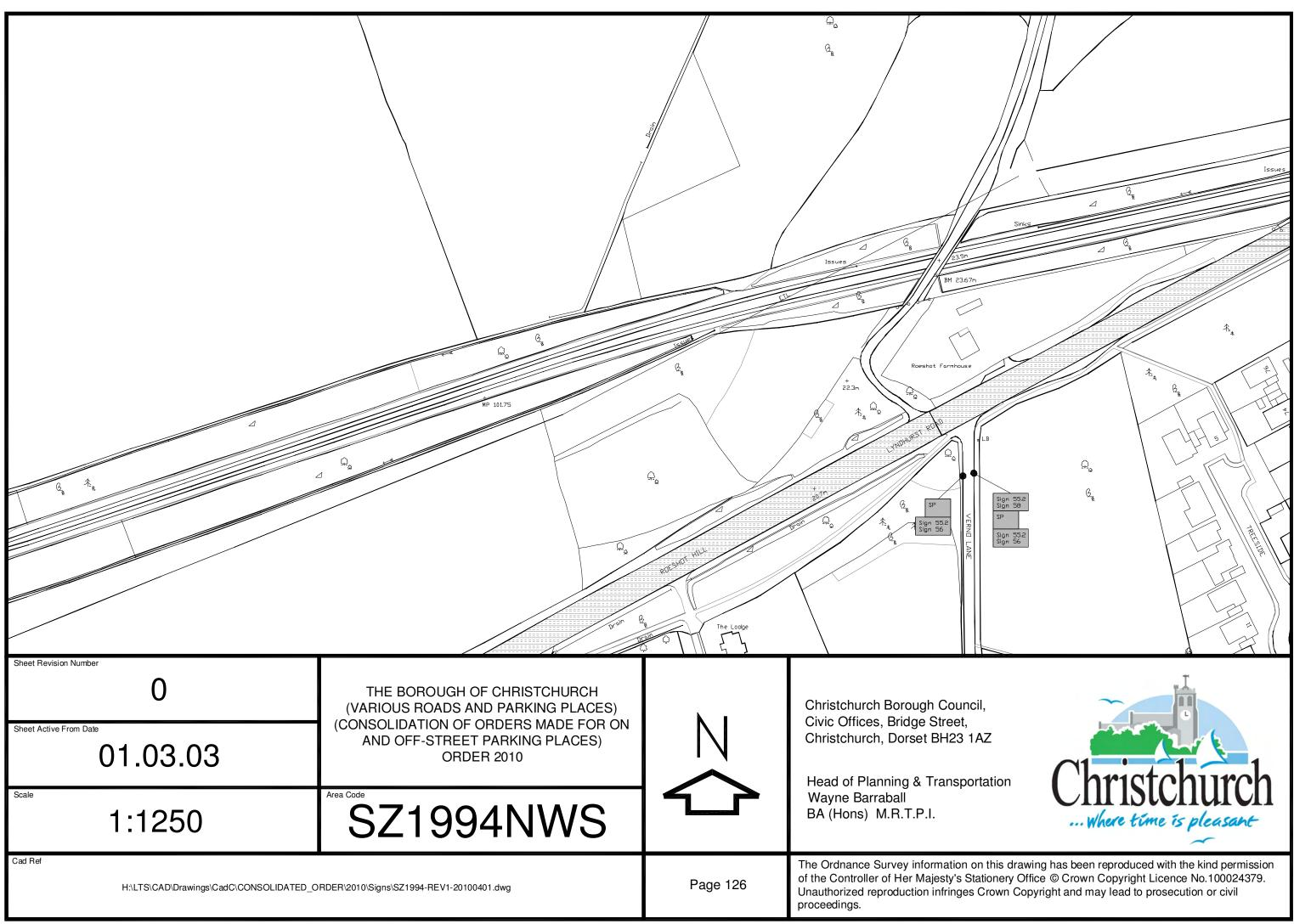


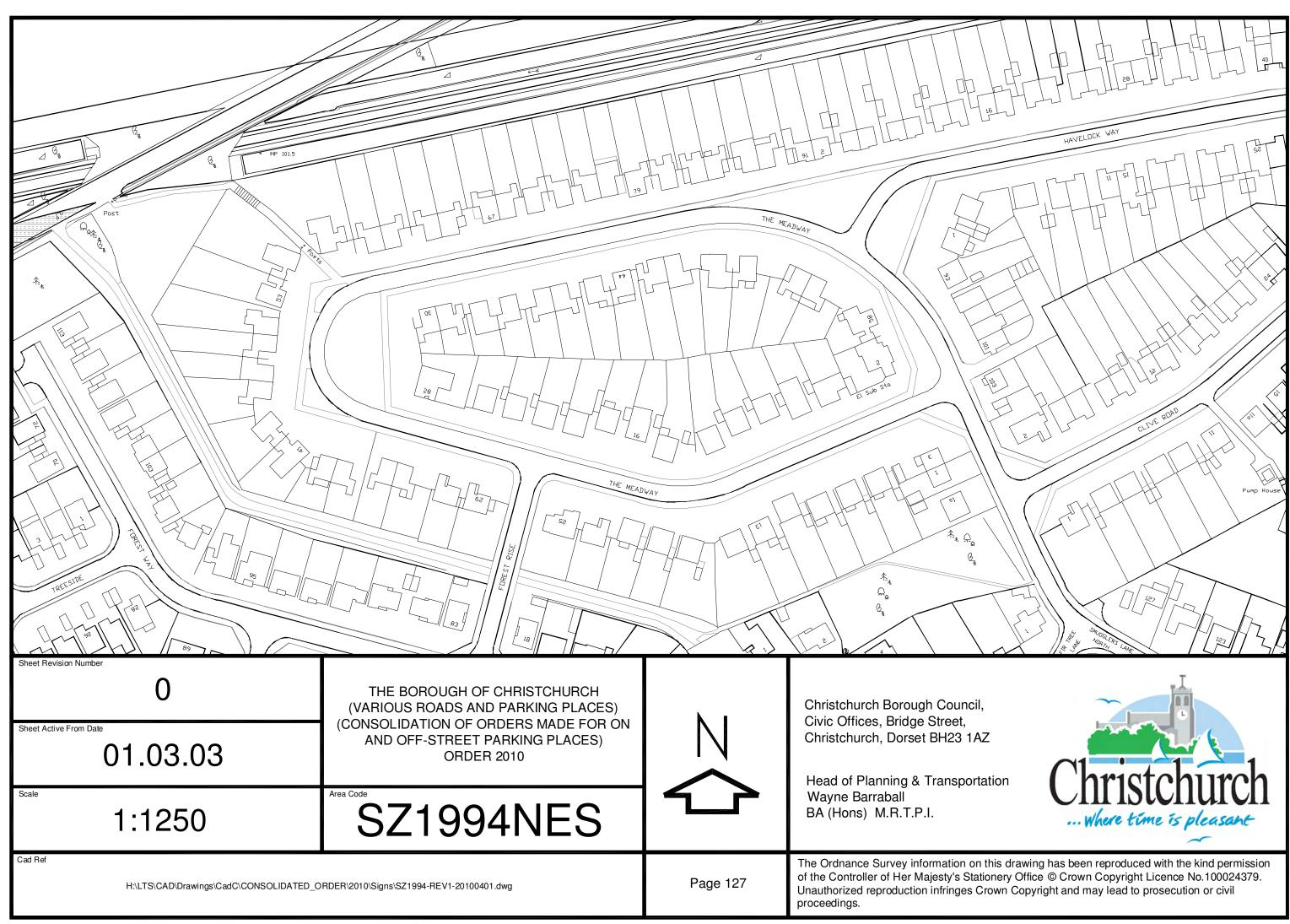








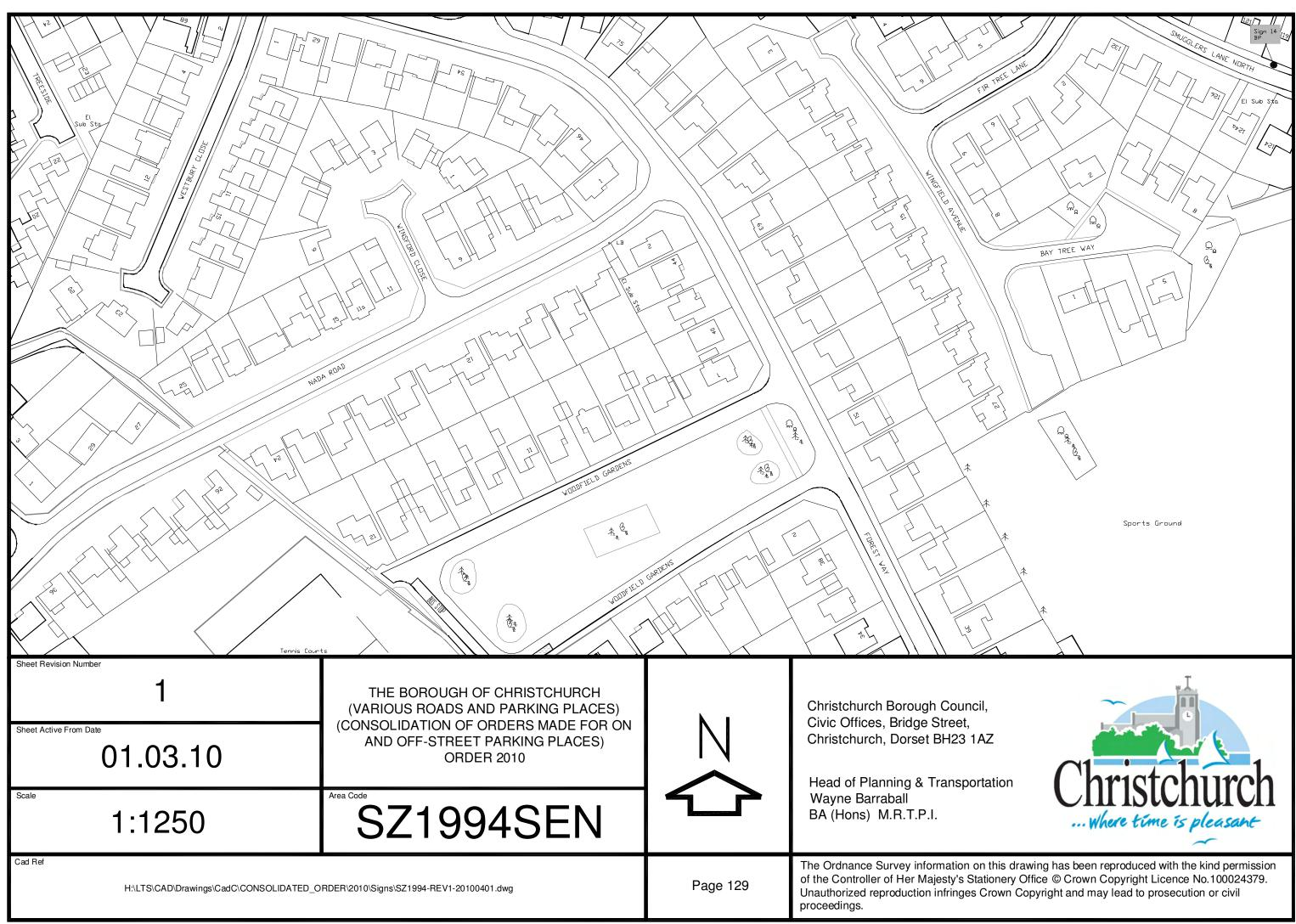


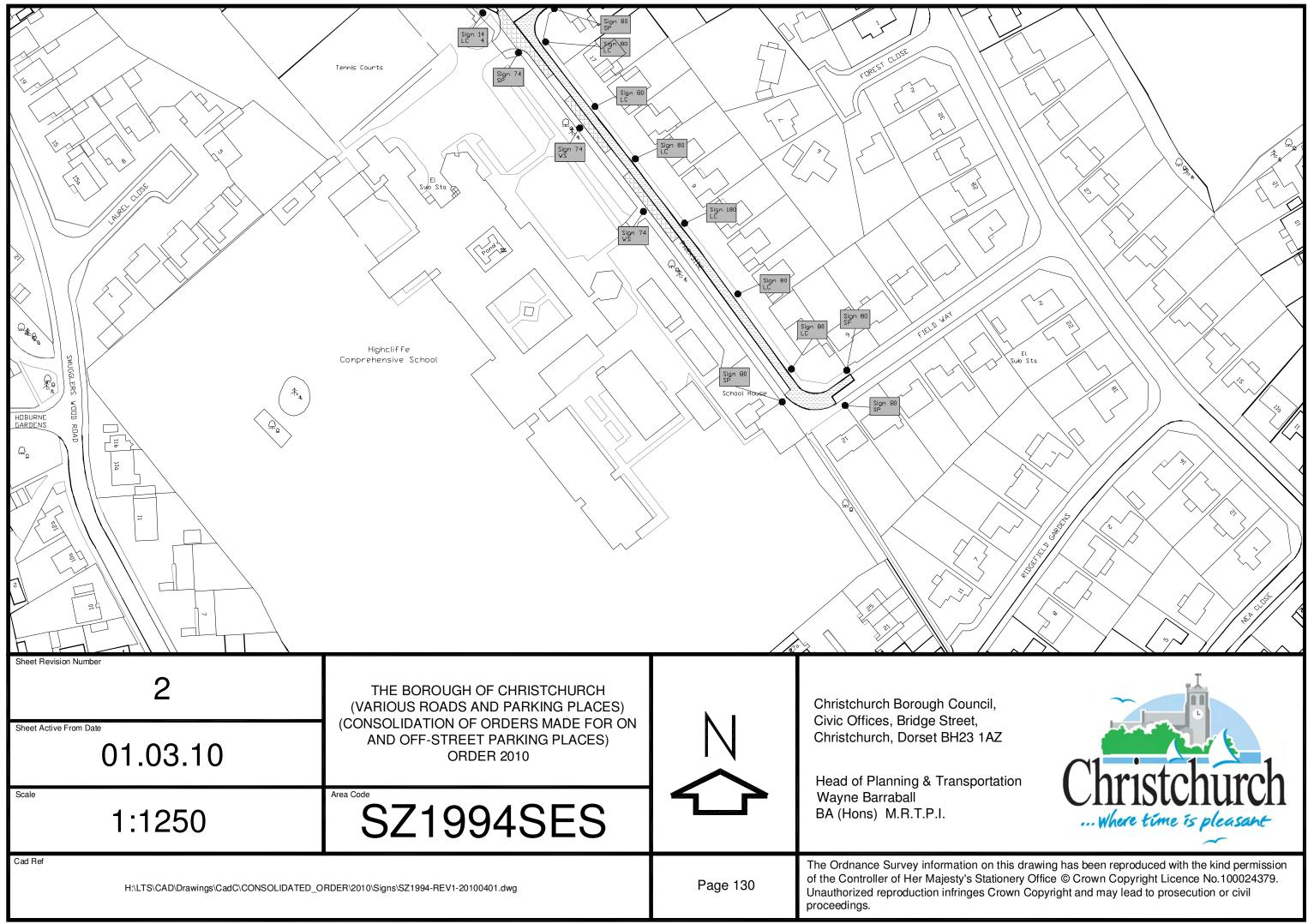


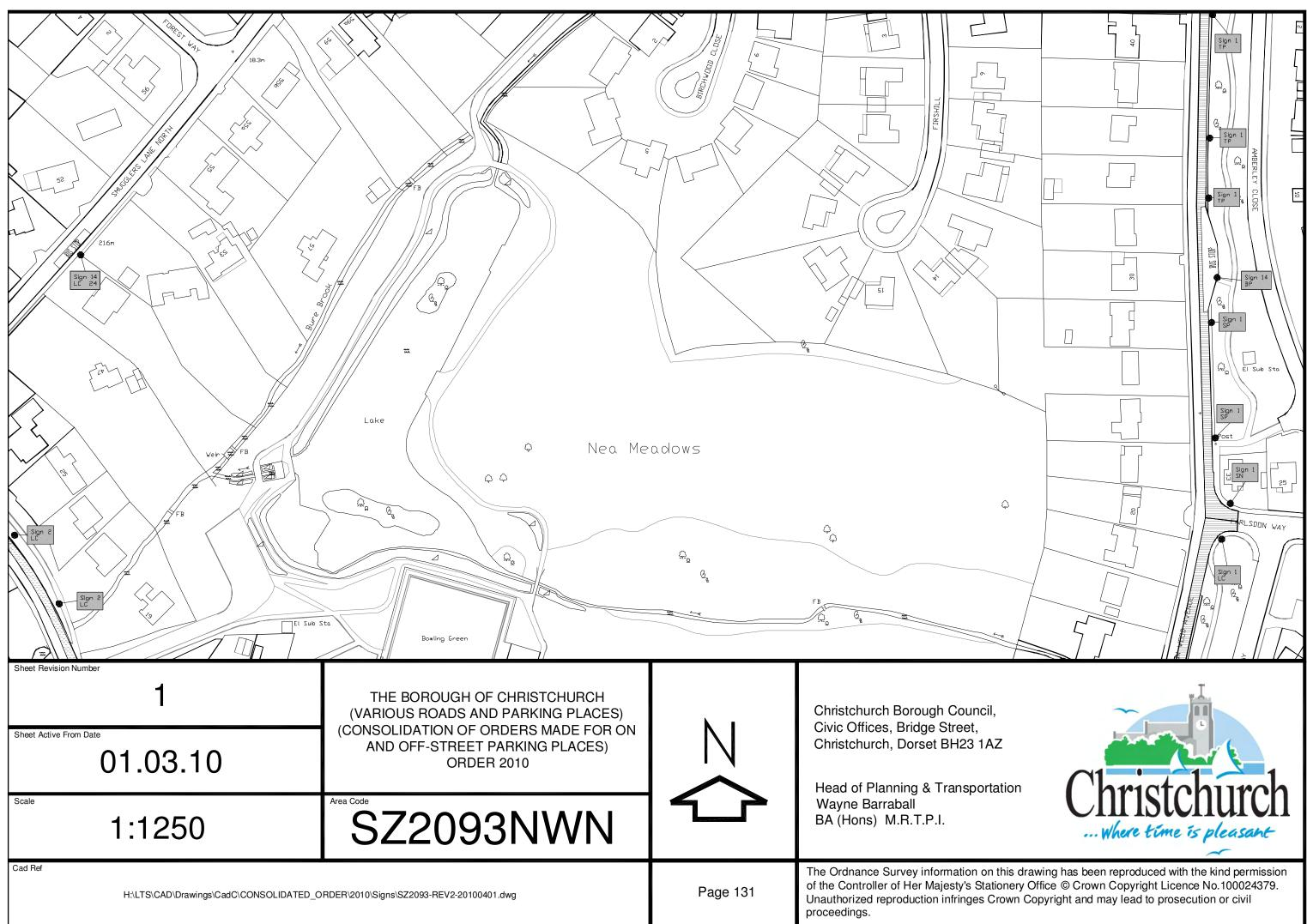
| | The Track | A Pillar BM 1852n Pond Pond Pond Ca Pond Ca Pond Ca Ca Ca Ca Ca Ca Ca Ca Ca Ca | Verno Farm House Tower House Verno House South |
|--|---|---|--|
| Sheet Revision Number O Sheet Active From Date | THE BOROUGH OF CHRISTCHURCH (VARIOUS ROADS AND PARKING PLACES) (CONSOLIDATION OF ORDERS MADE FOR ON | N I | Christchurch Borough Counc Civic Offices, Bridge Street, |
| Sheet Active From Date 01.03.03 | AND OFF-STREET PARKING PLACES) ORDER 2010 | | Christchurch, Dorset BH23 1 Head of Planning & Transpo |
| ^{Scale} 1:1250 | Area Code SZ1994SWN | | Wayne Barraball BA (Hons) M.R.T.P.I. |
| Cad Ref H:\LTS\CAD\Drawings\CadC\CONSOLIDATED_O | RDER\2010\Signs\SZ1994-REV1-20100401.dwg | Page 128 | The Ordnance Survey information of of the Controller of Her Majesty's St Unauthorized reproduction infringes proceedings. |

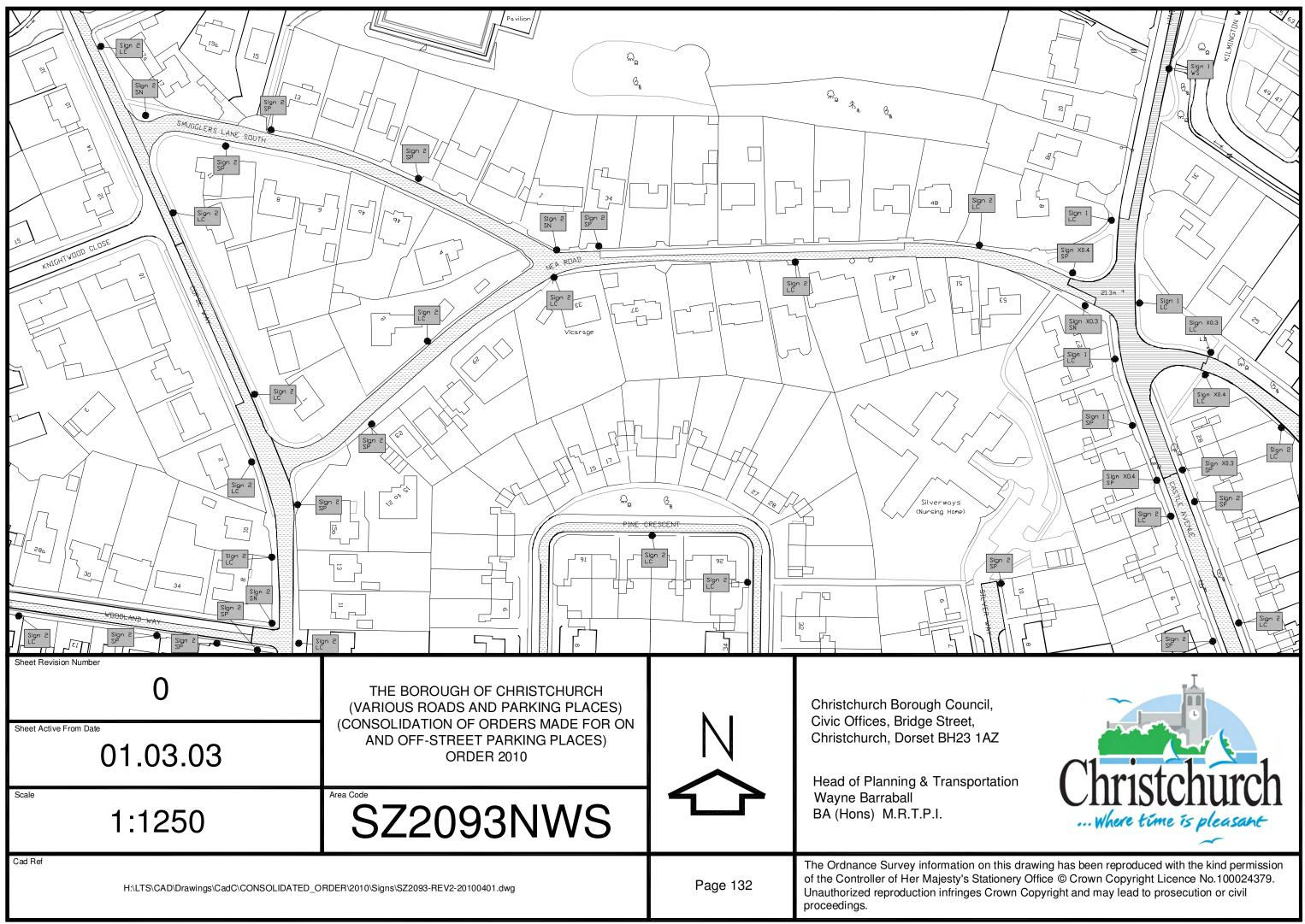


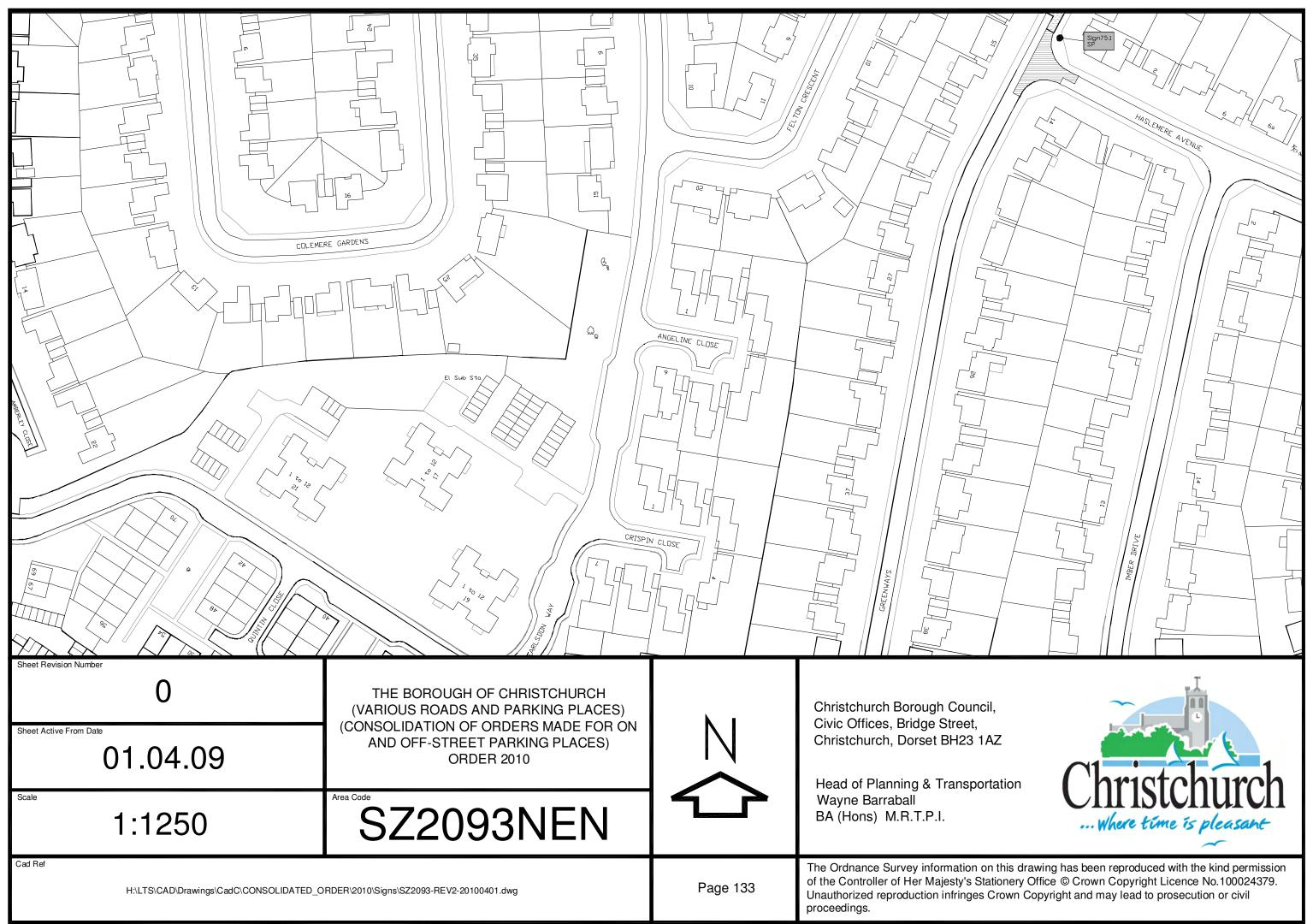
on this drawing has been reproduced with the kind permission Stationery Office © Crown Copyright Licence No.100024379. s Crown Copyright and may lead to prosecution or civil

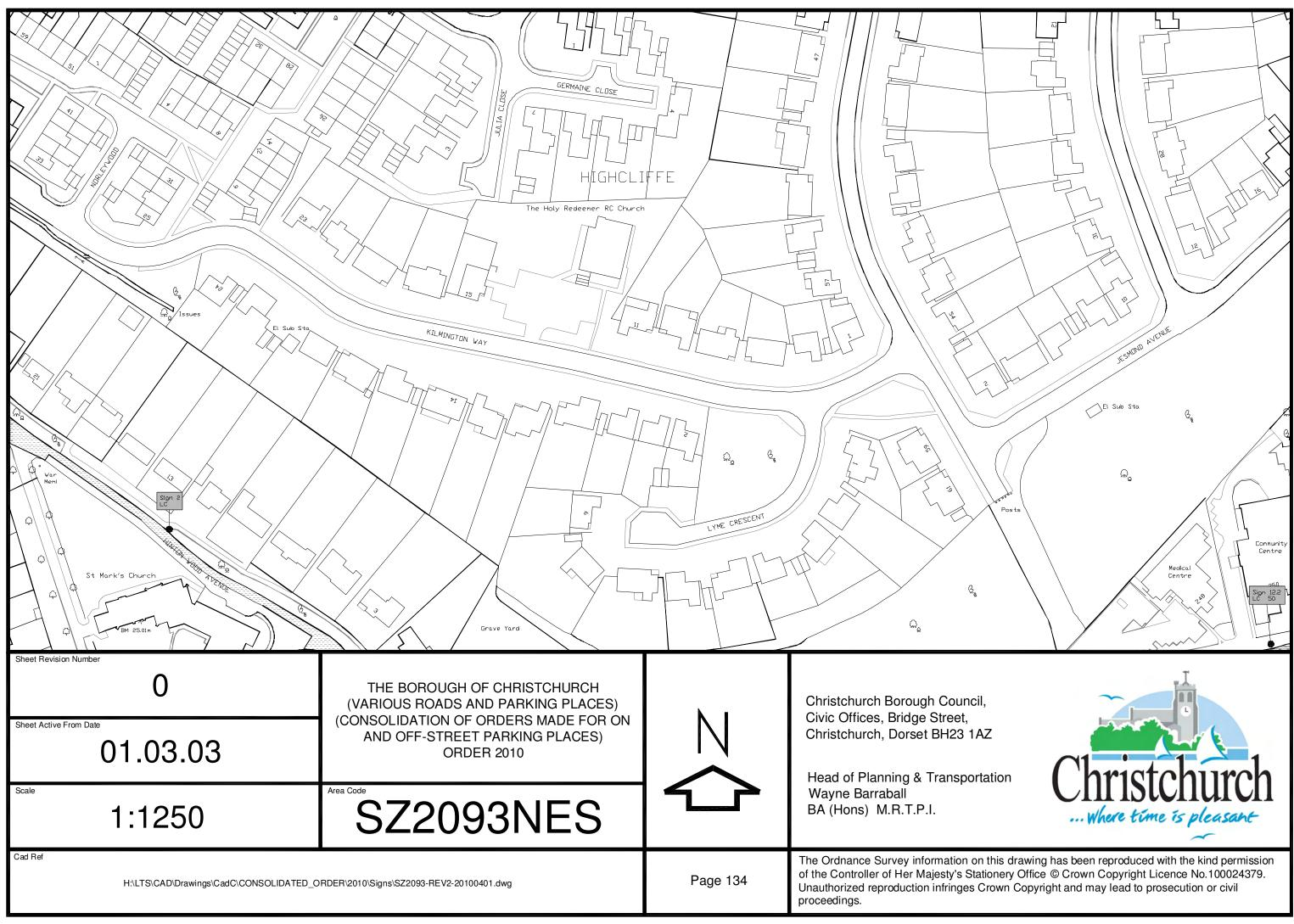


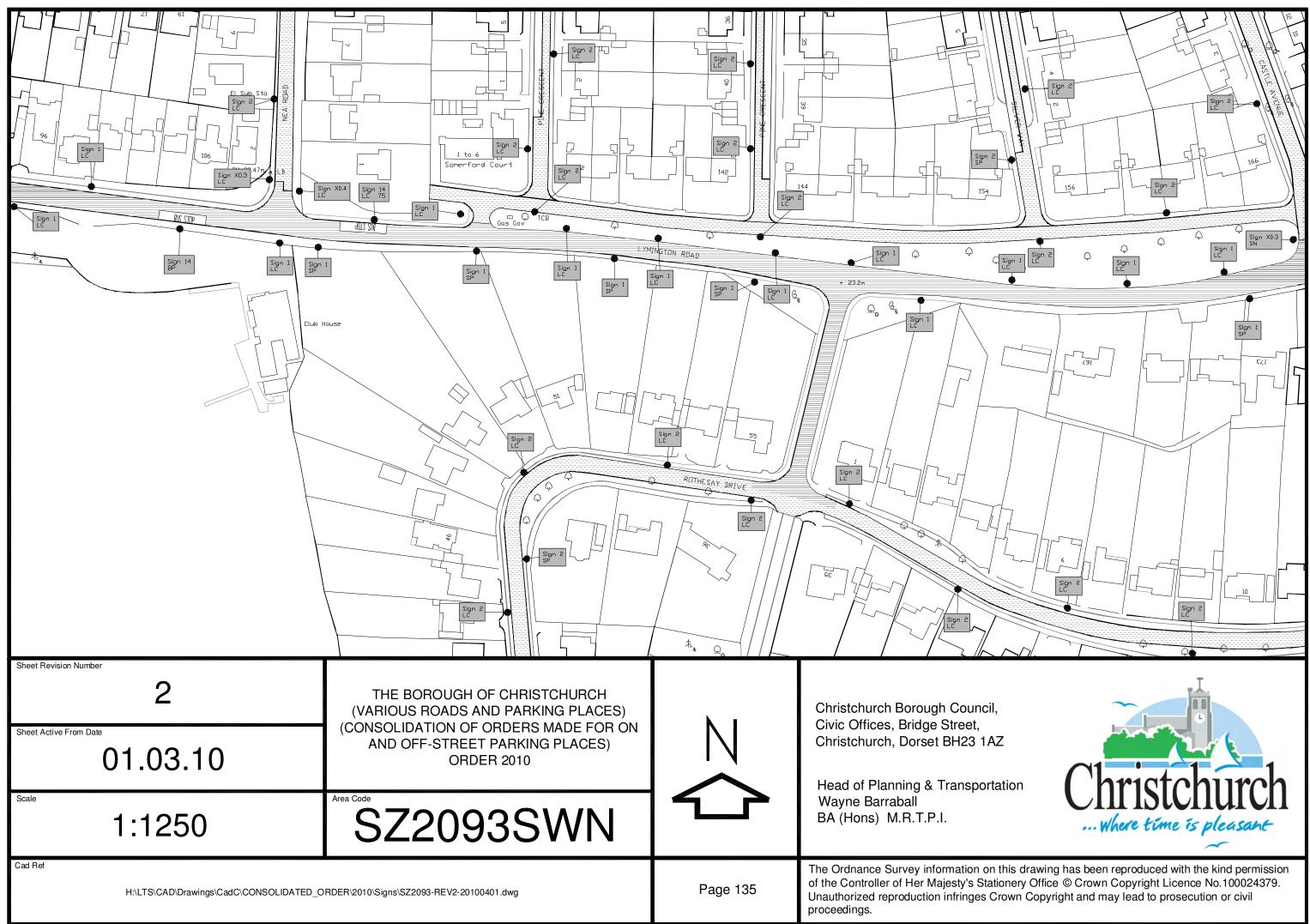


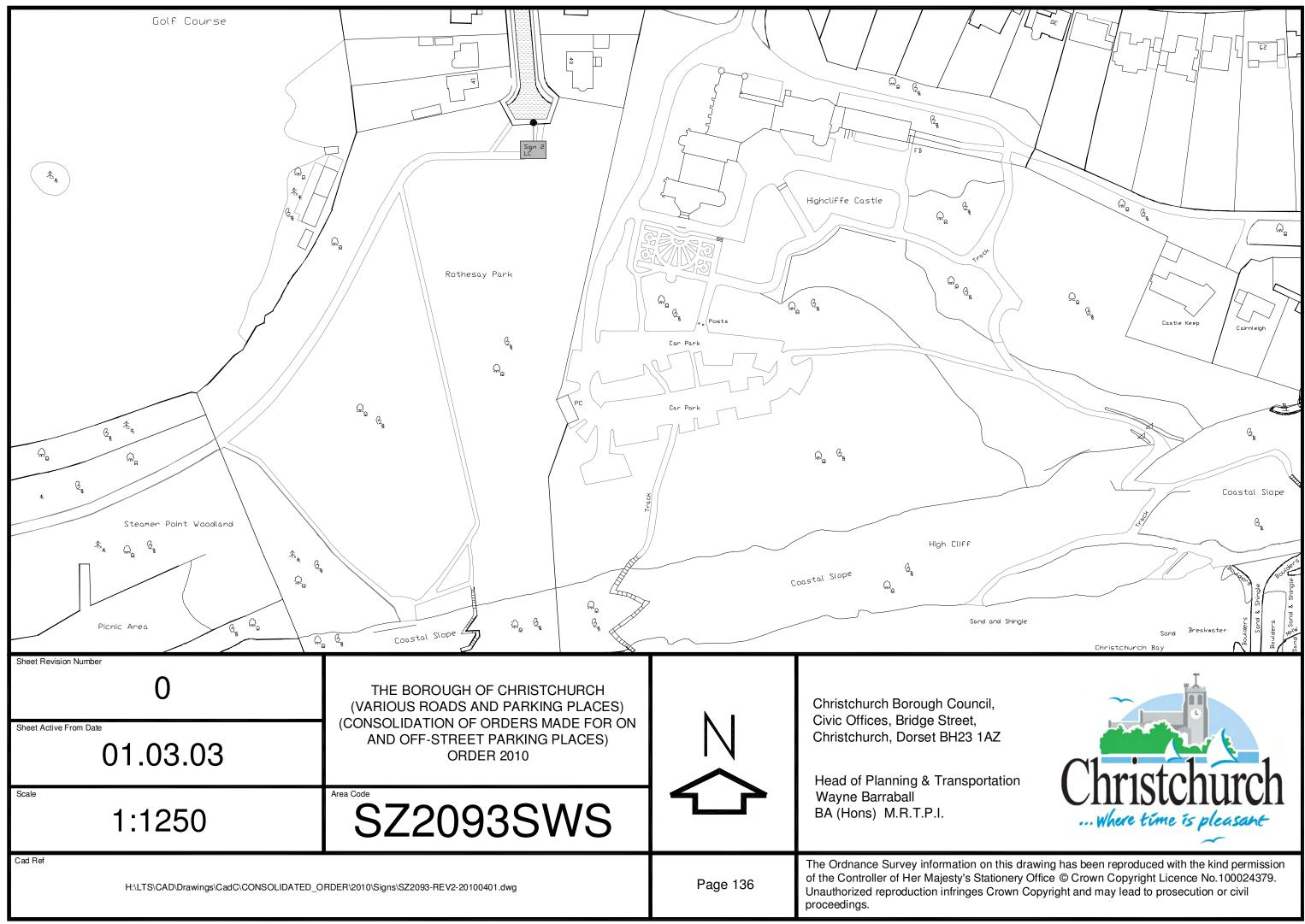


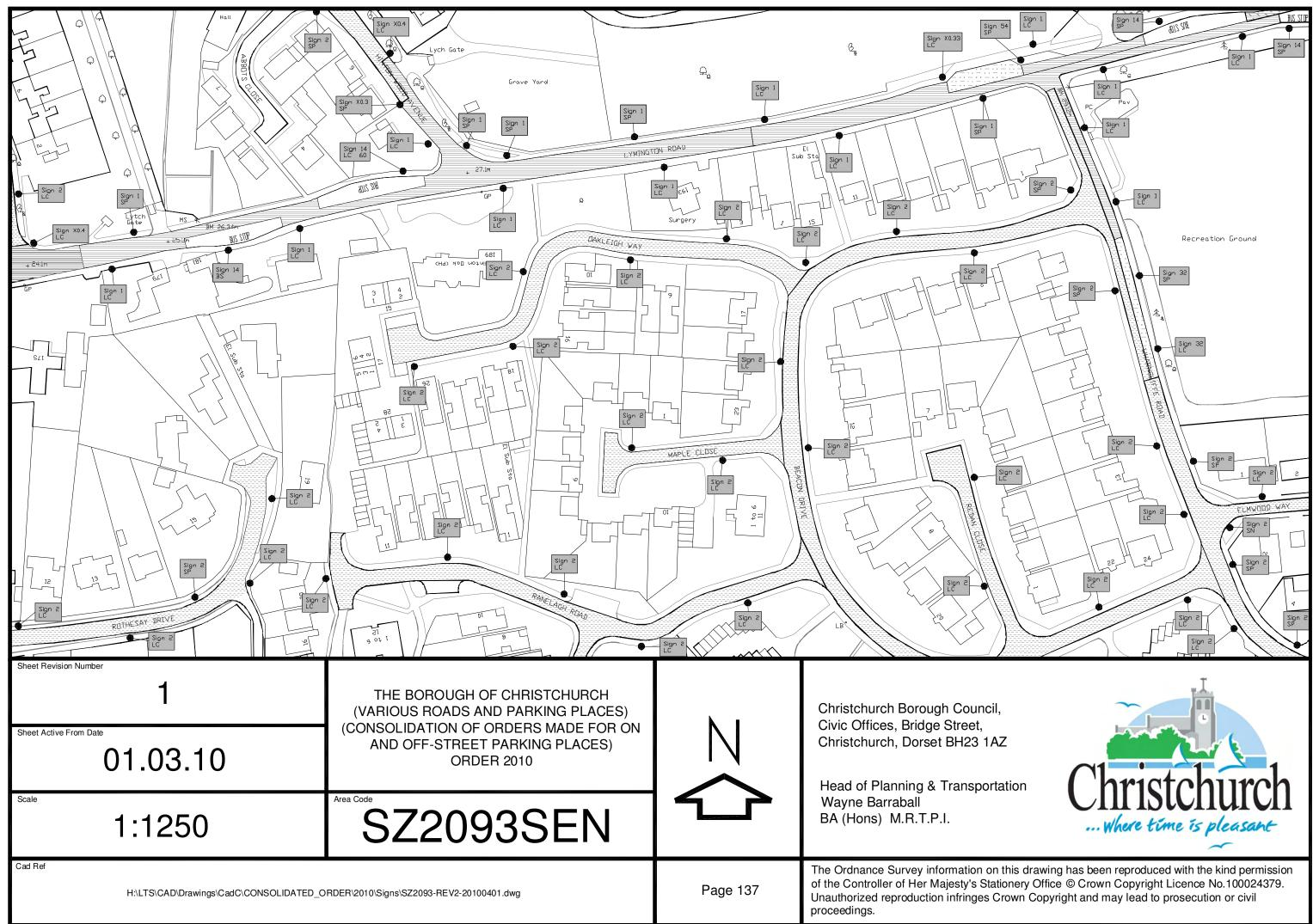


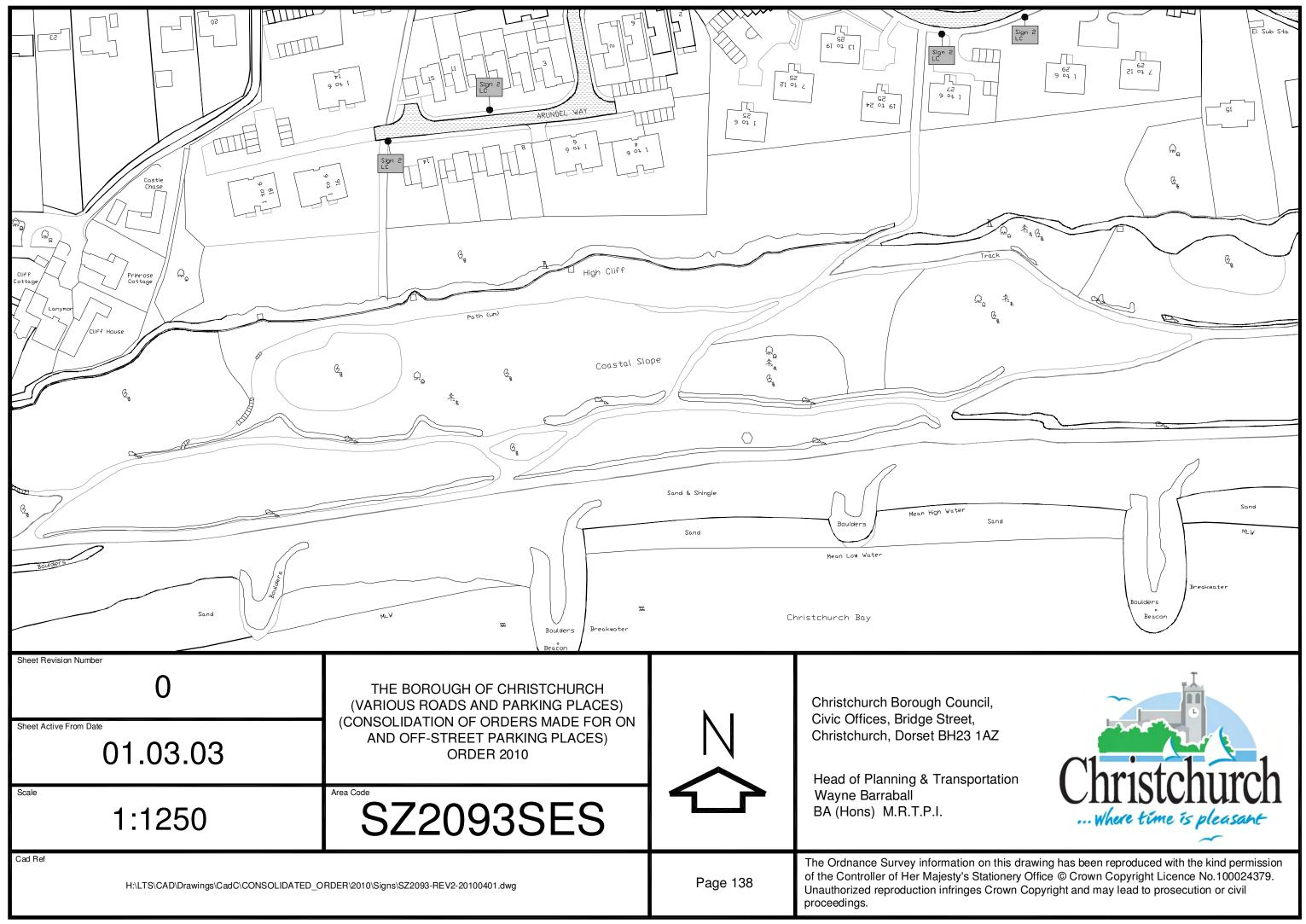


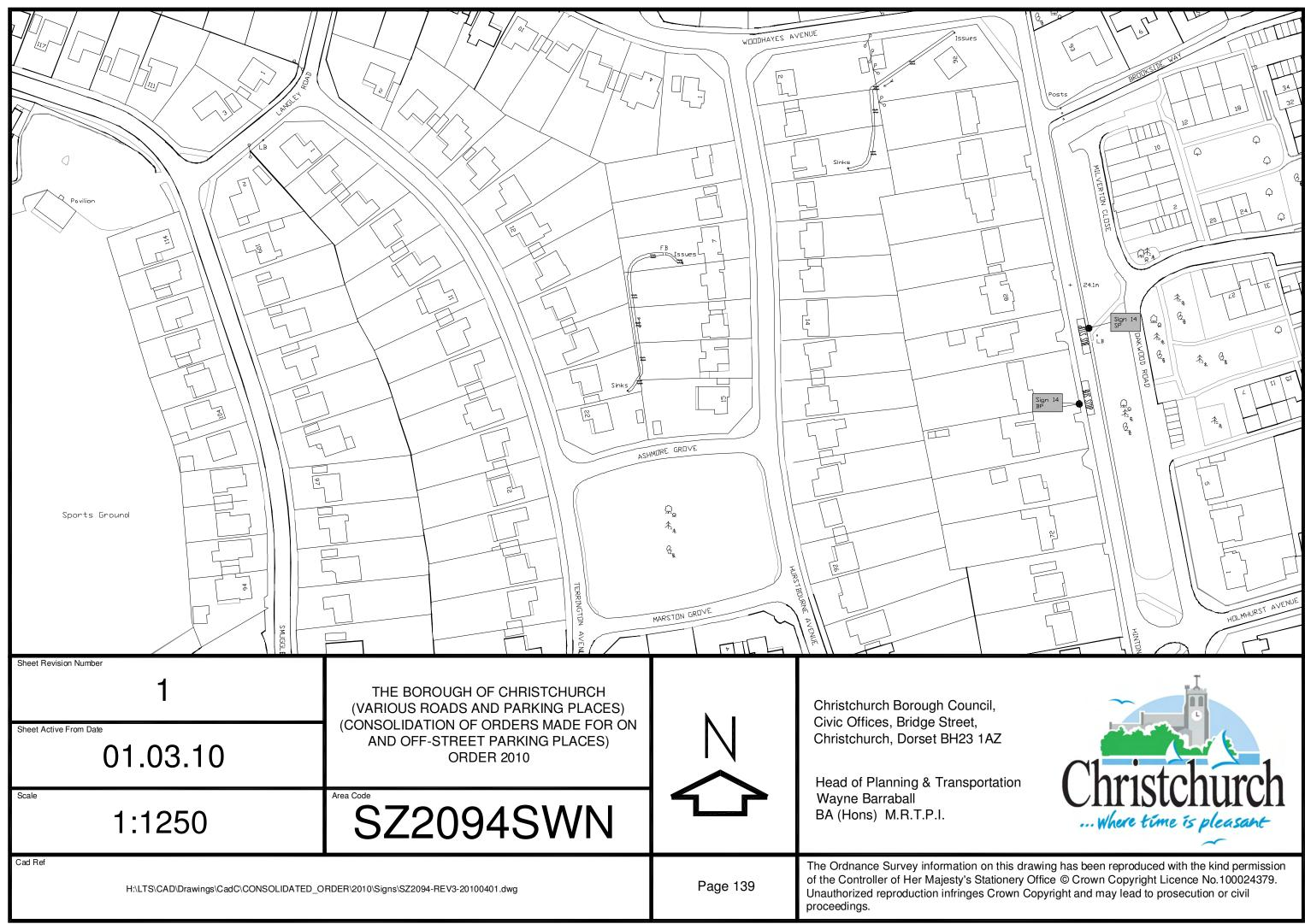


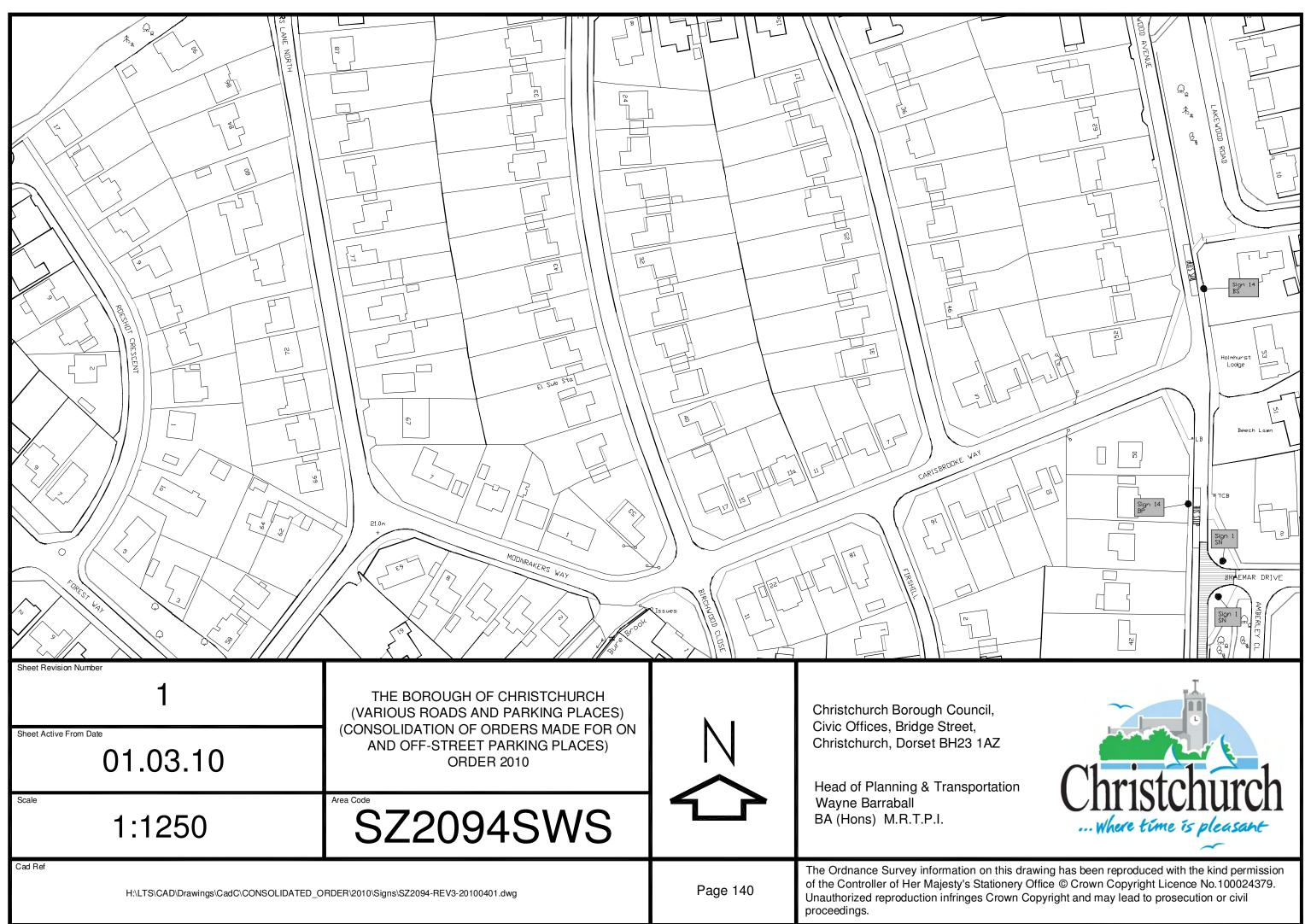


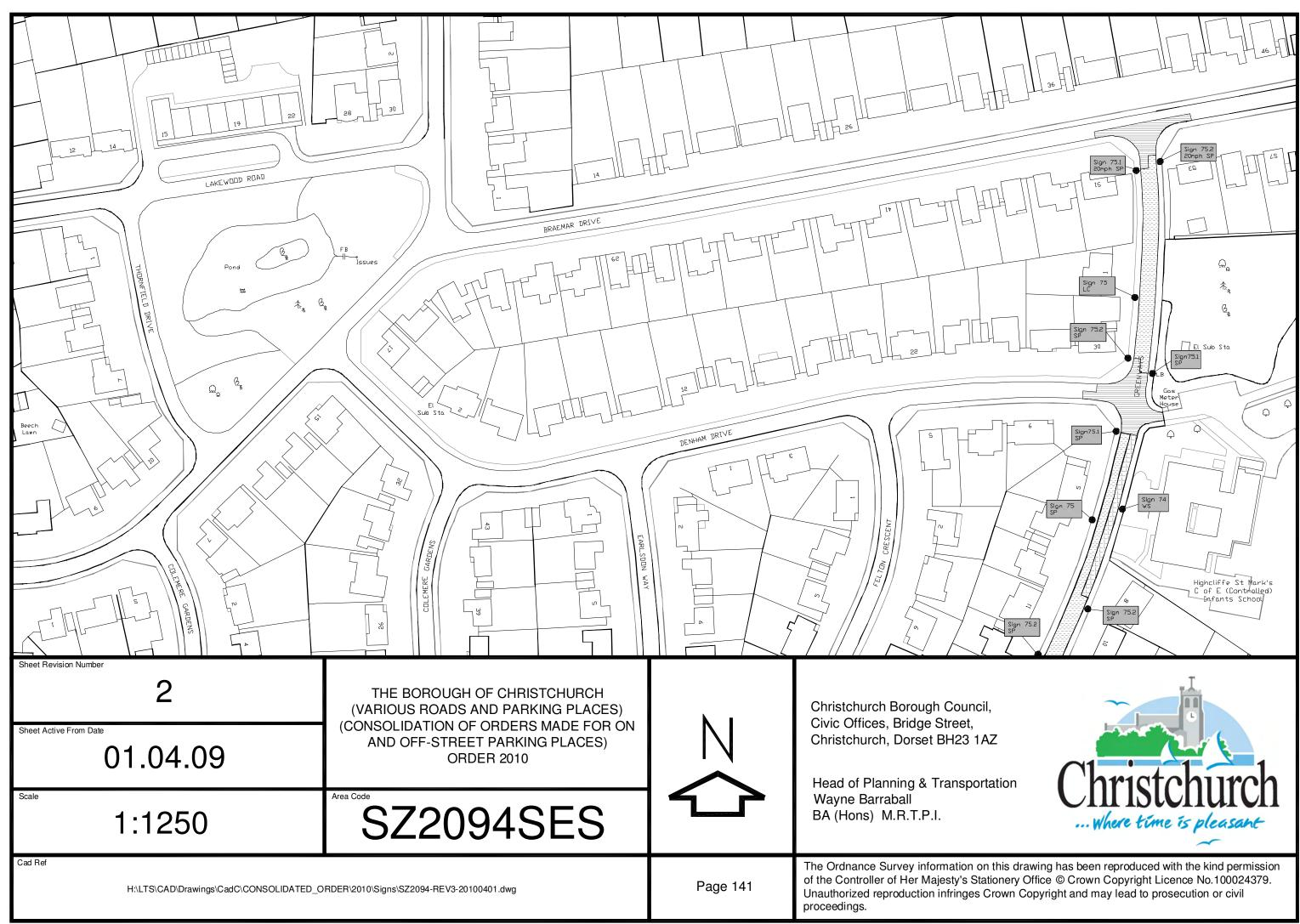


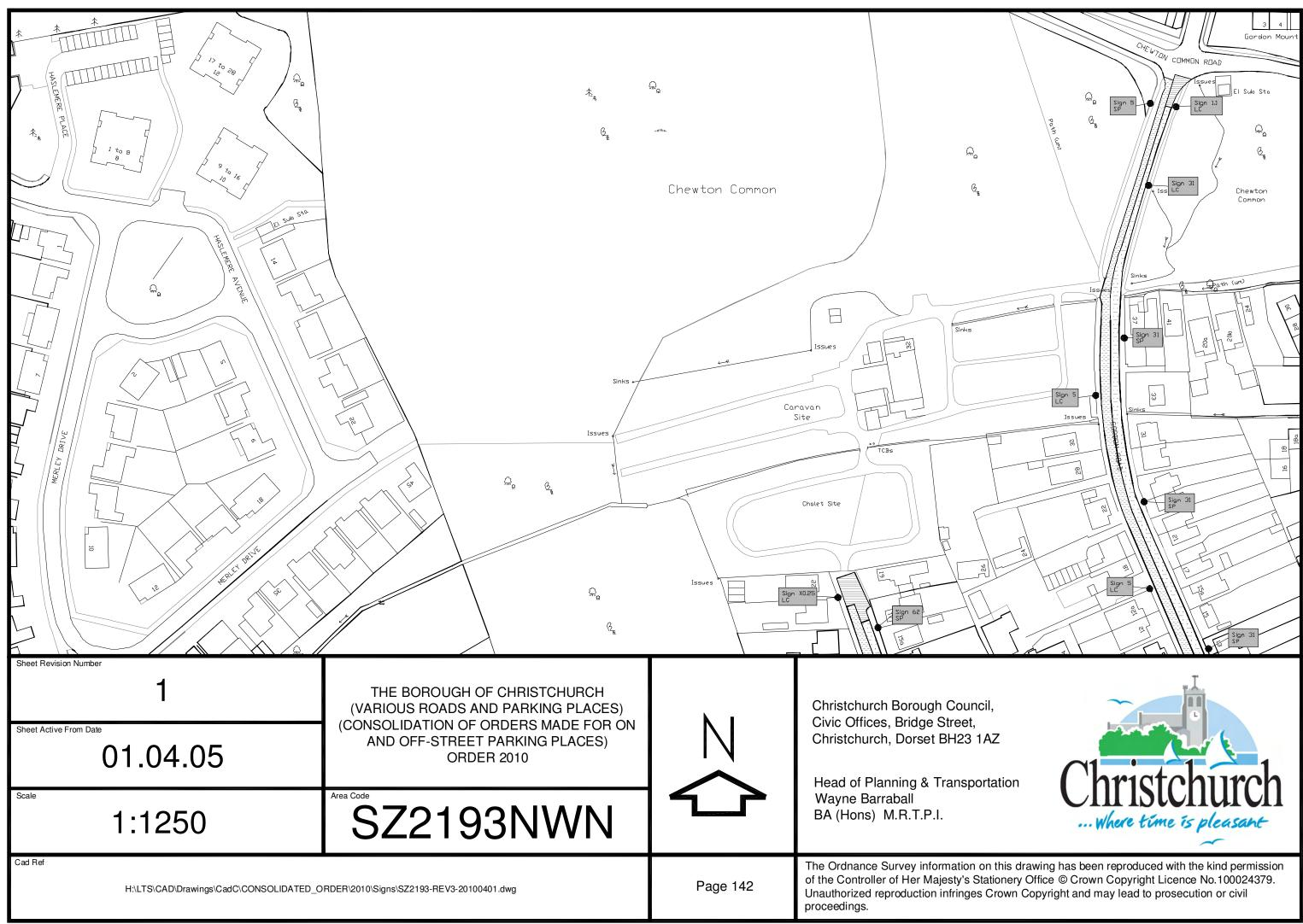


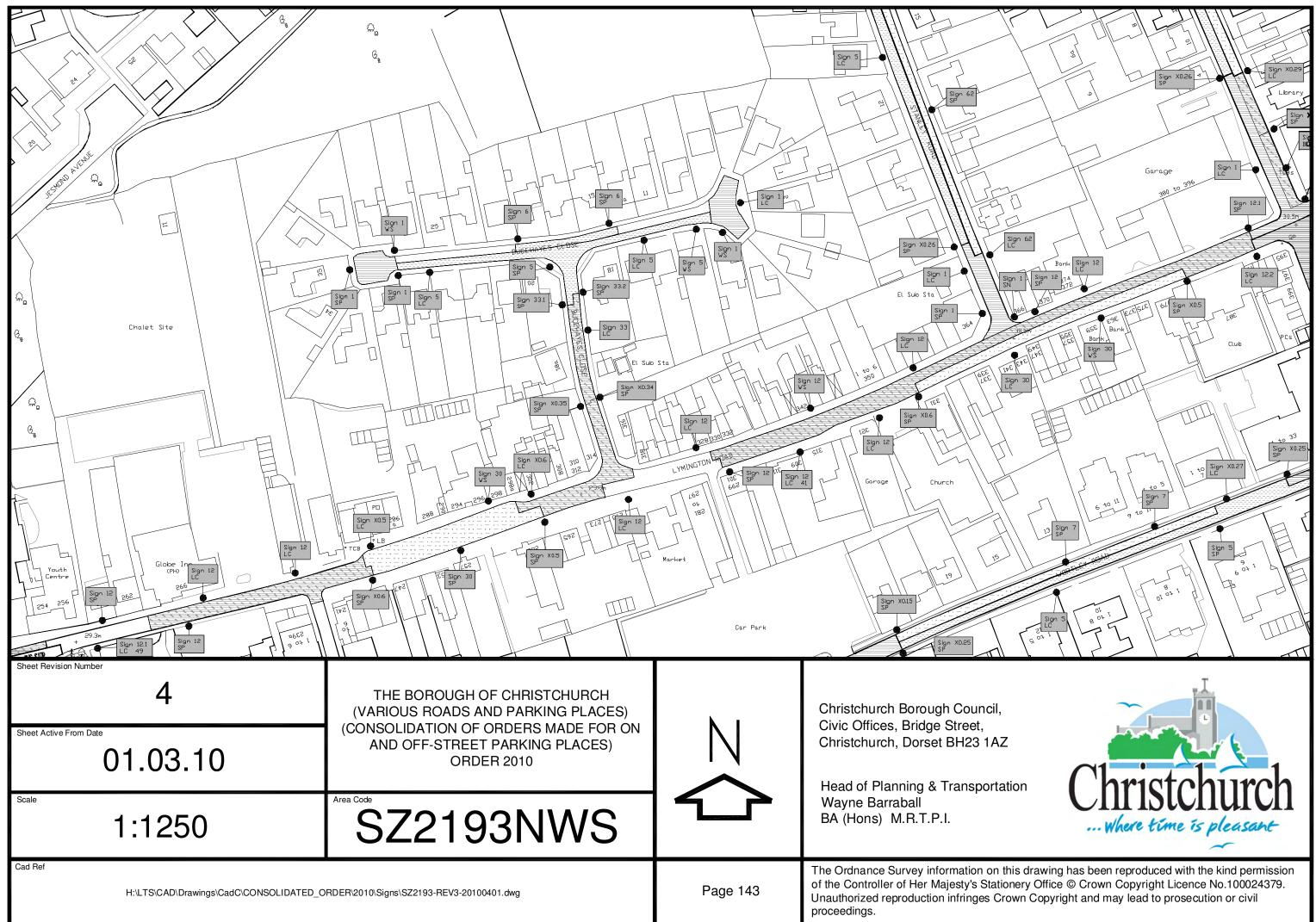


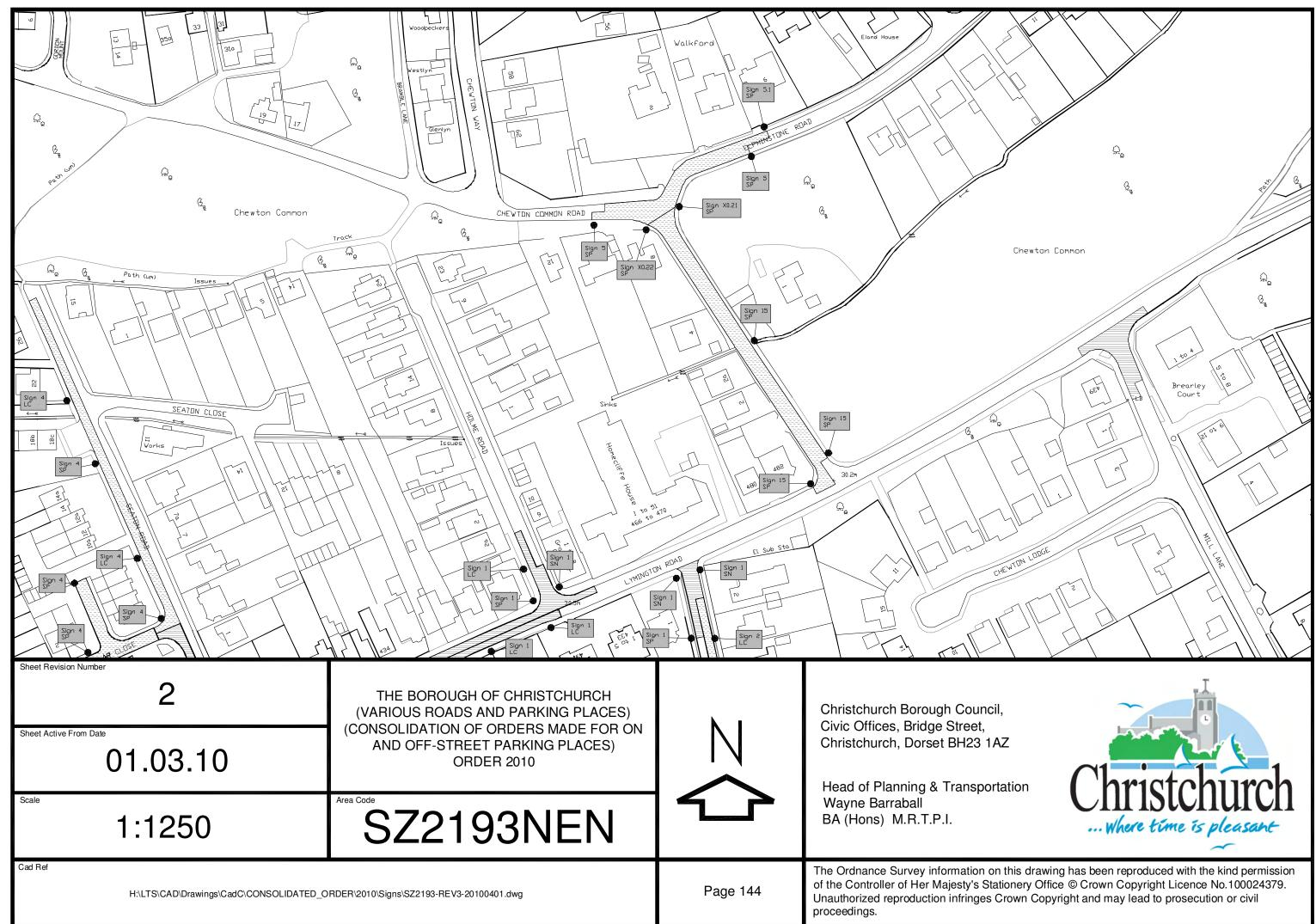


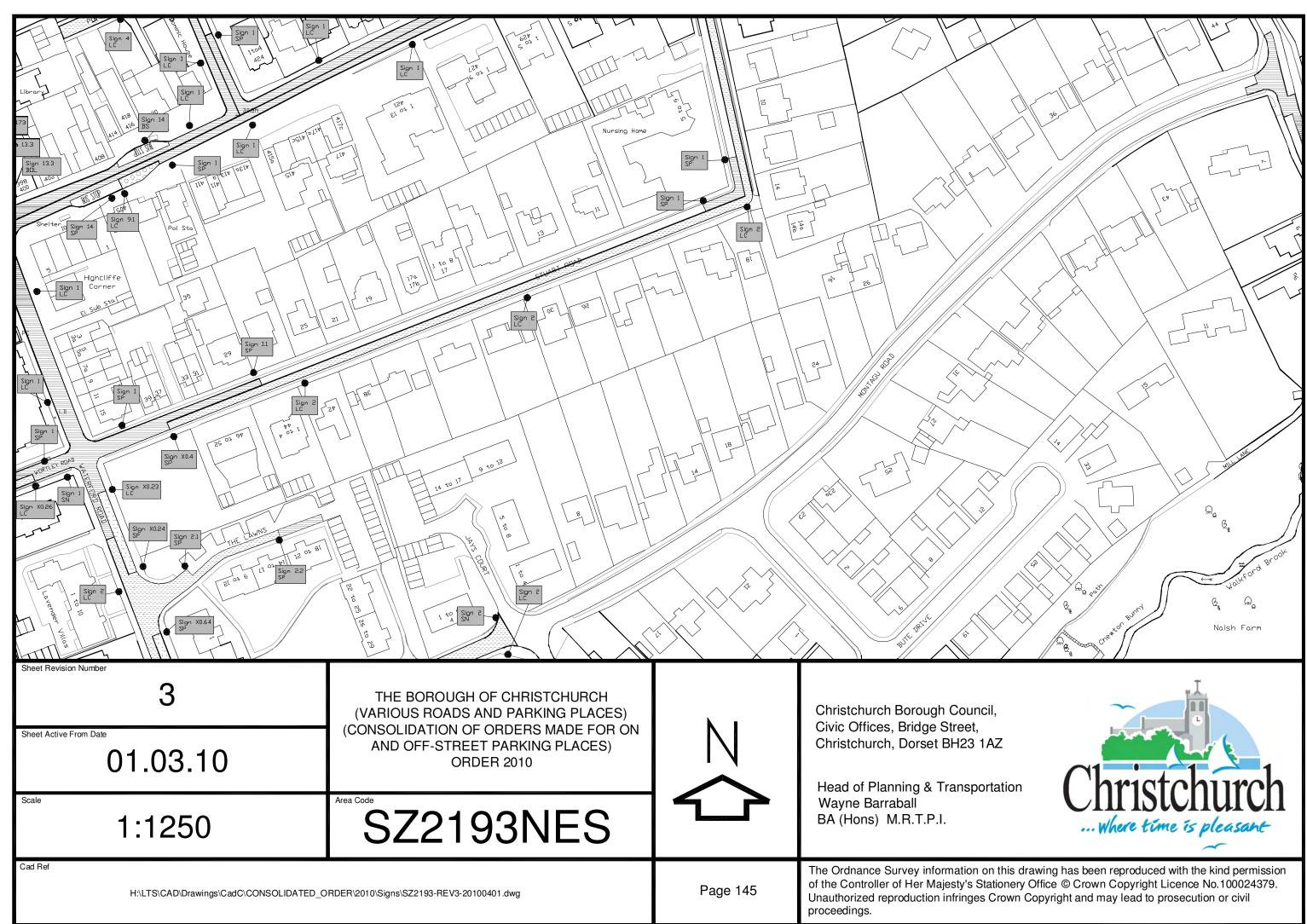


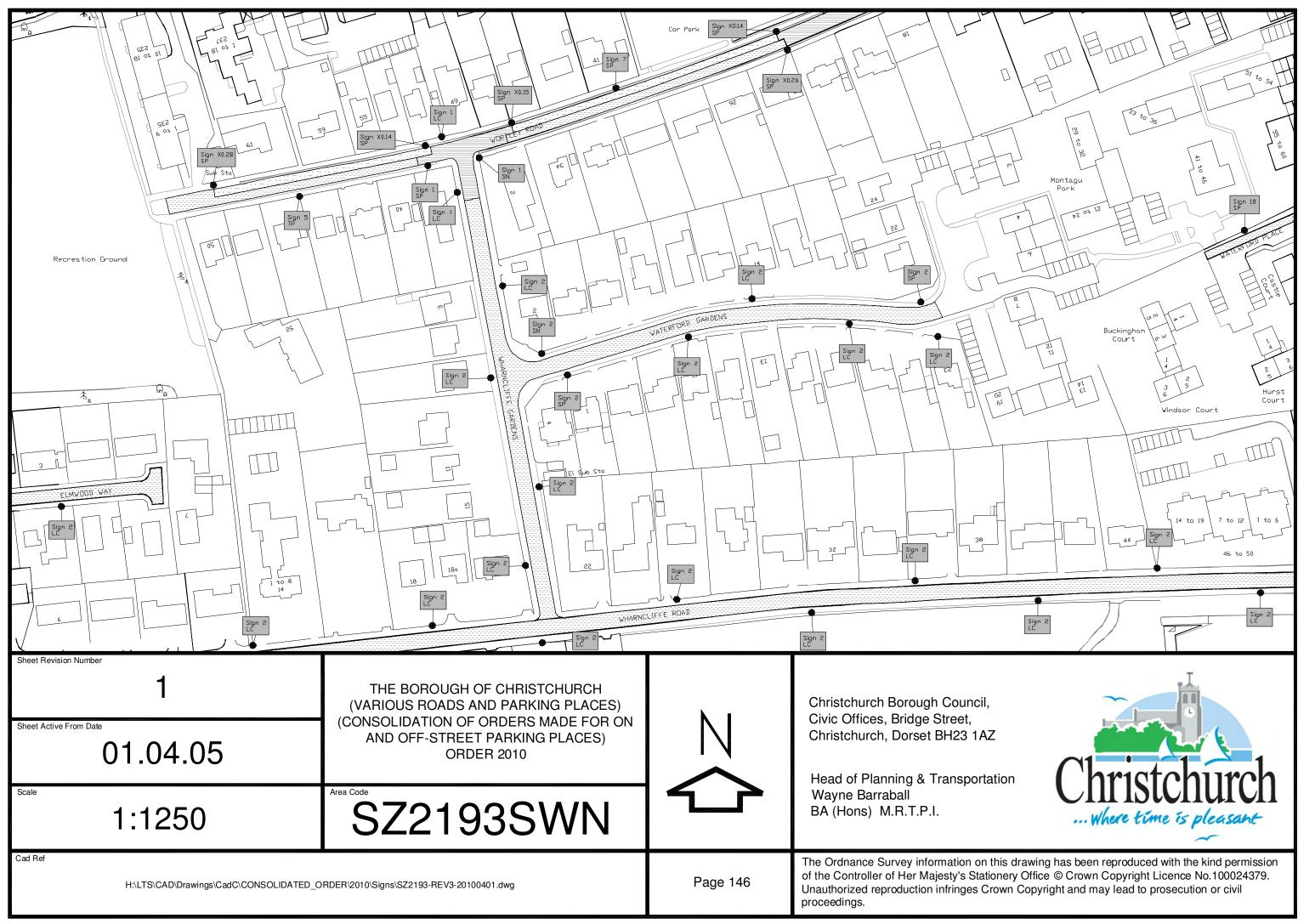


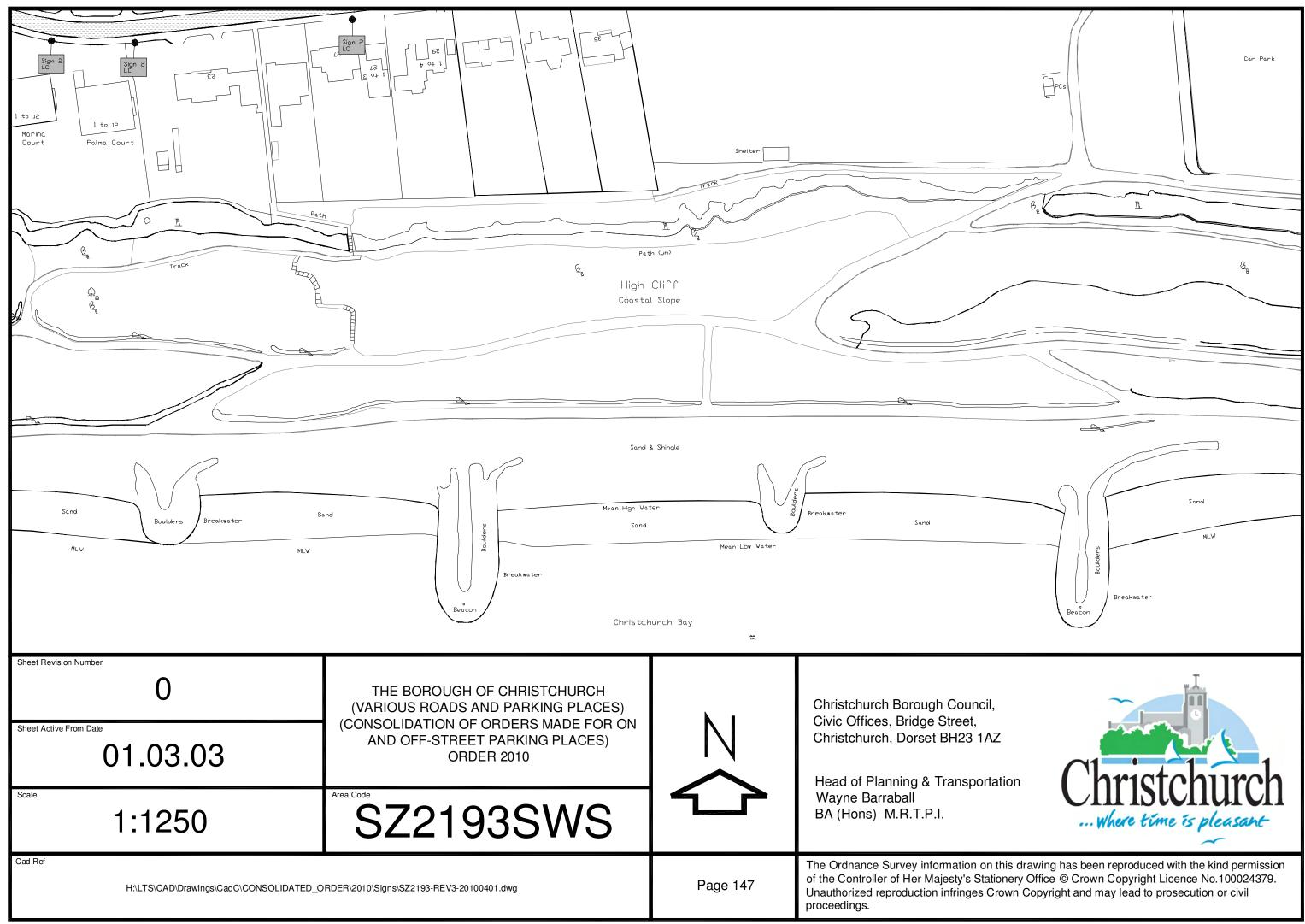


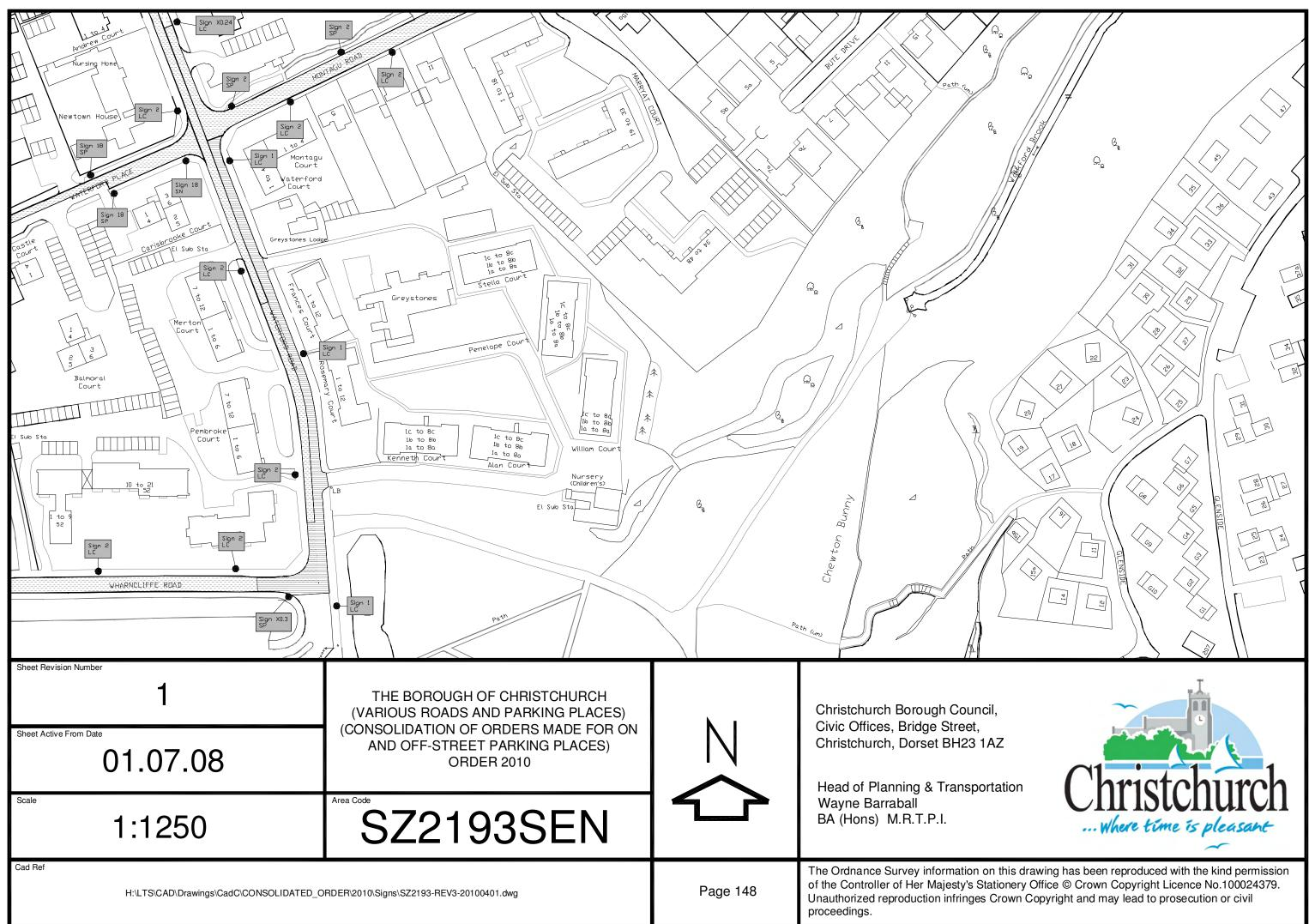


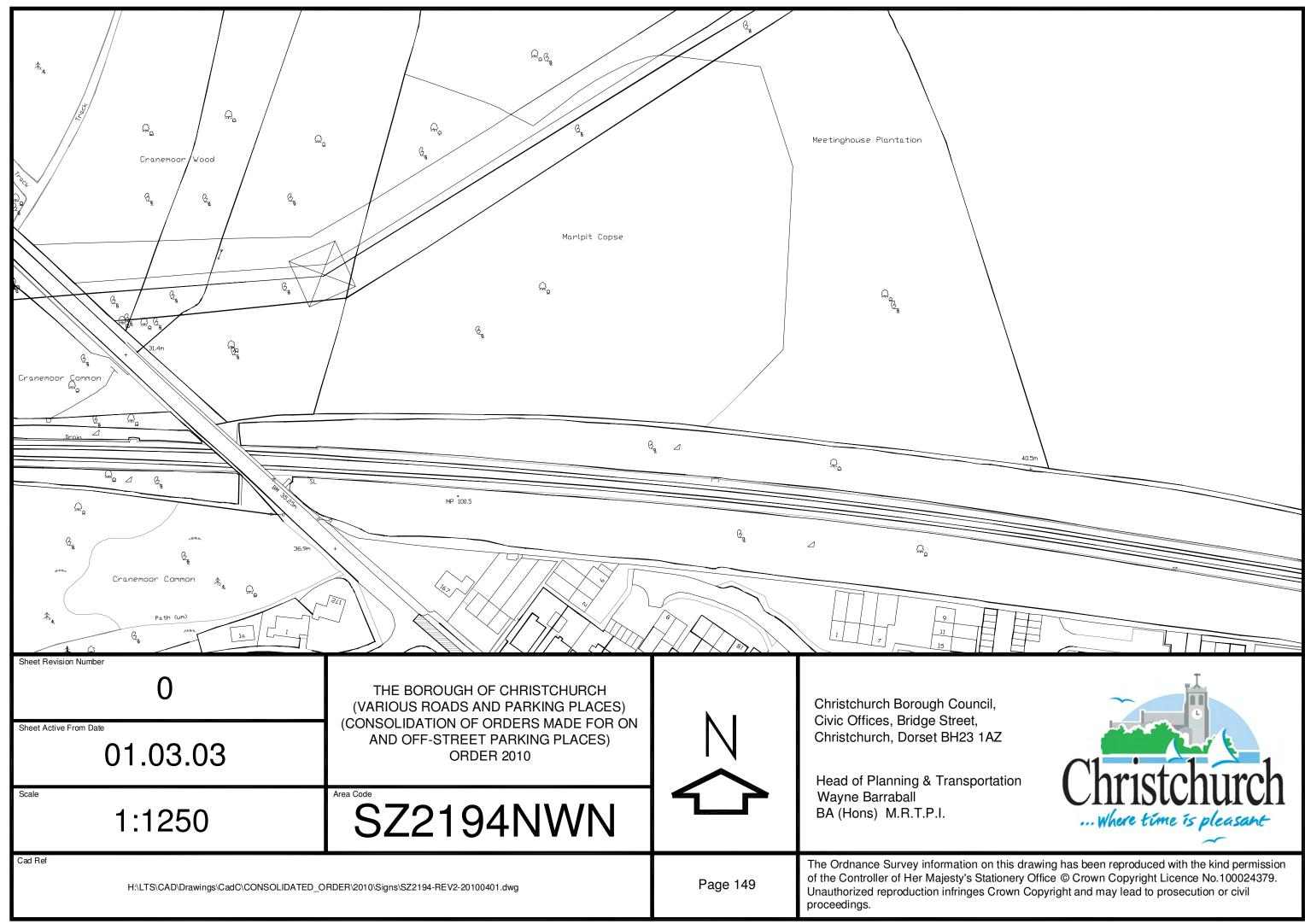


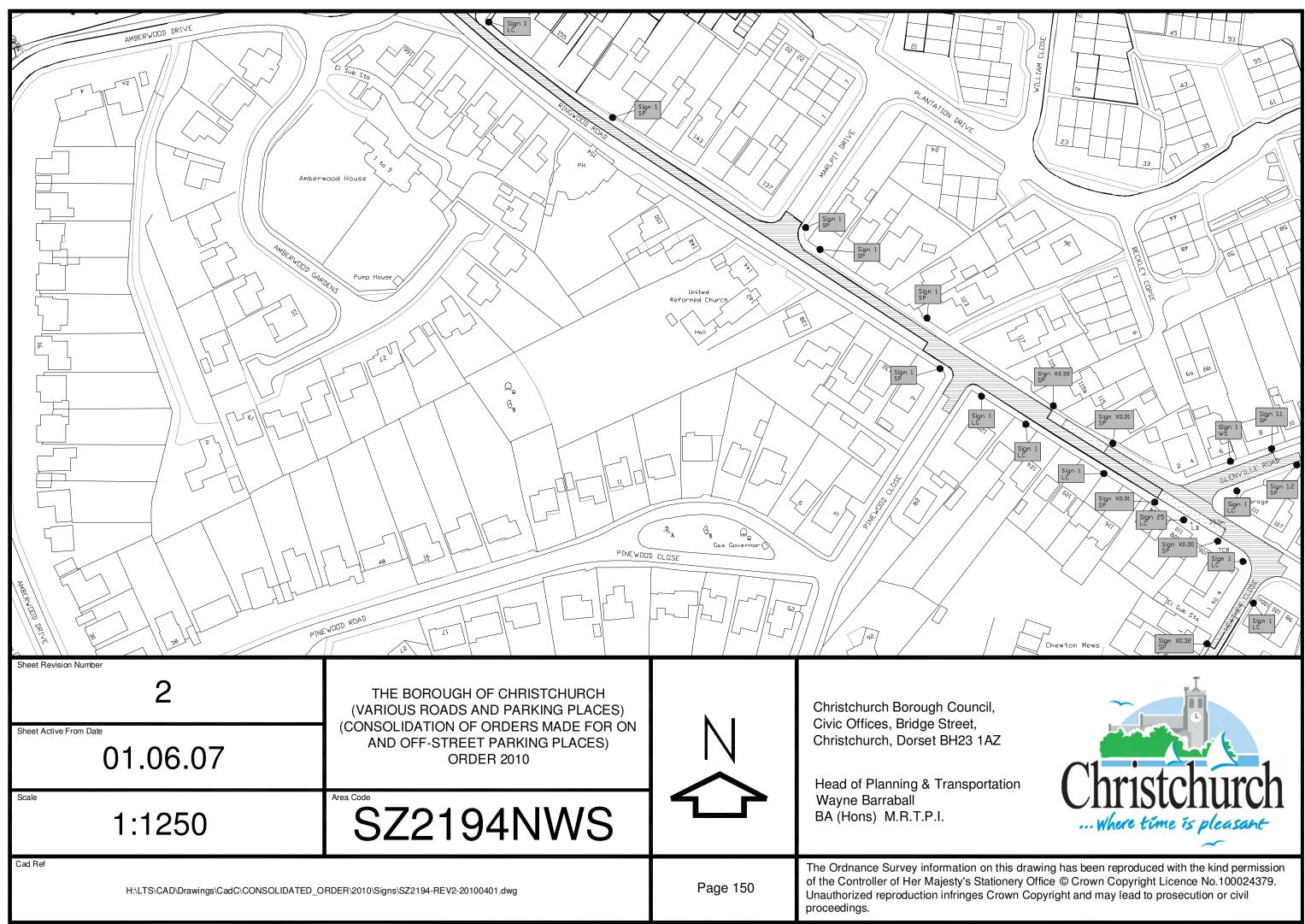


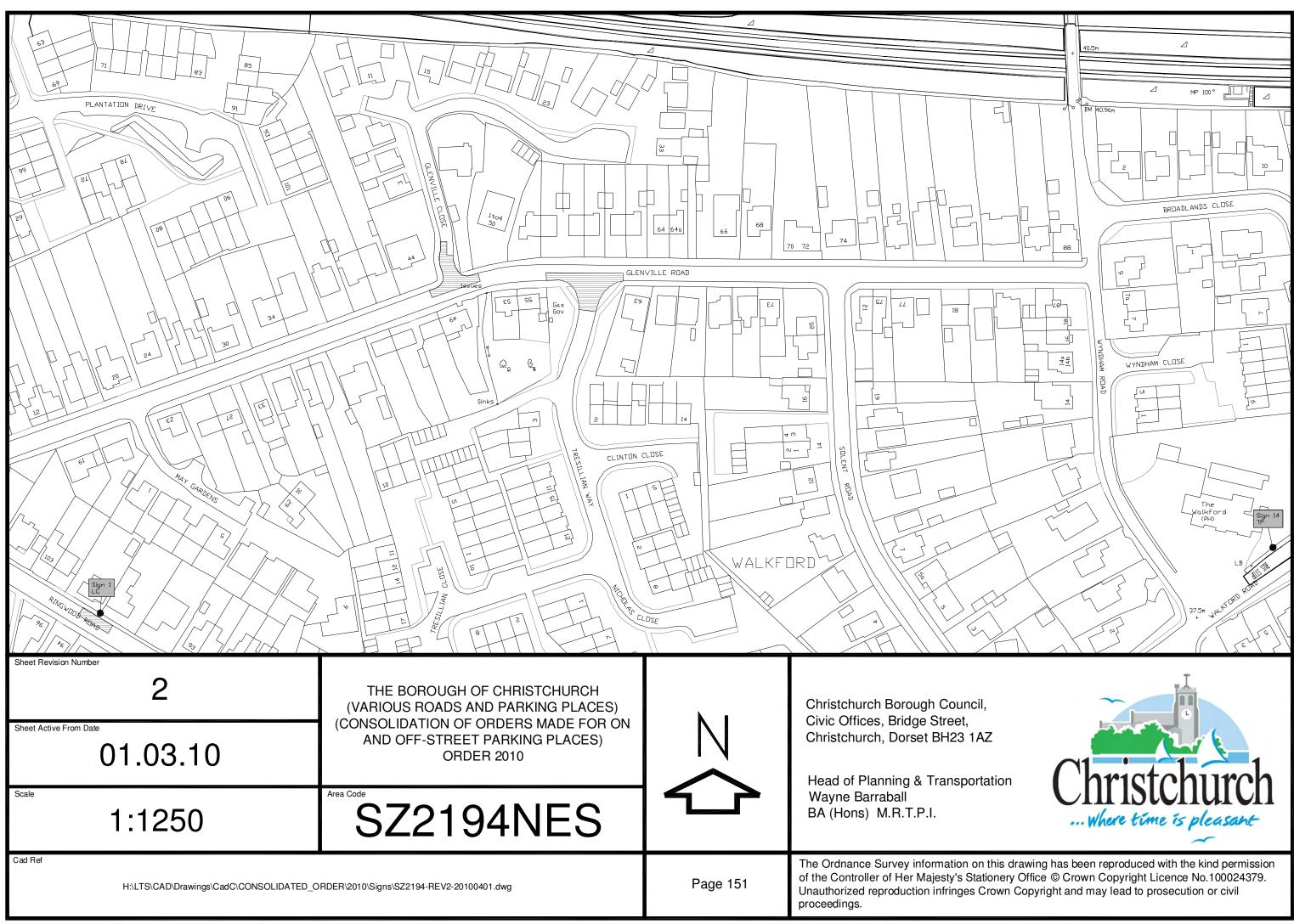


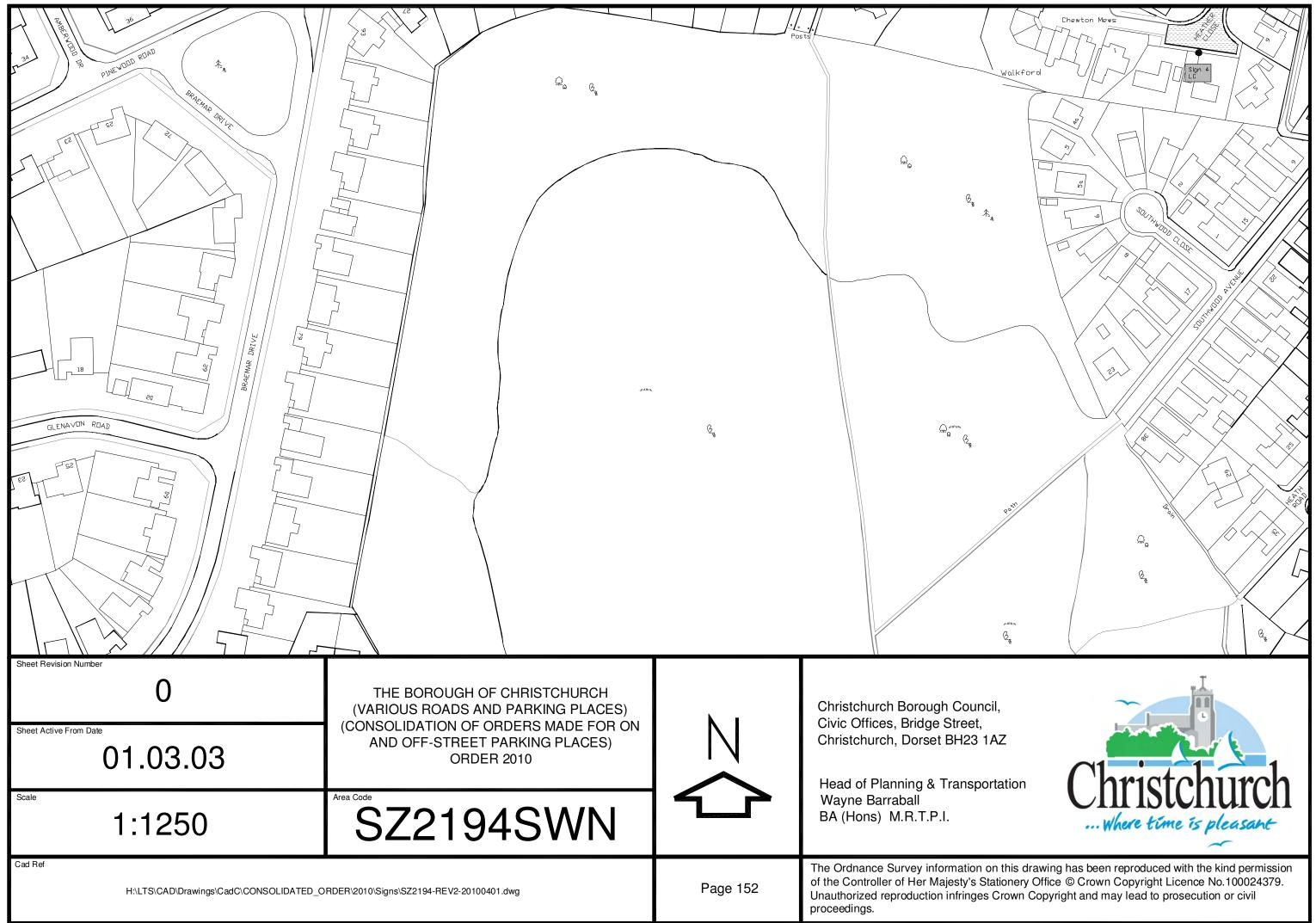


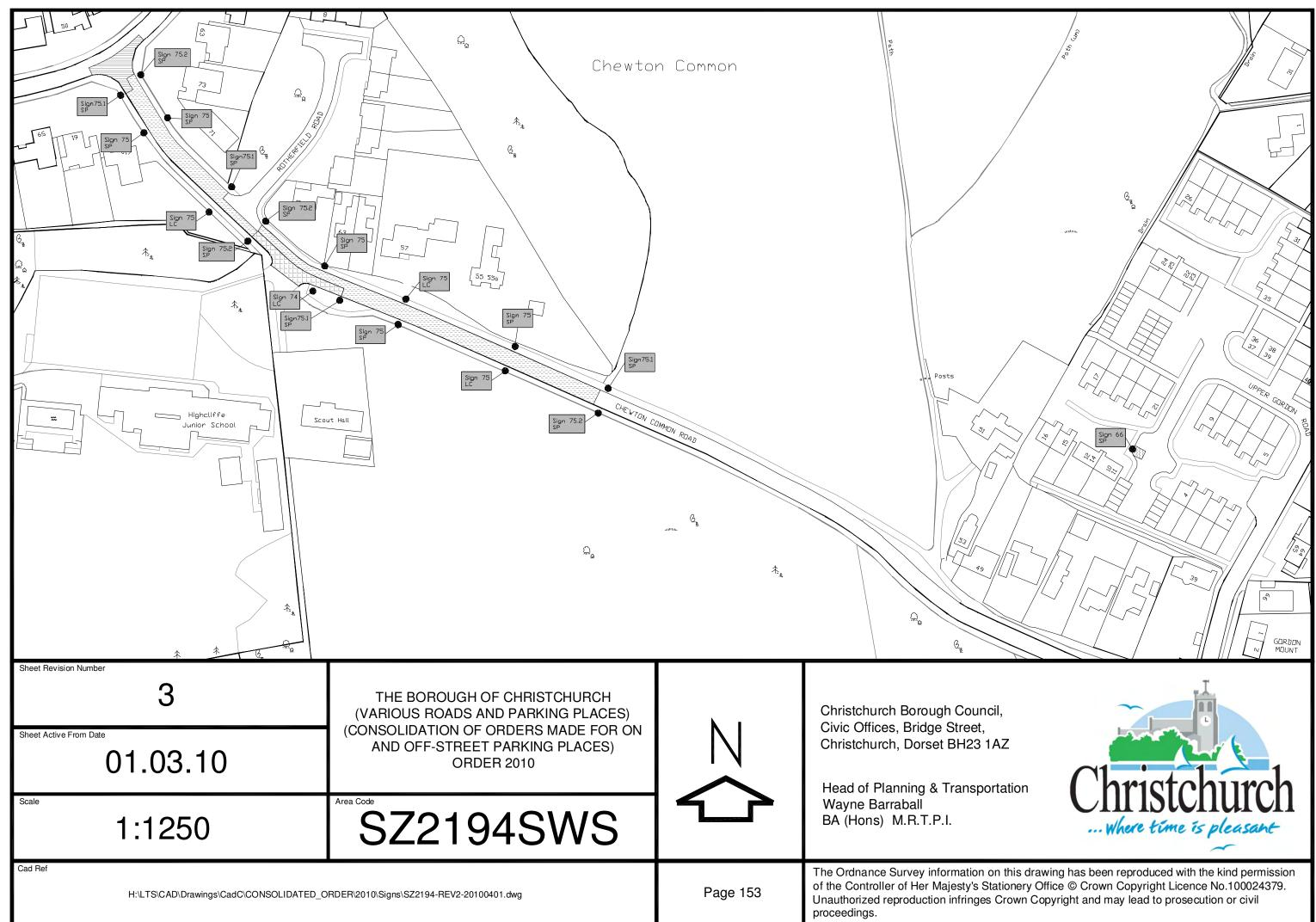


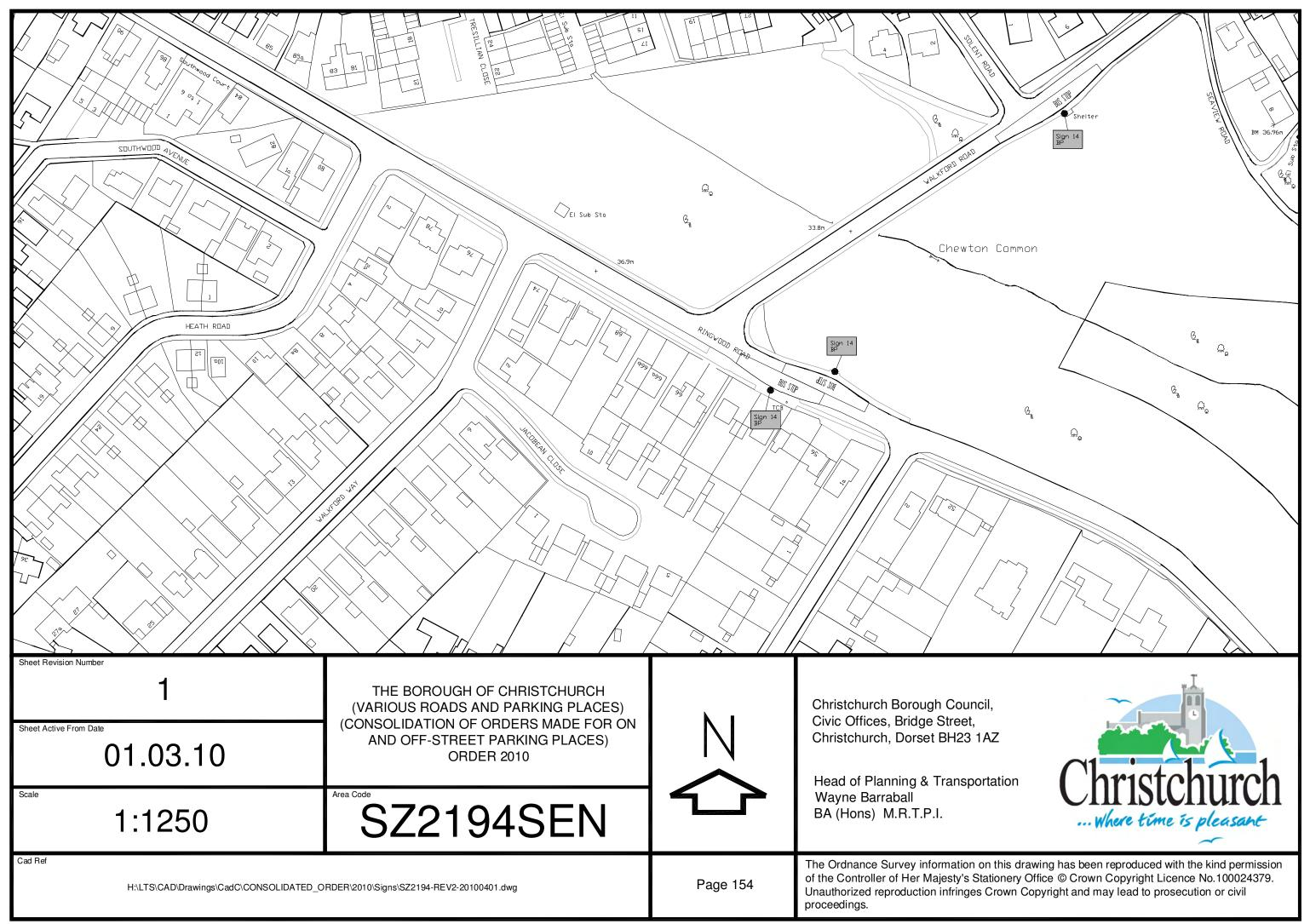


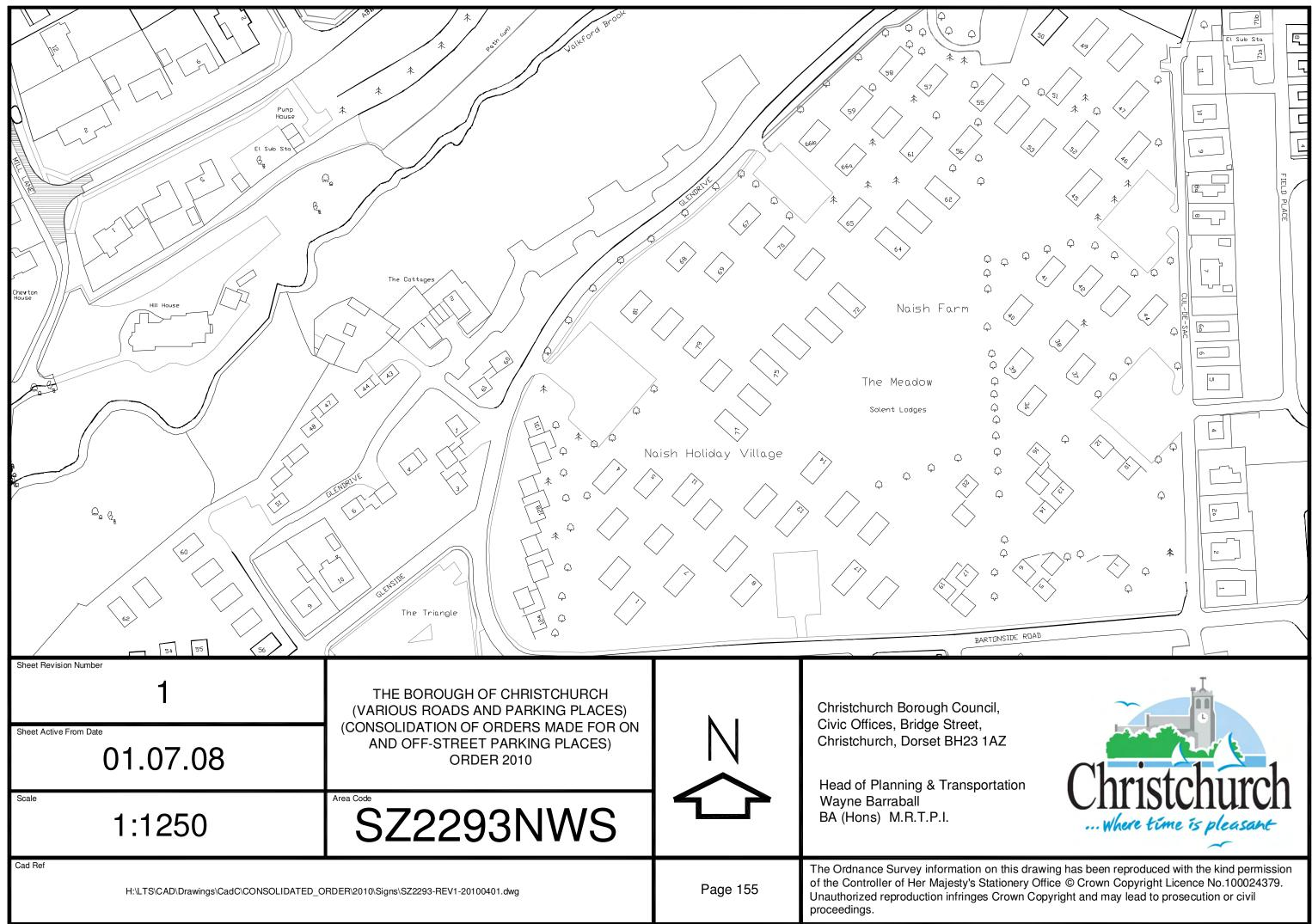




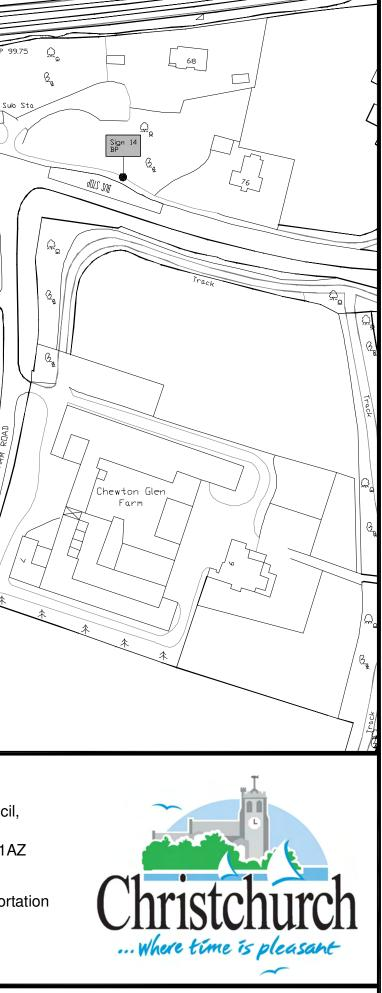








| | | BN 40.25m | |
|--|---|-----------|--|
| El Sub Sta | | 56 | 58 60 64 66 EL S |
| | t Gardens VALKEDR | | |
| | | | |
| Sheet Revision Number | THE BOROUGH OF CHRISTCHURCH (VARIOUS ROADS AND PARKING PLACES) (CONSOLIDATION OF ORDERS MADE FOR ON | N I | Christchurch Borough Counc Civic Offices, Bridge Street, |
| Sheet Active From Date 01.03.10 | AND OFF-STREET PARKING PLACES) ORDER 2010 | | Christchurch, Dorset BH23 1 |
| ^{Scale} 1:1250 | Area Code SZ2294NWS | <u></u> | Head of Planning & Transpo Wayne Barraball BA (Hons) M.R.T.P.I. |
| Cad Ref H:\LTS\CAD\Drawings\CadC\CONSOLIDATED_OR | DER\2010\Signs\SZ2294-REV0-20100401.dwg | Page 156 | The Ordnance Survey information of of the Controller of Her Majesty's St Unauthorized reproduction infringes proceedings. |



on this drawing has been reproduced with the kind permission Stationery Office © Crown Copyright Licence No.100024379. s Crown Copyright and may lead to prosecution or civil